STRATEGIC PLANNING AND INFRASTRUCTURE COMMITTEE MEETING

Date: Tuesday 13 April 2021

Time: 6.30 pm

Venue: Remote Meeting: The public proceedings of the meeting will be broadcast live and recorded for playback on the Maidstone Borough Council website.

Membership:

Councillors D Burton (Chairman), Clark, English, Garten, Mrs Grigg (Vice-Chairman), McKay, Munford, Parfitt-Reid and Spooner

The Chairman will assume that all Members will read the reports before attending the meeting. Officers are asked to assume the same when introducing reports.

	AGENDA	<u>Page No.</u>
1.	Apologies for Absence	
2.	Notification of Substitute Members	
3.	Urgent Items	
4.	Notification of Visiting Members	
5.	Disclosures by Members and Officers	
6.	Disclosures of Lobbying	
7.	To consider whether any items should be taken in private because of the possible disclosure of exempt information.	
8.	Minutes of the Meeting Held on 9 March 2021	1 - 8
9.	Presentation of Petitions (if any)	
10.	Question and Answer Session for Members of the Public	
11.	Questions from Members to the Chairman (if any)	
12.	Committee Work Programme	9
13.	Reports of Outside Bodies	
14.	Otham Neighbourhood Plan (Regulation 17A)	10 - 71

Issued on Thursday 1 April 2021

Continued Over/:

Alison Brown

Alison Broom, Chief Executive

15.	Local Plan Review budget	72 - 80
16.	Consultation on the Swale BC pre-submission draft plan	81 - 89
17.	Conservation Area Appraisal and Management Plans work programme update	90 - 95
18.	Kent Downs AONB Management Plan Adoption	96 - 243
19.	Local Plan Review Update	244 - 246

INFORMATION FOR THE PUBLIC

In order to ask a question at this remote meeting, please call **01622 602899** or email <u>committee@maidstone.gov.uk</u> by 5 p.m. one clear working day before the meeting (i.e. by 5 p.m. on Friday 9 April 2021). You will need to provide the full text in writing.

If your question is accepted, you will be provided with instructions as to how you can access the meeting.

In order to make a statement in relation to an item on the agenda, please call **01622 602899** or email <u>committee@maidstone.gov.uk</u> by 5 p.m. one clear working day before the meeting (i.e. by 5 p.m. on Friday 9 April 2021). You will need to tell us which agenda item you wish to speak on.

If you require this information in an alternative format please contact us, call **01622 602899** or email <u>committee@maidstone.gov.uk</u>.

To find out more about the work of the Committee, please visit <u>www.maidstone.gov.uk</u>.

Should you wish to refer any decisions contained in these minutes Committee, please submit a Decision Referral Form, signed by three Councillors, to the Head of Policy, Communications and Governance by: 23 March 2021

MAIDSTONE BOROUGH COUNCIL

Strategic Planning and Infrastructure Committee

MINUTES OF THE MEETING HELD ON TUESDAY 9 MARCH 2021

Councillors D Burton (Chairman), Clark, English, Present: Garten, Mrs Grigg, McKay, Munford, Parfitt-Reid and Spooner

Also Present: Councillors Brindle, Harper and Naghi

324. APOLOGIES FOR ABSENCE

There were no apologies for absence.

325. NOTIFICATION OF SUBSTITUTE MEMBERS

There were no Substitute Members.

326. URGENT ITEMS

There was an urgent update through Item 20 – Exempt Appendix 1: Draft Statement of Common Ground between Maidstone Borough Council and Tunbridge Wells Borough Council. The appendix was not available at the time of agenda publication and was necessary to enable a decision on Item 18 - Statement of Common Ground between Maidstone Borough Council and Tunbridge Wells Borough Council.

327. NOTIFICATION OF VISITING MEMBERS

Councillors Harper and Naghi were present as Visiting Members for Item 15 – Reference from Council – Motion – Maidstone Cycle Campaign Forum.

Councillor Brindle was present as a Visiting Member for Item 16 -Response to the Government's Consultation on Draft Revisions to the NPPF and a new draft National Model Design Code.

328. DISCLOSURES BY MEMBERS AND OFFICERS

Councillor English stated that he was a Member of the Maidstone Cycle Campaign Forum, but that he was not a Member of the Group's Committee.

329. DISCLOSURES OF LOBBYING

Councillors D Burton, Clark, Mrs Grigg, Munford and Parfitt-Reid had been lobbied on the following items:

1

- Item 14 Practice & Procedure Protocol: Duty to Cooperate
- Item 16 Response to the Government's Consultation of Draft Revisions to the NPPF and a new draft National Model Design Code
- Item 17 Local Plan Review Regulation 18 Preferred Approaches Public Consultation Response
- Item 18 Statement of Common Ground between Maidstone Borough Council and Tunbridge Wells Borough Council
- Item 20 Exempt Appendix 1: Draft Statement of Common Ground between Maidstone Borough Council and Tunbridge Wells Borough Council

Councillors English, McKay and Spooner had been lobbied on Item 14 - Practice & Procedure Protocol: Duty to Cooperate.

Councillor English had also been lobbied on Item 15 – Reference from Council – Motion – Maidstone Cycle Campaign Forum.

Councillors McKay and Spooner had been lobbied on Item 17 – Local Plan Review Regulation 18 Preferred Approaches Public Consultation Response

Councillor McKay had also been lobbied on Item 16 - Response to the Government's Consultation of Draft Revisions to the NPPF and a new draft National Model Design Code and Item 18 - Statement of Common Ground between Maidstone Borough Council and Tunbridge Wells Borough Council.

330. EXEMPT ITEMS

RESOLVED: That all items be taken in public as proposed unless any Member of the committee indicated a wish to refer to Item 20 – Exempt Appendix 1: Draft Statement of Common Ground between Maidstone Borough Council and Tunbridge Wells Borough Council.

331. MINUTES OF THE MEETING HELD ON 9 FEBRUARY 2021

RESOLVED: That the Minutes of the meeting held on 9 February 2021 be approved as a correct record and signed at a later date.

332. PRESENTATION OF PETITIONS

There were no petitions.

333. QUESTION AND ANSWER SESSION FOR MEMBERS OF THE PUBLIC

There was one question from a Member of the Public.

Question from Mr Peter Holmes to the Chairman of the Strategic Planning and Infrastructure Committee

The question was read out by the Democratic Services Officer on behalf of Mr Holmes.

'I am deeply concerned about the lack of delivery of vital infrastructure associated with increasing housing numbers. This is particularly the case where I live in the North West of the Borough but also across the whole Borough. Can you tell me how much money has been collected under CIL?'.

The Chairman responded to the question.

Mr Holmes had pre-submitted a supplementary question, which was read out on his behalf by the Democratic Services Officer:

'Given the concerns I have expressed, will the CIL rates for Maidstone be reviewed and increased?'.

The Chairman responded to the supplementary question.

The full responses were recorded on the webcast and made available to view on the Maidstone Borough Council website.

To access the webcast recording, please use the link below:

https://www.youtube.com/watch?v=GnzhrqAzsxU

334. QUESTIONS FROM MEMBERS TO THE CHAIRMAN

There were two questions from Members to the Chairman.

Question from Councillor Tom Sams to the Chairman of the Strategic Planning and Infrastructure Committee

'The regulation 18 consultation responses shows 2/3 of residents are not in support of Garden Communities. Given this, and the number of garden communities, garden settlements and garden towns that are falling by the wayside for councils and their local plans up and down the country, are you still confident that the strategy this council is pursuing, in relation to Lidsing and Heathlands is a good strategy?'

The Chairman responded to the question.

Councillor T Sams asked the following supplementary question:

'In light of the response from Medway, which in the report has stated they objected to that proposal on transport, environmental and social infrastructure grounds, stating in their response that the site is unsuitable for many reasons and Highways England comments on the Heathlands new settlements, includes text alluding to the possibility of a new junction to the M20. Do you think the abbreviated report may possibly be hiding what appears to be, to many, a very troubled and tretcherous path ahead?'.

The Chairman responded to the supplementary question.

Question from Councillor Janetta Sams to the Chairman of the Strategic Planning and Infrastructure Committee

'The report is for noting this evening. Item 17, the preferred approaches public consultation regulation 18 is very brief. Given the huge number of responses, which have just been published and the growing disquiet from residents, do you have any concerns in relation to the Garden communities at Lidsing and Heathlands?'

The Chairman responded to the question.

Councillor J Sams asked the following supplementary question:

'Do you think that even at this stage, Councillors should be questioning the document and its evidence base, given that we now have the responses in full and that the areas of concern should be open to discussion and scrutiny?'.

The Chairman responded to the supplementary question.

The full responded were recorded on the webcast and made available to view on the Maidstone Borough Council website.

To access the webcast recording, please use the link below: https://www.youtube.com/watch?v=GnzhrqAzsxU

335. COMMITTEE WORK PROGRAMME

The Otham Neighbourhood Plan (Regulation 17A) would be presented to the Committee at its April 2021 meeting.

RESOLVED: That the Committee Work Programme be noted.

336. <u>REPORTS OF OUTSIDE BODIES</u>

There were no reports of Outside Bodies.

337. PRACTICE & PROCEDURE PROTOCOL: DUTY TO COOPERATE

The Senior Planner introduced the report and outlined the changes made to the to the Duty to Cooperate (DtC) processes, as requested by the Committee during its 12 January 2021 meeting following its consideration of the DtC Protocol.

The Senior Planner explained that officer to officer meetings would be the first stage in conversing with Neighbouring Authorities, with escalation to Senior Officers and the Chair and Vice-Chair of the Committee as required. The discussions would be framed by the emerging Statement of Common Ground (SoCG), which included the matters on which there had been agreement and disagreement. If another Local Authority wished to bring their Statement of Common Ground before the Council had

completed its own, then the same procedure in obtaining agreement from the Committee would be applied.

It was reiterated that any urgent changes required to the SoCG after it had been agreed by the Committee would occur in consultation with the Chair and Vice-Chair of the Committee. The Chair and Vice-Chair stated that if any significant issues had arisen, the Committee would be informed.

The Committee expressed support for the work undertaken by Officers.

RESOLVED: That

 The framework for future duty to cooperate processes, as summarised in paragraph 2.16 of the report with further detail outlined on meeting levels in paragraphs 2.7 to 2.10 of the report; sign-off procedure for minutes as detailed in paragraphs 2.11 to 2.12 and the sign-off procedures for Statements of Common Ground as detailed in paragraphs 2.13 to 2.15 of the report, be agreed.

338. <u>REFERENCE FROM COUNCIL - MOTION - MAIDSTONE CYCLE CAMPAIGN</u> <u>FORUM</u>

Councillor Harper addressed the Committee as the mover of the motion at the Council meeting held on 24 February 2021.

In considering the motion, the Committee reiterated the Council's agreement to work with the Maidstone Campaign Cycle Forum (MCCF) and expressed support for the motion. It was felt that following a meeting with the Councils Officers, Chairs and Vice-Chairs of the Committees and representatives of the MCCF, a report should be presented to the Committee to outline the suggested working protocols.

RESOLVED: That the motion be agreed and that the continued work with the MCCF be endorsed, with a report to be presented to the Committee outlining the suggested working protocols arising from the meeting.

339. <u>RESPONSE TO THE GOVERNMENT'S CONSULTATION ON DRAFT</u> <u>REVISIONS TO THE NPPF AND A NEW DRAFT NATIONAL MODEL DESIGN</u> <u>CODE</u>

The Principal Planning Officer introduced the report and stated that the Government's consultation on Draft Revisions to the National Planning Policy Framework (NPPF) and new draft National Model Design Code would occur between 8 February 2021 and 27 March 2021.

The implications to development management were outlined to include a 10% requirement for all major developments that included housing to be for affordable housing, the incorporation of tree lined streets for development, increased flood risk tests, that ill-designed proposals could be rejected and that the scale and extent of development within national

parks and area of outstanding national beauty (AONB) were sensitive to the area and that historic statues and memorials were protected.

The considerations to plan making were that design codes for larger scale development should have a 30-year vision, an expansion of the tests of soundness, restrictions of the use of Article 4 directions and higher tests for its use and its application to smaller geographical areas, that neighbourhood plans could also allocate larger sites and be involved in the development of the local planning authority's (LPA) design policies.

The draft National Design Code aimed to support LPAs in formulating their own design codes to manage development in the local area.

In discussing the responses, the Committee expressed support for the responses as detailed in Appendix 1 to the report. The changes suggested included that reference should be made to the Council's effort to protect office space of value within the Town Centre against conversion to residential use, to seek a definition on what was meant by 'attractive' in regards to cycle routes and to include a comment on the importance of the setting of the AONB.

RESOLVED: That

- The content of the national government consultation 'A consultation on draft revisions to the National Planning Policy Framework and a new draft National Model Design Code' be noted; and
- 2. The draft responses to the consultation as shown in Appendix 1 to the report be agreed for submission (as may be amended by the Head of Planning and Development following consideration of the Committee's comments by 19 March 2021 in consultation with the Chair and Vice-Chair of the Committee) to the Ministry of Housing, Communities and Local Government, before 11.45 p.m. on 27 March 2021.

340. LOCAL PLAN REVIEW REGULATION 18 PREFERRED APPROACHES PUBLIC CONSULTATION RESPONSE

Prior to the report's introduction Mr Steve Heeley, Save Our Heathlands Action Group, and Mr Chris Hawkins, DHA Planning addressed the Committee.

The Principal Planning Officer introduced the report and stated that the Regulation 18 Preferred Approaches Public Consultation Document and Sustainability Appraisal occurred from 1 December 2021 to 8 January 2021. The full responses were available to view on the Council's website.

Approximately 3,200 responses had been received, the majority of which were from the public within the Maidstone and neighbouring Borough's. A total of 2,300 responses were received in relation to the garden communities proposed in Lidsing and Heathlands, at 1,700 and 500 respectively.

The overall concerns within the responses received from infrastructure providers and statutory consultees related to highway network capacity, the impact of the proposed growth on the strategic road network of the M20 and M2, waste water capacity, gas network capacity of the sites within the vicinity of Marden, level crossing safety due to new development, the provision of GP surgeries, the impact on Kent Downs AONB and protected habitats. It was confirmed that the Council would continue to engage in discussion with the aforementioned bodies to resolve any concerns, with further evidence-based work to take place up until the Regulation 19 consultation.

The main concerns from neighbouring authorities included the impact on infrastructure, impact on protected landscapes and habitats, housing supply and cross-boundary impact of growth. The Council had engaged in discussions with its neighbouring authorities and was in the process of drafting Statements of Common Ground.

In response to questions, the Strategic Planning Manager reiterated that a significant level of Member engagement was undertaken prior to the Regulation 18 public consultation, with further Member engagement to occur leading up to Regulation 19.

It was confirmed that in moving forward towards Regulation 19, further consideration would be given to the overall scope and spatial strategy of the sites proposed.

RESOLVED: That the report be noted.

341. <u>STATEMENT OF COMMON GROUND BETWEEN MAIDSTONE BOROUGH</u> <u>COUNCIL AND TUNBRIDGE WELLS BOROUGH COUNCIL</u>

The Senior Planner introduced the report and noted that both the Council and Tunbridge Wells Borough Council (TWBC) had worked closely through the duty to cooperate (DtC) requirement. Following these discussions and the creation of cross-boundary documents, the Statement of Common Ground (SoCG), attached as Exempt Appendix 1 to the report, had been produced. The general contents of a SoCG were outlined.

The Senior Planner explained that as TWBC was approaching their Regulation 19 Consultation, the SoCG had to be approved before it commenced. Before the Council commenced its own Regulation 19 consultation, another SoCG between the two authorities would need to be agreed.

If the Committee requested any changes to the SoCG as shown in Exempt Appendix 1 to the report, these would also need to be agreed by Tunbridge Wells Borough Council.

The iterative process in drafting a SoCG was highlighted, with further DtC meetings to take place as the Council moved through the Local Plan Review process.

RESOLVED: That the Statement of Common Ground between Maidstone Borough Council and Tunbridge Wells Borough Council, as attached at Exempt Appendix 1 to the report, be agreed.

342. DURATION OF MEETING

6.30 p.m. to 7.45 p.m.

2020/21 WORK PROGRAMME

	Committee	Month	Origin	CLT to clear	Lead	Report Author
Cycling Infrastructure Alternatives funded through the Business Rates Retention Pilot Scheme	SPI	08-Jun-21	Officer Update		William Cornall	James Lehane
Potential Procurement of a Cycle and/or E-Scooter Hire Operator within the Borough	SPI	08-Jun-21	Officer Update		Wiliam Cornall	Alex Wells
KCC 20mph Speed Limit Pilot - Summary of Conclusions	SPI	Awaiting Date for Pilot Information to be Released by KCC	Cllr Request	?	твс	твс
Non-Spatial Policies	SPI	ТВС	Cllr Request	?	Rob Jarman	Rob Jarman
Overview of the Draft Building Safety Bill and the Implications for the Council	SPI	ТВС	Officer Update		William Cornall	Robert Wiseman
Revised Integrated Transport Strategy	SPI	ТВС	Officer Update	Yes	твс	твс
Virtual Permit Management - Visitor Permits	SPI	ТВС	Officer Update		Jeff Kitson	Alex Wells
Referenced from Economic Regeneration and Leisure Committee - Review of the use of Section106 - McDonalds Planning Approval, 2-8	SPI	ТВС	ERL Committee		ERL Committee	Oliviya Parfitt
KCC 20mph Speed Limit Pilot Scheme - Hale Road	SPI	ТВС	Cllr Request		твс	ТВС

Agenda Item 14

Strategic Planning and Infrastructure Committee

13 April 2021

Otham Neighbourhood Plan (Regulation 17A)

Final Decision-Maker	Strategic Planning and Infrastructure
Lead Head of Service	Rob Jarman, Head of Planning and Development
Lead Officer and Report Author	Anna Ironmonger, Strategic Planning, Planning Officer
Classification	Public
Wards affected	Downswood & Otham, Shepway South, Shepway North, Bearsted, Leeds, Sutton Valence & Langley, and Park Wood.

Executive Summary

The Otham Neighbourhood Development Plan was examined by an independent examiner, who recommended that the Plan (once modified) move to local referendum (Background Document 1). Under the Neighbourhood Planning (General) Regulations 2012 (as amended), the planning authority is required to make a decision on what action to take in response to the examiner's recommendation. This report seeks approval to move the Otham Neighbourhood Plan, as modified, to local referendum (Appendix 1). Following a successful referendum, the neighbourhood plan forms part of the Maidstone Development Plan and must be made (adopted) by Council.

Purpose of Report

Decision

This report makes the following recommendations to this Committee:

- 1. The modifications to the Otham Neighbourhood Development Plan as set out in the examiner's report be agreed.
- 2. The Otham Neighbourhood Plan proceeds to local referendum

Timetable	
Meeting	Date
Strategic Planning and Infrastructure Committee	13 th April 2021

Otham Neighbourhood Plan (Regulation 17A)

1. CROSS-CUTTING ISSUES AND IMPLICATIONS

Issue	Implications	Sign-off
Impact on Corporate Priorities	It is not expected that the recommendations will by themselves materially affect achievement of corporate priorities, but the plan will form part of the Maidstone Development Plan following a successful referendum, and will assist in the delivery of the Council's four strategic priorities	Rob Jarman, Head of Planning and Development
Cross Cutting Objectives	Following a successful referendum, the Otham Neighbourhood Plan will form part of the Maidstone Development Plan, and will assist in the delivery of the Council's four strategic objectives.	Rob Jarman, Head of Planning and Development
Risk Management	See section 5	Rob Jarman, Head of Planning and Development
Financial	The proposals set out in the recommendations are all within already approved budgetary headings and so need no new funding for implementation is needed. The costs for the referendum and adoption of the Otham Neighbourhood Plan are borne by the Borough Council. There is a dedicated budget for this purpose, funded by MHCLG neighbourhood planning grants.	Section 151 Officer & Paul Holland (Finance Team)
Staffing	We will deliver the recommendations with our current staffing.	Rob Jarman, Head of Planning and Development
Legal	Accepting the recommendations will fulfil the Council's duties under the Town and Country Planning Act 1990, as amended by the Localism Act 2011, the Housing and Planning Act 2016, and the Neighbourhood Planning Act 2017. The recommendations also comply with the Neighbourhood Planning (General) Regulations 2012 (as amended).	Cheryl Parks (Legal Team)
Privacy and Data Protection	Accepting the recommendations will increase the volume of data held by the Council. The data will be held in line with the Council's, records retention policy, data protection policies and the GDPR.	Orla Sweeney (Policy and Information Team)

Equalities	The Council has a responsibility to support communities in developing a Neighbourhood Plan. This responsibility is set out in the Maidstone Statement of Community Involvement. The neighbourhood planning process provides an opportunity for communities to develop a plan that meets the needs of its population.	Orla Sweeney Senior Policy and Engagement Officer
Public Health	We recognise that the recommendations will have a positive impact on population health or that of individuals.	Paul Clarke, Public Health Officer
Crime and Disorder	There are no implications for crime and disorder.	Rob Jarman, Head of Planning and Development
Procurement	The appointment of an independent examiner from IPE was made under the procurement waiver signed by the Director of Finance and Business Improvement.	Rob Jarman, Head of Planning and Development & Section 151 Officer

2. INTRODUCTION AND BACKGROUND

2.1 Neighbourhood Plans can be prepared by parish councils and designated neighbourhood forums for their neighbourhood area. A neighbourhood plan will go through two rounds of mandatory public consultation before independent examination, local referendum and being 'made' (adopted) by Maidstone Borough Council. The procedures for designating a neighbourhood area and the preparation of a neighbourhood plan are set out in the Neighbourhood Planning (General) Regulations 2012 (as amended).

Progress of the Otham Neighbourhood Plan

- 2.2 The Neighbourhood Planning Area, which comprises the whole of Otham parish, was designated on 1 August 2017. A formal six-week consultation on the pre-submission draft Otham Neighbourhood Plan and supporting documents (Regulation 14) took place between 22 July 2019 and 6 September 2019.
- 2.3 The Regulation 15 Submission Plan and supporting documents were submitted to the Borough Council on 8 September 2020. The Plan was subject to a further six week consultation, known as the Regulation 16 consultation, from 16 October 2020 to 27 November 2020.

- 2.4 In accordance with the agreed neighbourhood planning protocol, the Borough Council submitted representations to both consultations. The Regulation 14 response was submitted under the delegated authority of the Head of Planning and Development. The Regulation 16 response was submitted following the agreement of this committee at its meeting of 9 November 2020.
- 2.5 Throughout the preparation of the Otham Neighbourhood Plan, communication with the parish council has been maintained. Officers have offered advice and support to the parish council on a range of issues, including draft iterations of the plan. The Otham Neighbourhood Plan includes policies on:
 - Heritage, conservation and landscape protection
 - Enhancing green space and biodiversity value
 - Protecting the Countryside
 - Promoting active and sustainable travel
 - Managing the built environment
 - Community and leisure

Examination of the Otham Neighbourhood Plan

- 2.6 The appointment of Derek Stebbing (from Intelligent Plans and Examinations) as an independent examiner was agreed with Otham Parish Council. The independent examiner was appointed through the Council's procurement waiver signed by the Director of Finance and Business Improvement. The Otham Neighbourhood Plan and supporting documents, together with the representations received during Regulation 16 consultation, were forwarded to the examiner who dealt with the examination through written representations, concluding that a public hearing was not necessary. The examiner's report was received on 4 March 2021 and has been published on the Borough and Parish Councils' website (see background document 1).
- 2.7 The examiner concluded that subject to modifications the Plan meets the Basic Conditions. The modifications are set out in Appendix to the Examiner's report (background document 1) and have been summarised at paragraph 2.10 below.
- 2.8 The examiner also concluded that the plan has been prepared and submitted for examination by a qualifying body the Otham Parish Council (the Parish Council); the plan has been prepared for an area properly designated the Otham Neighbourhood Plan Area, as identified on the Map at page 3 of the plan; the plan specifies the period to which it is to take effect from 2020 to 2035; and the policies relate to the development and use of land for a designated neighbourhood plan area.
- 2.9 The examiner recommended that the Otham Neighbourhood Plan, once modified, proceeds to referendum on the basis that it has

met all the relevant legal requirements.

2.10 The modifications have been summarised below.

Proposed	Modification
Modification	
Number	
PM1	Policy HC1 requires an amendment to include a
	reference to Appendix 3 which describes the
	designated Otham Heritage Trails (originally
DMD	drafted as Heritage Walks).
PM2	Policy HC2 is to be amended to make reference to
	accompanying maps and Appendix 3 to improve
PM3	the clarity and understanding of the policy.
PMS	Policy GS2 should provide inset maps of each
	Local Green Space to enable users to identify the boundaries of each site.
PM4	Policy GS4 seeks to resit the erection of any
P1*14	physical boundary between 2 fields. It is
	proposed to delete this policy as it is not
	considered that a departure from national policy
	and guidance has been significantly justified.
	Therefore, the basic conditions have not been
	met.
PM5	Policy GS6 requires a minor amendment to
	recognise that the planning of new woodland will
	assist in carbon reduction, instead of generating
	carbon revenue.
PM6	Policy AC1 (as originally drafted) sought to
	ensure that further developments within the plan
	area, that are not already identified within the
	adopted Maidstone Borough Local Plan, do not
	result in the coalescence of the village of Otham
	with urban parts of Maidstone. The policy
	identified areas of land with high or moderate
	anti-coalescence.
	The Examiner, in his preliminary questions, asked
	for further information on evidence sources that
	led to the categorisation of the identified land
	with high or moderate anti-coalescence. This is
	echoed representations made during the
	Regulation 14 consultation.
	The Parish Council outlined that a desk-based
	assessment of underdeveloped parcels of land
	was carried out. The assessment was based on
	criteria that any single parcel of land separating a
	residential part of Otham village from urban
	Maidstone or another village made it of high anti-

	coalescence value. Where two adjacent parcels of land existed to separate the settlements the land was of moderate anti-coalescence value.
	The assessment increased the number of parcels of land covered by the policy between the Regulation 14 iteration and Regulation 15 iteration of the plan.
	The Borough Council raised concerns that the policy was originally drafted was not in general conformity with strategic policies in the adopted Maidstone Borough Local Plan and certain parcels of land overlap with other policy designations ¹ .
	The Examiner, recognised the potential risk from developments on the extent of countryside around the village and the possible impacts upon the character of the village.
	PM6 proposes to revise the policy, including renaming to 'Protecting the Countryside' to address the protection of the countryside around Otham in more generic terms.
PM7	Overlap between policies ST1, ST2 and ST3 has been identified. The three policies should be consolidated into two.
	Policy ST4 as drafted does not constitute a land use policy and is deletion is proposed.
PM8	Policy BE1 is to be amended to fully reflect national policy and advice from the Environment Agency.
PM9	Policy PE4 minor amendment for accuracy (remove permitted and replace with supported).
PM10	Policy CL1 as drafted considers the need for a new, larger, multi-use village hall to cater for a wider range of social and leisure activities. The policy does not constitute a land use policy in that is contingent upon the results of a community need survey. The results of the survey are unknown.
	The issue was raised by the examiner in his preliminary questions and the Parish Council confirmed that the survey had not yet been

¹ A housing site allocation at West of Church Road, Otham (Map 6.1 Area D1), contrary to local plan strategic policy H1(8); part of the designated Len Valley Landscape of Local Value (Map 6.1 Area A), contrary to local plan strategic policy SP17(6); Map 6.1 is not clear on the extent of the anti-coalescence policy northwards for Area A; and Designations of Local Green Space areas proposed in the neighbourhood plan, which will have protection equivalent to national Green Belt policy (Map 6.1 Areas part D2, part C and F2).

	commissioned. A financial contribution towards the survey has been made to the Borough Council by the developer of H1(7).
The examiner concluded that if Policy CL1 is to a justified, it cannot be contingent upon a survey that has not taken place. In order to determine the support for a new village hall, consideration has been given to the public consultation and engagement work.	
	The Policy is to be amended to include development management criteria to ensure a new village hall can be developed, should a site be identified.
PM11	Include reference within the Plan to a potential future review of the Plan to take account of the Local Plan Review.

Referendum of the Otham Neighbourhood Plan

- 2.11 In accordance with the neighbourhood planning regulations (Regulation 17A), the local planning authority is required to make a decision on what action to take in response to the examiner's recommendations. The committee can either:
 - Accept the examiner's report (with or without modifications).
 - Decline to accept the report.
 - Accept the report (with or without modifications) together with further modifications the Council deems necessary.
- 2.12 If the Committee is satisfied that the Otham Neighbourhood Plan meets the basic conditions; is compatible with the European Convention on Human Rights; and complies with the statutory requirements set out in the Town and Country Planning Act 1990 (as amended), or would do so with modifications then it must decide to move the neighbourhood plan to local referendum.
- 2.13 The basic conditions are outlined in paragraph 8(2) of the Schedule 4B to the Town and Country Planning Act 1990 (as amended) and the neighbourhood plan must:
 - Have regard to national policies and advice contained in guidance issued by the Secretary of State.
 - Contribute to the achievement of sustainable development.
 - Be in general conformity with the strategic policies contained in the development plan for the area of the authority.
 - Be compatible with and not breach EU obligations.
 - Meet prescribed conditions in relation to the neighbourhood plan and prescribed matters have been complied with in connection with the proposal for the neighbourhood plans.

- 2.14 Regulation 32 of the 2012 Regulations prescribes a further basic condition for a neighbourhood plan, which requires that the making of the neighbourhood plan does not breach the requirements of Chapter 8 of Part 6 of the Conservation of Habitats and Species Regulation 2017.
- 2.15 It is considered by officers that the Otham Neighbourhood Plan (as modified) has met the statutory requirements, including its policies being in general conformity with the strategic policies of the Maidstone Borough Local Plan 2017. It is recommended by officers that the Committee approves the examiner's modifications set out in his report and makes a decision to move the Otham Neighbourhood Plan to local referendum.
- 2.16 Following a successful referendum a neighbourhood plan becomes part of the development plan. The decision of this Committee will be published on the Maidstone Borough Council's website. Where a decision statement detailing an intention to send a neighbourhood plan to referendum has been issued, that plan can be given significant weight in decision-making, so far as the plan is material to the application (PPG change in response to the coronavirus pandemic).

3. AVAILABLE OPTIONS

- 3.1Option A: The Committee agrees to accept the recommended modifications outlined in the examiner's report and moves the Otham Neighbourhood Plan to local referendum
- 3.2Option B: The Committee agrees to decline the Examiner's report recommendations, and moves the Otham Neighbourhood Plan to local referendum without any modifications being made
- 3.3Option C: The Committee does not agree to move the Otham Neighbourhood Plan to local referendum.

4. PREFERRED OPTION AND REASONS FOR RECOMMENDATIONS

- 4.1The preferred option is Option A and the Committee agree to move the Otham Neighbourhood Plan, as modified, to local referendum. If the local authority is satisfied that the statutory requirements have been met, then it is required to move the neighbourhood plan to referendum.
- 4.2It is the view of officers that the Otham Neighbourhood Plan has met the prescribed legislative requirements and there are no reasons to reject the examiner's proposed modifications. The modifications ensure that the plan policies are compliant with national policy. To not move the plan to local referendum would prevent any further progress and could compromise the good working relationship that officers have with Otham

Parish Council.

5. RISK

5.1 The risks associated with this proposal, including the risks if the Council does not act as recommended, have been considered in line with the Council's Risk Management Framework. That consideration is shown in this report at paragraphs 4.1 and 4.2. We are satisfied that the risks associated are within the Council's risk appetite and will be managed as per the Policy.

6. CONSULTATION RESULTS AND PREVIOUS COMMITTEE FEEDBACK

6.1 The Otham Neighbourhood Plan has been subject to two rounds of formal public consultation, and the representations have been submitted to an independent examiner for consideration. The representations, including those submitted by the Borough Council, have helped to shape the neighbourhood plan.

7. NEXT STEPS: COMMUNICATION AND IMPLEMENTATION OF THE DECISION

7.1 The decision of this Committee will be published on the Maidstone Borough Council's website. Officers will work with Electoral Services to arrange a local referendum, in accordance with the Neighbourhood Planning (Referendums) Regulations 2012. Subject to the outcome of the referendum, a report on the results will be brought back to this Committee and, if successful, a recommendation to Council to make the neighbourhood plan will be sought.

8. **REPORT APPENDICES**

Appendix 1: Otham Neighbourhood Plan 2020 – 2035

9. BACKGROUND PAPERS

Background Document 1: Examiner's report on the Otham Neighbourhood Plan

https://localplan.maidstone.gov.uk/home/documents/neighbourhoodplans/otham/r17-examination/Otham-Parish-Neighbourhood-PlanExaminer-Report-040321.pdf

OTHAM PARISH NEIGHBOURHOOD PLAN 2020-2035

Our vision is that Otham be recognised as an important, ancient historic village nestled in a unique rural setting, with a vibrant community at its heart, providing a green oasis for the visiting population of Maidstone and part of a 'Green Corridor' that stretches from the edges of Maidstone, through the parish eastwards towards Leeds village. It should continue to thrive, meeting the evolving needs of the community while preserving the ancient core of Otham Village, its Conservation Area, its numerous listed buildings and its rural character.



CONTENTS

		page
1. Introduc	tion	3
2. About O	tham Parish	4
3. Objectiv	es of the Neighbourhood Plan	7
4. Heritage	, Conservation and Landscape Protection	8
5. Enhancir	ng Green Space and Biodiversity Value	19
6. Protectir	ng the Countryside	23
7. Promotir	ng active and sustainable travel	25
8. Managing the built environment		
9. Commur	nity and Leisure	32
Appendix 1	Description of and justification	
	for local Green Spaces	34
Appendix 2	Walker Survey	40
Appendix 3	Heritage Trails	41
Appendix 4	Gore Court, Otham	49
Appendix 5	The SSSI at Spot Lane Quarry	51



Bishops, Avery Lane

1. INTRODUCTION

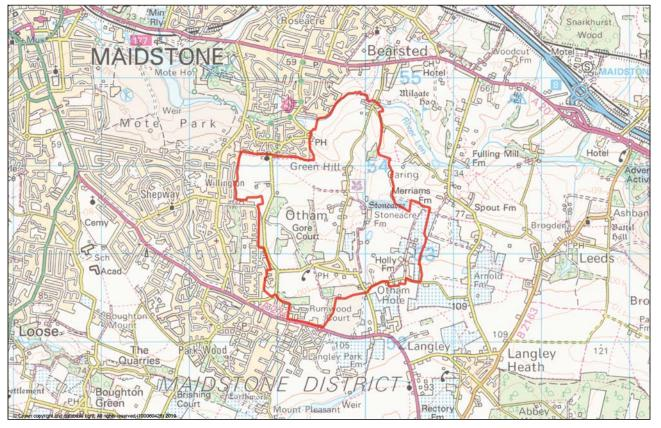
- 1.1 The Otham Parish Neighbourhood Plan is a planning document. It is part of the Government's approach to planning, which aims to give local people more say about what goes on in their area.
- **1.2** The Neighbourhood Plan provides a vision for the future of the community, and sets out clear planning policies to realise this vision. It covers the period from (2020 to 2035).
- **1.3** The Otham Parish Neighbourhood Plan has been shaped by the community through extensive and direct consultation with the people of Otham and others with an interest in the Parish.
- 1.4 How the Neighbourhood Plan fits into the Planning System

Maidstone Borough Council approved the designation of Otham as a Neighbourhood Area on 1st August 2017. The Neighbourhood Area follows the Otham Parish boundary (see map below).

1.5 Neighbourhood Plans must be in line with European Regulations on Strategic Environmental Assessment and Habitat regulations. They must also have regard for national planning policy; contribute to sustainable development principles and

conform generally to the strategic policies of the Maidstone Borough Council Local Plan. The Parish Council has considered all of the strategic policies of the local plan and this Neighbourhood Plan focuses on those of local importance.

- 1.6 The relationship with the Local Plan is important because evolving Government policy and the continuing pressure for housing in the wider area means that the Maidstone Borough Local Plan is currently being reviewed to cover the period 2022-2037. It is presently envisaged that the Local Plan Review will be adopted in late-2022, and the implications for the Neighbourhood Plan will then need to be considered. If necessary, the Neighbourhood Plan will be reviewed to ensure that it remains an important part of the statutory development plan for the Parish.
- 1.7 The Otham Parish Neighbourhood Plan gives local people the opportunity to have a say in how the parish should evolve. Following a successful referendum, this plan will become part of the Maidstone Development Plan and will influence planning decisions made by the local authority.



Otham Neighbourhood Area

22

2. ABOUT OTHAM PARISH

- 2.1 Otham has significant heritage value and this is described in Chapter 4 'Heritage, Conservation and Landscape Protection'.
- 2.2 Social and Communal Value. The parish is characterised by open farmland lying alongside and between mature wooded hills with some excellent views of neighbouring parishes including, Bearsted, Leeds and Langley. At the centre lies the Conservation Area



View to Langley

- 2.3 The church serves the people of Otham, Langley, Downswood, Willington and Madginford. The nursery school which is held in the village hall, has drawn children from a similar area for many years. An annual village fete on The Green brings back past villagers who now live in the surrounding area and revives the collective memory of the village.
- 2.4 Numerous footpaths and bridleways allow visitors, whether on cycle, horse or foot, easy access to the village from the surrounding parishes particularly Maidstone town.
- **2.5** Bearsted Football Club and Rumwood Cricket Club have their playing fields here.
- 2.6 The White Horse Public House at the junction of White Horse Lane and Honey Lane was built in 1909.
- 2.7 Ancient Bicknor Wood is owned and managed by Bicknor Woods Residents Community Group as an amenity for local people.
- 2.8 The position of Otham parish lying to the east of Maidstone allows it to act as an important part of a wider 'Green Corridor' of beautiful open countryside to the east, with the Downs including the Pilgrims Way lying to the North. This 'Green

corridor' of which Otham parish is an integral part performs an important function which the Otham Neighbourhood Plan seeks to protect and enhance.

- 2.9 Evidential Value. As well as the church parish records preserved in the Kent History and Library Centre (KHLC), there is other extensive material relating to the manors of Otham and Stoneacre which, historically, made up the village. The Otham Conservation Area Appraisal, which was approved by Maidstone Borough Council in February 2009, highlights the history of the area and describes both key listed buildings and others of positive value as well as giving further references to documentary evidence concerning the village.
- 2.10 Archaeological Interest centres on the extraction of ragstone in the village and the survival of part of the medieval quarry. In addition, the medieval hall houses form an important group of survivals and historical resource while Kent County Council Heritage Environment Record holds details of individual archaeolological findings.
- 2.11 A Site of Special Scientific Interest (SSSI) is sited on the northwest boundary of the village at its boundary with Downswood. See Appendix 5 for a description of the site.
- 2.12 Designated Landscapes. 'Stoneacre' is a National Trust house and garden within the Conservation Area, but an early 19th century park and garden was created around 'Gore Court' on the western side of the village.



Stoneacre

- 2.13 Aesthetic Value. The village of Otham connects the important green space of Mote Park in the centre of Maidstone to the rural countryside which extends eastwards to Leeds Castle. Because the land is actively farmed, Otham is itself an attractive green area, providing outstanding views of the surrounding countryside. Many of the houses are timber framed or use a mix of brick and ragstone in their construction.
- 2.14 Landmark Status. The village green lying within the Conservation Area, was gifted as a memorial to those who fell in the First World War. The Church of St. Nicholas and Church House (built on the site of the Court House) form a significant group on the western side of the village.
- 2.15 Group Value. The development of the Len Valley is similar to the Loose Valley both geographically and in sharing a history of ragstone quarrying and paper making. These two valleys form green spokes radiating from Maidstone emphasising its reputation as the centre of the Garden of England.
- 2.16 Due to the presence of a 'Limestone Hythe Formation – (Kentish ragstone)', most of the parish is designated as a Kent County Council Minerals Safeguarding area. Because of the geological nature of ragstone formation, 'swallow' (sink) holes may appear in the parish; hence the name Otham Hole to the area in the southernmost part of the parish.
- **2.17 Farming in Otham.** Otham has a long history of farming first recorded in the Domesday Book.

In the 14th and 15th Centuries extensive ragstone quarrying took place. This was to shape the land and the results of quarrying can be seen today in the valley that borders the Village Green and extends southwards to Honey Lane.

Hop and fruit growing is recorded in the 18th century. At that time fruit trees were larger than seen today and this allowed the grazing of sheep in the same field as those used for fruit production. Alternatively nuts or currants were grown under the trees.

Hop production that had developed in Otham declined in the 1950s and 1960s, as did the farming of pigs, chickens and cattle. The resulting land mainly went into arable crops and sheep farming.

In Otham today there is a variety of farming undertaken by long established local farmers.

At the northern end of Otham lies Greenhill Farm. Here free range Christmas turkeys; chickens for the table and lambs are farmed. In addition, there is stabling for horses.

Stoneacre Farm has grazing for sheep and horses and land is also used for fruit farming. Horses are also stabled at Stoneacre Farm to cater for the extensive horse riding which takes place in and around Otham.

Arable farming occurs in the fields to the west of Otham Street.



In addition there is extensive fruit farming. W.B. Chambers & Son of Oakdene Farm employ a large number of people including up to eighty people who work in Otham. Ninety acres of farmland produce 400 tonnes of raspberries, blueberries, blackberries and currants. The fruit is sold to supermarkets and local stores.

Otham's agricultural acreage is being reduced by extensive use of grade 2 farmland for housing development. At least one of the long-established farming families in the parish believes that this shrinkage of the available farmland together with increased traffic and footfall is threatening the continuation of farming in Otham.



Greenhill House

2.18 In the 1911 census there were just under 100 dwellings in Otham with the majority in the historic centre and the remainder dispersed across the parish. 100 years later this number had increased to 193 mainly through developments in two areas – in and around the triangle formed by White Horse Lane, Honey Lane and Simmonds Lane and on the western edge of the parish as part of the large Senacre Wood development. These newer homes are built in styles reflecting the era in which they were built.

> Relative to the number of dwellings existing in Otham prior to 2011, considerable building has already taken place or is planned both within the area covered by this plan and on its boundaries. Within Maidstone Borough Local Plan, Adopted October 2017 the following policies are relevant:

Policy H1(6) - North of Sutton Road (286 dwellings of which 100 collectively known as The Coppice are within Otham Parish)

Policy H1(7) North of Bicknor Wood (190 dwellings exclusively within Otham Parish in the original plan but now approved for 250)

Policy H1(8) West of Church Road (440 dwellings exclusively within Otham Parish)

Policy H1(9) Bicknor Farm (335 dwellings of which approximately 225 will be within the parish boundary).

All of the above together with consultation with local residents provided input to the Parish Council's development of its vision for Otham Parish:

That Otham be recognised as an important, ancient historic village nestled in a unique rural setting, with a vibrant community at its heart, providing a green oasis for the visiting population of Maidstone and part of a 'Green Corridor' that stretches from the edges of Maidstone, through the parish eastwards towards Leeds village. It should continue to thrive, meeting the evolving needs of the community while preserving the ancient core of Otham Village, its Conservation Area, its numerous listed buildings and its rural character.



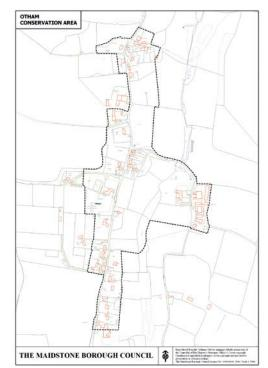
3. THE OBJECTIVES OF THE NEIGHBOURHOOD PLAN

The Otham Neighbourhood Plan aims to ensure that any development carried out in Otham Parish is sustainable and will not result in unacceptable harm to the form and function of the village and the wider parish. The Plan provides local policies on issues of specific importance to the community of Otham which have the objective of retaining, and wherever possible, enhancing the rural character and distinctiveness of the whole parish.

It also contains background information and guidance to help developers and planners make good decisions that will benefit the community both now and in the future. As with the vision, the objectives were formulated based upon consultation with local residents and lead to policies to respond to people's local wishes.

- **3.1** To meet any future residential needs, any new small-scale additional housing along with alterations and/or extensions to existing dwellings must sit sympathetically with the historic and rural character of the parish of Otham.
- **3.2** That the natural environment with its agricultural fields, uncultivated wild open spaces, beautiful rural views and profusion of mature woodland and hedgerows be maintained.

- **3.3** That the local community will live healthy lifestyles, making full use of their community centre, village green, local green spaces and network of accessible public footpaths, bridleways and heritage walks.
- 3.4 That the agricultural activities and community be supported such that the rural character of Otham can be assured and so that future generations of farmers can thrive here.





26

4. HERITAGE, CONSERVATION AND LANDSCAPE PROTECTION

4.1 Context

Age, Rarity and Survival. Otham lies in the Len Valley and is described in Domesday. The parish has at its heart a beautiful historic village which contains the majority of the dwellings that existed prior to 2011, the core of which lies within the parish's Conservation Area. Otham lies high up above a steep wooded valley commanding fine views and within sight of many fine houses.

The Grade 1 listed church of St. Nicholas, stands a kilometre or so away from the heart of the village. The nave is Norman with an early font and memorials to Hendley, Fludd and Bufkin families, including a fine example by Maximilian Colt. The 13th century tower contains one of the oldest bells in Kent. Later additions enlarged the building over the next two centuries which, luckily, suffered little change during the 19th century restoration. Below the church, on the banks of the River Len and opposite the eastern entrance to Mote Park, lies the site of the mill recorded in Domesday, later becoming one of the important paper mills serving the economy of Maidstone in the 18th and 19th centuries. Only the foundations remain.

Historic Associations. Of the many fine houses in the parish Wardes is architecturally the most important dating from the late 1300s. Gore Court, which is Grade II* listed, surrounded by a 19th century park, which is of historic importance and details of which are set out in Appendix 4, is the oldest house and is made up of two 15th century hall houses on the foundations of a much earlier house. Two other hall houses 'Synyards' and 'Belks', in Otham Street, lie on the edge of the medieval quarry as does a third, 'Stoneacre', which is currently owned and run by the National Trust. Stoneacre houses a precious collection of Blue Dragon china, kingposts in the hall, and a stained glass Madonna of 15th century. The crown posts and marvellous wooden window sills with the original shutters, were

revealed during restoration work early in the 20th century.

The remains of a medieval ragstone quarry lie in the centre of the Conservation Area. Six Wealden Hall houses still survive which were built around the edges of the quarry in the 15th century together with a further three on the western side of the village close to the church. All the Hall houses are 14th or 15th century and 'Madam Taylor's', with its fine Grade II listed brick garden wall, is a 16th century manor house and other smaller listed buildings form an important part of the historic heritage of Otham parish as do unlisted buildings such as The Old School and The Village Hall. A full description of these appears in the



Greenhill Cottage

Otham Conservation Appraisal (2009). The detailed analysis contained in the document states that all the buildings fall within the grades Essential, Positive or Neutral; none is graded negative. Various notable people have lived in the village, for example, following the rebellion of 1554 and the execution of Sir Thomas Wyatt, his widow, Jane, came here. Their grandson Francis, became the first governor of Virginia.

The earliest recorded footpaths are shown on the Ordnance Survey Drawings of 1797 as a network which is very similar to those of the present day. These supplement the local roads and allow short cuts between the groups of houses scattered over the parish as well as a more direct route into Maidstone than that afforded by the roads. Later maps, the tithe (1838) and the historical series of 25 inch Ordnance Survey maps (1865 to present), confirm these paths, as well as showing others. The maps emphasise how important the paths were, not only to allow adults to reach their place of work and children to attend school but also to allow access to the shops and markets of Maidstone. As well as providing freedom of movement, these paths linked the green spaces through which they travelled and this they continue to do to the present day.

The Protection of Views

The Settings of Heritage Assets GPA3 first published by English Heritage in 2015 and updated December 2017, provides advice in accordance with the National Planning Policy Framework (NPPF) and the related Planning Practice Guide (PPG). It emphasises the importance of preserving listed buildings and their settings which allow their significance to be appreciated. As well as pointing out that this will 'almost always include the consideration of views', the document goes onto to say that 'a conservation area is likely to include the settings of listed buildings and have its own setting'.

The paper also advises that 'contextual relationships between heritage assets apply irrespective of distance'; an example of this would be the view between the Green and the Church. GPA3 also states that 'views, however, can of course be valued for reasons other than their contribution to heritage significance. They may, for example, be related to the appreciation of the wider landscape where there may be little or no association with heritage assets.'

The Otham Conservation Area Appraisal (Maidstone Borough Council, 2009) confirms that 'an important feature of Otham's character is its internal and external landscape setting'. Examples of the different types of views are shown in the following views.

No. 19 shows a view eastwards towards the Conservation Area and Madam Taylor's, the 16C manor house (Grade II listed), across the demesne lands purchased by Thomas Hendly in 1543. Equally important are the reverse views containing the footpaths used to reach the Church from Greenhill and the Green for several hundred years, nos. 9 and 10.

The Otham Appraisal comments that the wide views towards the North Downs from the vicinity of Green Hill and the War Memorial are particularly important to the character of the Conservation Area and its setting, nos.7, 12, 13, 14, 15 and 16.

It further comments that these views and those over the wider landscape of fields and woodland make an important contribution to Otham's special rural character, nos. 1, 2, 3, 4, 5, 6, 8, 11 and 20.



While not in the conservation area, GPA3 advises that many historic assets have settings that have been designed to enhance their presence, for example the early 18C park surrounding Gore Court (Grade II listed), nos. 17 and 18.

The Otham Appraisal concludes by stating that 'as the setting for the Conservation Area, these views are to be protected'.

It is vital that the heritage value described above is maintained and this is entirely consistent with The National Planning Policy Framework (NPPF) Paragraph 185 which states:

Plans should set out a positive strategy for the conservation and enjoyment of the historic environment, including heritage assets most at risk through neglect, decay or other threats. This strategy should take into account:

a) the desirability of sustaining and enhancing the significance of heritage assets, and putting them to viable uses consistent with their conservation;

b) the wider social, cultural, economic and environmental benefits that conservation of the historic environment can bring;

c) the desirability of new development making a positive contribution to local character and distinctiveness; and

d) opportunities to draw on the contribution made by the historic environment to the character of a place.



It is also entirely consistent with The Maidstone Borough Local Plan Policy SP18 covering *The Historic Environment*:

To ensure their continued contribution to the quality of life in Maidstone Borough, the characteristics, distinctiveness, diversity and quality of heritage assets will be protected and, where possible, enhanced. This will be achieved by the council encouraging and supporting measures that secure the sensitive restoration, reuse, enjoyment, conservation and/or enhancement of heritage assets, in particular designated assets identified as being at risk, to include:

i. Collaboration with developers, landowners, parish councils, groups preparing neighbourhood plans and heritage bodies on specific heritage initiatives including bids for funding;

ii. Through the development management process, securing the sensitive management and design of development which impacts on heritage assets and their settings;

iii. Through the incorporation of positive heritage policies in neighbourhood plans which are based on analysis of locally important and distinctive heritage; and

iv. Ensuring relevant heritage considerations are a key aspect of site master plans prepared in support of development allocations and broad locations identified in the local plan.

4.2 Local Evidence

94% of residents believe existing views should be retained. (2018)

67% of residents believe that farming in Otham is important as it defines the rural character. (2015)

82% of residents support the Heritage Trails. (2018)

4.3 Aims

Our aim is to provide 'quality of place' through:

- providing walking routes that encourage residents and visitors to appreciate the historic sites within the parish thereby improving physical and mental health and knowledge and understanding. (See Appendix 3.)
- preserving the historical views between listed buildings in sympathy with their environment.
- preserving the extensive views of the North Downs as well as allowing appreciation of the countryside and wildlife in its historical environment thus providing both interest and relaxation.

4.4 Policies

HC1: Development will be supported provided it does not detract from the recreational and educational value of the designated Otham Heritage Trails 1 and 2 as set out in Appendix 3.

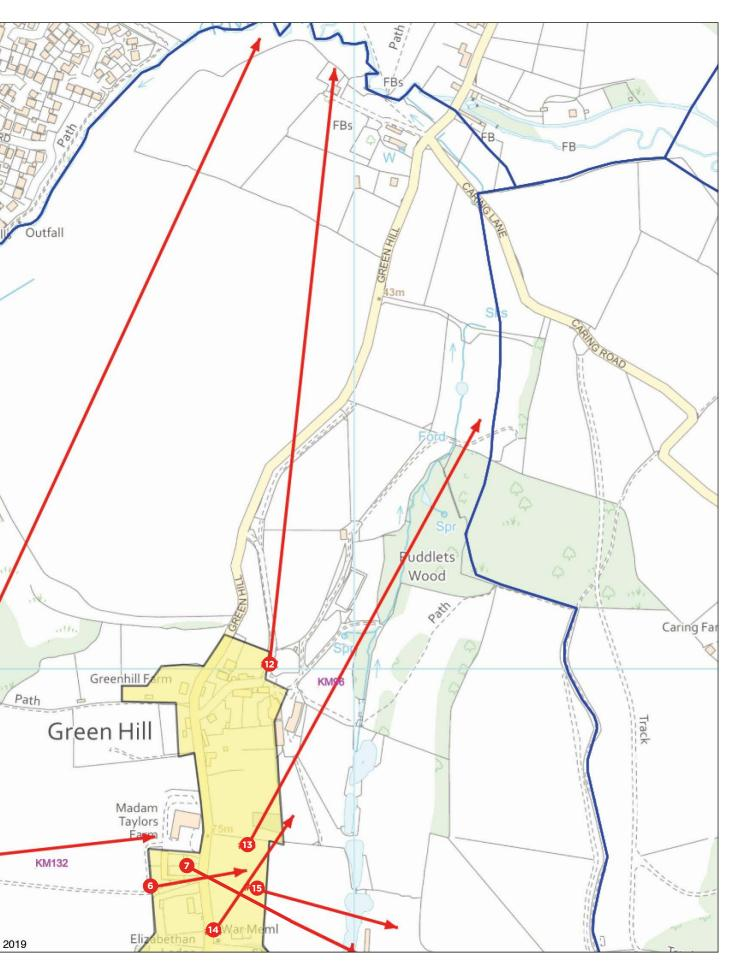
HC2:Protection of views:

- Development proposals must give consideration to the identified shortrange and long-range views across the countryside and the village. These views are shown on the accompanying maps (HC2 Maps 1 and 2), and views from the Otham Heritage Trails are described in Appendix 3.
- Where appropriate, development proposals should seek to safeguard the identified views. Proposals which could affect views that are a part of the setting of heritage assets should be accompanied by an assessment of the contribution the views make to the significance of such assets, and the measures that have been taken to avoid or minimise any harm.

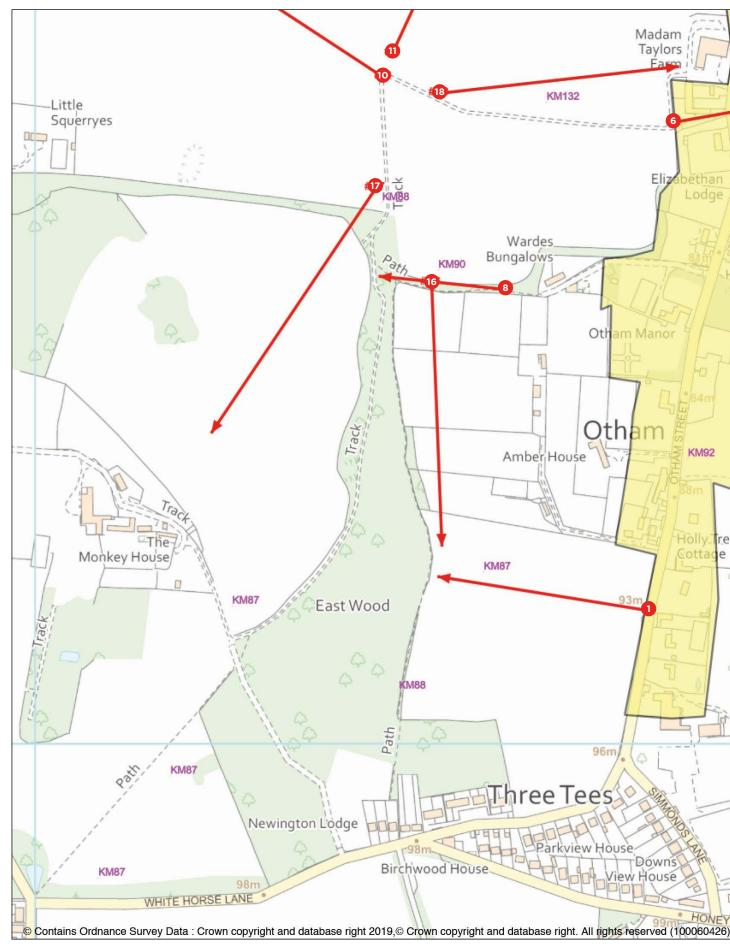


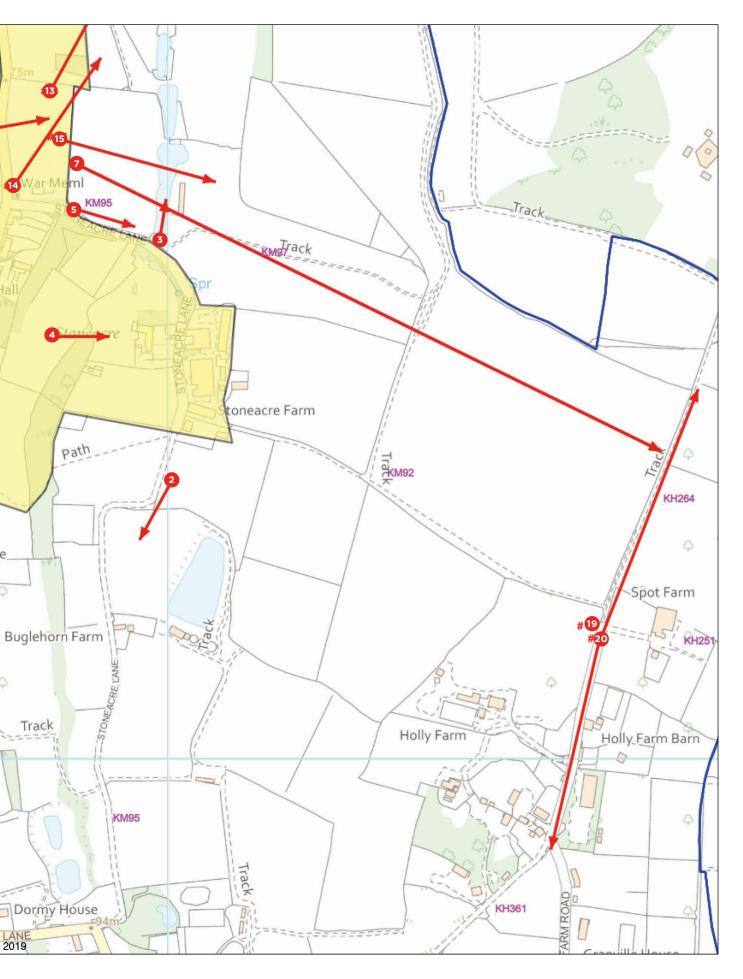
HC2: Protection of views: Map 1

	1-1-3			
	View	-		
	reference number	Photograph reference		F F F F F F F F F F F F F F F F F F F
	on map	number	Description of view	
	1	1	Looking west from Otham Street to East Wood	
	2	2	Looking south on Rooks Lane, south of Stoneacre.	
	3	3	Fishpond below Stoneacre	
	4	4	Stoneacre from the west	CHIME THE SHOW
P	5	5	Stoneacre Lane looking east to Maiden Valley	
	6	6	Looking east to Otham Village Green beside The Barn	
Γ	7	7	Looking eastwards across Otham Village Green from Madam Taylor's	
14	8	8	East Wood from footpath KM90	Weir Outfa
R	9	9	Looking west along Len Valley Walk (footpath KM86)	Sewage
J.	10	10	Looking west from middle of field on footpaths KM132 and KM88	Ppg Sta
The second	11	11	Looking north to the Downs across the field from footpaths KM132 and KM88	
	12	12	Looking north from Greenhill Farm to the Downs from footpath KM96	
	13	13	Looking northeast from Otham Village Green to the Downs	
S	14	14	Looking northeast from the war memorial on Otham Village Green	
1	15	15	Looking east from Otham Village Green	DOD DRIVE
5Y	16	16	Looking south towards East Wood from footpath KM90	
IF.	17 18	17	Looking southwest from footpath KM88 towards Gore Court Looking east from footpath KM88 towards the Conservation	
D'I	10	18	Area and Downs	
1	19	19	Looking north from north end of Holly Farm Road	MOR Masts
FIT.	20	20	Looking south along Holly Farm Road from northern end at	
0			junction with bridleway KH264	
				ALE ZAR
1	11/144			THE SAME WY, WY,
	- ILL		KINGS ACRE	
V	Villin	gton		
	v 111111	9.001	КМ86	
			PW	
			DEC	
			ž	
			KM88	
			R	
			ĭ	
	TE	7 5/1	C	
	a	11 m		
	IL.	(Stall		10
		-In		18
		-	Little Squerryes	
			Squerryes	11
				11
C	Contains Or	dnance Survey	Data : Crown copyright and database right 2019,© Crown copyright a	nd database right. All rights reserved (100060426)



HC2: Protection of views: Map 2







1. Looking west from Otham Street to East Wood (ancient woodland)



3. Fish pond below Stoneacre



5. Stoneacre Lane looking east to Maiden Valley



2. Looking south on Rooks Lane, south of Stoneacre



4. Stoneacre from the West



6. Looking east to Otham Village Green beside The Barn



35

7. Looking eastwards across Otham Village Green from Madam Taylor's



8. East Wood from footpath KM90



9. Looking west along Len Valley Walk (footpath KM86)



10. Looking west from middle of field on footpaths KM132 and KM88



11. Looking north to the Downs across the field from footpaths KM132 and KM88



12. Looking north from Greenhill Farm to the Downs from footpath KM96



13. Looking northeast from Otham Village Green to the Downs



15. Looking east from Otham Village Green



14. Looking northeast from the war memorial on Otham Village Green





16. Looking south towards East Wood from footpath KM90



17. Looking southwest from footpath KM88 towards Gore Court



18. Looking east from footpath KM88 towards the Conservation Area and Downs



20. Looking south along Holly Farm Road from northern end at junction with bridle way KH264



19. Looking north from north end of Holly Farm Road

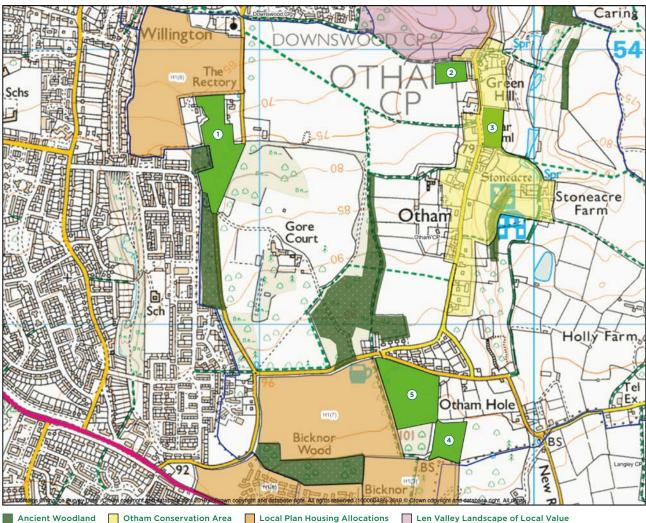
5. ENHANCING GREEN SPACE AND BIODIVERSITY VALUE

5.1 Context

Maidstone Borough Council's Analysis of Publicly Accessible Green Space in its Green and Blue Infrastructure Strategy (2016) reveals that the 5.860 residents of neighbouring Shepway South ward (2014) only have access to 7.7ha of natural space, which falls 30ha below the draft standard. Their analysis also highlights a deficiency in the amount of accessible play areas and allotments available to residents in the ward. Also identified is an 11ha deficiency in the amount of natural open space accessible to the 2,800 residents (2014) of the Downswood and Otham Ward and a 43ha deficiency in the neighbouring ward of Bearsted which has 8250 residents (2014). Residents of these

urban communities rely on Otham for access to natural green space and publicly accessible footpaths.

Otham has a network of footpaths and bridleways which have been used extensively since the eighteenth century to supplement the local roads and allow short cuts between the groups of houses and public buildings scattered over the parish. These also link the natural green spaces through which they travel which are used daily by residents of Otham, Downswood, Senacre, Langley, Parkwood and Bearsted for walking, running, dog walking and horse riding and are connected by footpaths to the conservation area. These natural green spaces and the ancient paths and hedgerows that link them provide a haven for wildlife alongside the seven ancient woodlands that lie within the parish.



GS2: Proposed Local Green Spaces

Propsed Local Green Spaces (1) Grassland between Woolley Road and Church Road and adjoining Glebe (2) Allotments (3) Village Green (4) Rumwood Cricket Club (5) Bearsted Fooball Club

A major theme of Maidstone Borough Council's 2016 Green and Blue Infrastructure Strategy is the importance of maintaining and improving valued open spaces, heritage and tree cover and creating well linked green spaces to serve new developments. Paragraph 4.81 states, 'access to nature on an everyday basis helps to secure quality of life for all. Provision of places to access nature is important for giving everyone the opportunity to take advantage of the benefits that nature provides. There is substantial evidence that demonstrates the value of green spaces and contact with nature for improving mental wellbeing and physical health. Natural England's recommended Accessible Natural Green Space Standard (ANGSt) which has been adopted by the Borough Council, recommends that people live within 300m of a 2ha natural green space. Although the natural environment of the countryside provides a resource for able-bodied people in rural areas, local, accessible natural green space should be available close to where people live for those less able.'

The existing, well used, natural green spaces in Otham, connected by footpaths, that sit adjacent to Senacre and to Downswood, are used as the accessible natural green spaces recommended by Natural England, but do not currently have a formal designation.

Otham also has some formal amenity green spaces and sports facilities which include: the village green with children's play area, Bearsted football club's ground at Honey Lane, Rumwood cricket ground and the allotments.

Paragraph 100 of the NPPF states that, 'The designation of land as Local Green Space through local and neighbourhood plans allows communities to identify and protect green areas of particular importance to them.' These designated Local Green Spaces are given the same protection as Green Belts. Through consultation with local residents, six sites in the village were identified as being of great local importance and of these, five have been deemed appropriate for designation as Local Green Spaces. As required in the NPPF, all are in close proximity to residents of Otham, Downswood or Senacre, are proved through consultation to be of special significance to local people and are local in character and not extensive tracts of land. Table 1 opposite sets out how each protected Local green Space meets the criteria of the NPPF.

Otham is home to Gore Court, an historic parkland and also seven areas of ancient woodland and veteran trees as identified in the Maidstone Local Plan. The areas of ancient woodland within or adjacent to the boundary of Otham are; Bicknor Wood, East Wood, Pigeon Bank, Puddlets Wood, West of Church Road and East of Woolley Road.

Bicknor Wood has come under pressure from the developments H1(6), H1(7) and H1(9) which surround it and the woodland East of Woolley Road is threatened by the H1(8) development.

Paragraph 175c of the NPPF states that, 'Development resulting in the loss or deterioration of irreplaceable habitats (such as ancient woodland and ancient or veteran trees) should be refused, unless there are wholly exceptional reasons and a suitable compensation strategy exists.

5.2 Local Evidence

100% of residents believe it is important to maintain and protect our existing green spaces. (2018)

96% of residents believe the village green is vital, important or nice to have. (2015) 72% of residents believe the allotments are vital, important or nice to have. (2015) 37% of residents believe the football club is vital, important or nice to have. (2015)

5.3 Aims

- To secure high quality green infrastructure in Otham through the designation of 'Local Green Spaces' that are special to the community, to protect them for current and future generations, not only those resident in Otham, but also for Downswood, Bearsted, Madginford, Senacre, Parkwood and Langley.
- Local Green Spaces will form part of a network of paths and open spaces

Local Green Space	Reasonably close proximity to the community	Demonstrably special	Local in character	
The grassland between Woolley Road and Church Road and the adjoining Glebe field	Adjoins existing housing in Woolley Road, in the Senacre area of urban Maidstone and H1(8), a proposed development of 440 dwellings	Includes local, informal footpaths used extensively for recreation by both pedestrians and horse riders. Includes a veteran oak tree covered by a TPO and a veteran beech tree. The southern field has been used in the past for football training as an unofficial playing field. It supports a large slow-worm population. Daily walkers on the site explained in a 2018 survey that, 'without it we should be lost' and that, 'dog walking here is my therapy'	southern field, they provide a place where	
The allotments	In Green Hill, the settlement at the northern end of the village centre	The field was set up in 1590 as a charitable trust, The Hendley Charity, and the income raised from the allotment rents is still donated today to a charity supporting homeless people in Maidstone. The 25 plots are used by both Otham residents and those from the surrounding area	Very close to the centre of the village, at the edge of the conservation area, with views over the Len Valley	
The village green	At the heart of the village, within the conservation area	Owned by the Parish Council having been gifted to the village in 1919 as a memorial to those killed in WW1. It is the site of the village war memorial and the Otham village sign. It includes public seating, a children's playground and football goal. Used by the local preschool children. It is the location of the annual village fete	Focal point for the village in the heart of the conservation area. Provides the setting for a number of listed buildings and has important views over the Len valley and the North Downs	
Rumwood Cricket Club	Adjoins H1(9), the approved Monchelsea Park development of 335 dwellings	Founded over 120 years ago by local landowners for their workers, the club is now held in trust as a community club, used by residents of Otham, surrounding villages and Maidstone. Also used as Loose Cricket Club's ground. Outfields are used by Bearstee Football Club when not in use for cricket, so the land is in use all year	Popular and well used village amenity. Provides a vital green space to prevent the coalescence of Otham with urban Maidstone following the completion of the Sutton Road developments designated in the Maidstone Local Plan. Adjacent to Bearsted Football Club	
The land used by Bearsted Football Club	Adjoins Honey Lane and the Three Tees housing	Land has been leased to Bearsted Football Club since 1998, a club with 20 teams drawn from the local community. Site has 2 stands with seating, flood lights and changing rooms. Approximately 60 supporters attend each match	Popular and well used village amenity. Provides a vital green space to prevent the coalescence of Otham with urban Maidstone following the completion of H1(7) Bicknor Wood development and the other Sutton Road developments designated in the Maidstone Local Plan. Adjacent to Rumwood Cricket Club	
enabling safe pedestrian movement			the construction of an additional 1,000	

Table 1 – Local Green Space Assessment

enabling safe pedestrian movement within Otham, between the new housing developments designated in Maidstone's Local Plan and into Otham from surrounding urban areas.

- To ensure that Otham remains a green oasis in urban Maidstone, providing opportunities for walking and physical activity and generally adding to the quality of life of people throughout the borough.
- To ensure that the seven areas of ancient woodland are protected from development.
- To ensure that despite the massive increase in Otham's population through

the construction of an additional 1,000 dwellings in the parish (as designated in Maidstone's Local Plan), Otham remains an attractive place to live and spend leisure time by maintaining green spaces of value to the community.

- To retain trees of significant amenity value.
- To preserve ancient woodland, veteran trees, ancient wood-pasture and historic parkland from any further pressures of erosion and damage to natural habitat from development and any other activities.
- To seek to secure appropriate management for these natural assets.

5.4 Policies

- GS1: Development should be sympathetic and maintain a sense of openness with protection of views. Any possible development around or within these Green Spaces should respect the aims of our NP.
- GS2: The following sites will be designated as Local Green Spaces:
 - Grassland situated between Woolley Road, Senacre and Church Road, Otham and The Glebe field situated to its north.
 - 2. Allotments, Greenhill, Otham.
 - 3. Village Green, Otham Street, Otham.
 - 4. Cricket Ground (Rumwood Cricket Club), Otham Hole.
 - 5. Football Pitches (Bearsted Football Club), south of Honey Lane, Otham Hole.

The Local Green Spaces are shown on Map GS2 on page 19, and on detailed maps at Appendix 1 to this Plan.

- GS3: The trees that lie within the site of Bearsted Football Club, which is a designated Local Green Space, will be maintained and preserved as a wildlife habitat and to protect the amenity of neighbouring residents.
- GS4: Ancient woodlands, veteran trees and trees of significant amenity value will be protected from development. A zone of 15m surrounding each area of ancient woodland will be retained as open space and must remain undeveloped. No damaging activity will be undertaken in this zone other than farming. The historic parkland of



The protected veteran oak tree in the centre of The Glebe field.

Gore Court should receive the same consideration as other forms of ancient woodland.

GS5: Proposals from land owners to set aside land for new, native woodland to assist with carbon reduction will be supported.

The description of, and justification for the Green Spaces is given in Appendix 1.



Bearsted Football Club

6. PROTECTING THE COUNTRYSIDE

6.1 Context

As noted in chapter 4: Heritage, conservation and landscape protection, Otham is an important historical and rural asset on the edge of Maidstone. representing the transition from an urban to a rural environment. However, the housing developments allocated within the Maidstone Borough Local Plan 2017 have occupied or will occupy much of the green space around and within Otham, threatening those characteristics. The Maidstone Borough Local Plan recognises the risk from development of important assets of this nature and addresses it within Policy SS1 Maidstone Borough Spatial Strategy:

'In other locations, protection will be given to the rural character of the borough avoiding coalescence between settlements, including Maidstone and surrounding villages, and Maidstone and the Medway Gap/Medway Towns conurbation.'

Furthermore, the Maidstone Borough Council Otham Conservation Area Assessment of 27 February 2009 places great weight on the importance of the surrounding green and agricultural spaces to the character and integrity of the Conservation Area. This in the context of both maintaining and enhancing its rural character and also preserving the views from and within it:

'Increasing density significantly within the Conservation Area or in areas which provide its characteristic views is to be strongly discouraged whenever possible. This is supported by the Maidstone Borough-Wide Local Plan regarding development in the countryside, in which Otham is not identified as a settlement in which development would be encouraged.'

However, the developments to the south and west of the village have significantly reduced the green space around it and have already impacted that rural character so prized within the Conservation Area Assessment. This is also at the root of many of the comments made by local residents and by those surveyed whilst using some of the allocated Local Green Spaces about the need to control any further development very carefully.

6.2 Local Evidence

100% of residents believe it is important to maintain and protect our existing green spaces. (2018)

67% of residents believe that farming in Otham is important as it defines the rural character. (2015)

68% of residents believe no further housing is needed in Otham. (2015)


6.3 Aims

To ensure that further developments not already identified in the Maidstone Local Plan do not result in the coalescence of the village of Otham with the Maidstone urban areas of Downswood, Bearsted, Senacre and Parkwood or the villages of Langley and Leeds.

6.4 Policies

Policy PC1

Development proposals within the countryside in the Plan area which would lead to significant adverse impacts upon the rural character and amenity of the area will not be supported. Proposals will be assessed to ensure that the character and integrity of the Otham Conservation Area, including views both from and within it, are safeguarded. Proposals will also be assessed to ensure that land and sites, including heritage and environmental assets, which are protected by other policy designations in this Plan and in the adopted **Maidstone Borough Local Plan are** appropriately safeguarded from the potential impacts arising from new development.



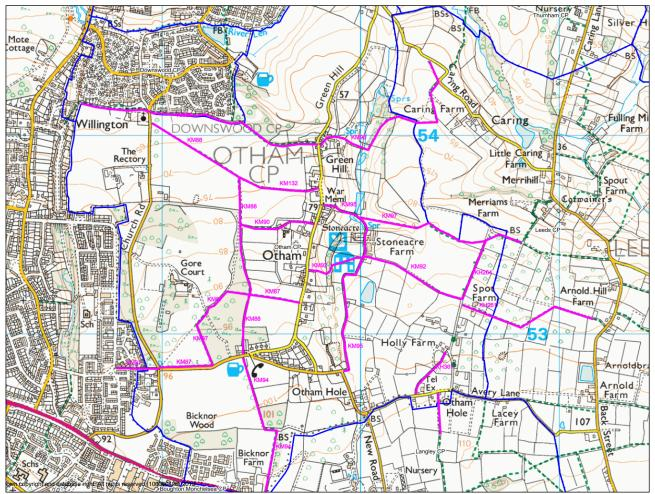
7. PROMOTING ACTIVE AND SUSTAINABLE TRAVEL

7.1 Context

Otham Parish benefits from a network of Public Rights of Way (PROW) in the form of public footpaths and bridleways that serve multiple purposes. PROW that run through the parish include KM 86, 87, 88, 92, 94, 95 (Bridle way), 96, 97, 132. In addition, one end of KM80 and KB37 are at the parish boundary. Heritage Walks have been written that provide the opportunity to understand and protect the historical and geographical context of Otham and the importance of the parish, whilst using the network of PROW. The definitive map and statement are held at Invicta House, County Hall, Maidstone.

The footpaths and bridleways provide the opportunity for local residents and visitors to enjoy the countryside and wildlife and exercise themselves, their dogs and their horses. They also provide links between different communities, to transport networks, to retail outlets and community facilities such that access to these can be obtained without generating road traffic. KM94 that runs outside the western boundary of the football grounds (Green Space GS4) represents an increasingly important link between the housing developments within the village and the retail operations and school across the Sutton Road

All of the above is entirely consistent with The National Planning Policy Framework (NPPF) Paragraph 91 which states: 'planning policies and decisions should aim to achieve healthy, inclusive and safe places which enable and support healthy lifestyles, especially where this would address identified local health and wellbeing needs – for example through the provision of safe and accessible green infrastructure, sports facilities, local shops, access to healthier food, allotments and layouts that encourage walking and cycling.'



ST1: Public rights of way

It is also entirely consistent with Kent County Council's Rights of Way Improvement Plan adopted on 15 December 2018 and the vision of which is:

'To provide a high quality, well-maintained Public Rights of Way network, that is well used and enjoyed. The use of the network will support the Kent economy, encourage active lifestyles and sustainable travel choices that support health and wellbeing, and contribute to making Kent a great place to live, work and visit.'

In the survey of residents of Otham in 2015 48% of residents indicated they used the paths and bridleways 11 or more times per month with 21% using them more than 20 times.

A number of the roads around Otham have become increasingly busy associated with the increased number of houses in South Maidstone and their use by commuters avoiding the congested links between the Sutton Road and the M20. Since these roads are narrow and do not have pavements, the footpaths provide a much safer option for pedestrians.

In The Maidstone Borough Local Plan, the Borough Council have expressed a desire to bring about a modal shift in transport. This is defined as replacing a saturated means of transport with another to make the first less congested. In that context private car use is regarded as the saturated means and the replacement would be to bus, cycle or foot.



View across the village green

It is possible to get into Maidstone town centre using cycle ways from the northern edge of Otham parish but there are no recognised safe cycle routes that can connect the main residential areas to these cycle ways.

As at the beginning of 2019 none of the new developments wholly or partially within Otham Parish that have been completed have included areas specifically for bus routes and bus stops hence most of the new residents who wish to use buses need to walk significant distances to find a bus stop.

7.2 Local Evidence

80% of residents walk through the village. (2015)

21% of residents walk through the village with children. (2015)

30% of residents cycle through the village. (2015)

87% of residents use public footpaths and bridleways at least once a month. (2015)

48% of residents use public footpaths more than 10 times per month. (2015)

48% of residents have used the Len Valley walk. (2015)

78% of residents support the construction of wheelchair-friendly footpaths. (2018)

7.3 Aims

- To ensure the availability of a high quality, appropriately maintained network of paths, bridleways and cycle ways that is well used, provides opportunities for exercise, leisure and open-air recreation and serves to reduce the amount of road traffic via links:
 - between housing developments and the public transport network, to encourage the wider use of sustainable transport in support of sustainable development.
 - between housing developments.
 - between housing developments and local retail operations that allow residents to walk or cycle to these rather than drive to them.
 - between developments and local amenities.

- To ensure new developments provide easy and convenient access to bus services.
- To develop and maintain connections with Public Rights of Way (PROW) external to the parish to encourage residents of other parts of Maidstone Borough to enjoy the health benefits of being in the countryside, to support Otham's vision to be a green oasis for Maidstone and to provide links between green spaces both within and outside Otham Parish.
- To develop and maintain cycle routes across the parish that connect with those into Maidstone town Centre.

7.4 Policies

- ST1: Improvements to the quality, maintenance and accessibility for all users, including those with wheelchairs and pushchairs, of the existing Public Rights of Way in the Parish will be sought where they provide commuting routes or access to local schools, retail and medical facilities or to bus stops. In association with the Borough and County Councils, the Parish Council will look to develop a Parish-wide cycle and footway strategy and to provide new, safer routes between residential areas and improved connectivity to local facilities.
- ST2: All developments should include proposals which enhance the attractiveness of walking and cycling, carefully considering potential desire lines of new residents for leisure purposes as well as to access local services and bus routes.
- ST3: Subject to other considerations within the plan, development adjacent to public footpaths, which are shown on Map ST1, should not adversely affect their amenity as a leisure facility, cause undue harm to the views of the North Downs or have an adverse impact on the Heritage Trails identified on Maps 1 and 2 in Appendix 3.

8. MANAGING THE BUILT ENVIRONMENT

8.1 Context

As noted in Chapter 2 'About Otham Parish' implementation of the Maidstone Borough Local Plan adopted in October 2017 will add approximately 1000 new dwellings to a parish which previously contained under 200. This represents a massive 500% increase over approximately 10 years which threatens its significant heritage and rural nature.



Church Road

This weight of new development continues to prompt local residents to express concerns about the ability of the local road network to cope with the anticipated additional traffic associated with these developments and the resulting pressures on other local services.

The Parish Council conducted a public consultation in February and March 2018 to secure views from local residents regarding the principal objectives of the Otham Neighbourhood Plan. 81% of respondents indicated they wanted no further major housing development beyond that already identified.

Paragraph 4.1 of the 2016 MBC Green and Blue Infrastructure Strategy states that 'Maidstone's towns and villages are shaped and made distinctive by the local landscape. The overall settlement pattern across the borough's countryside is characterised by a large number of small villages surrounding a handful of larger, more substantial settlements. It is *important these settlements retain their individual identities, as there can be a delicate balance between settlement proximity and separation.*' The people of Otham overwhelmingly wish for Otham to remain a small village, retaining its identity as a rural village separate from the larger settlements of urban Maidstone, Bearsted, Downswood and the villages of Langley and Leeds.

Otham is a dark village, with only 4 street lights in White Horse Lane. In the 2015 village survey, 81% of residents were satisfied with dark lanes and stated that further lighting is not required, commenting that, "Part of the pleasure of living in a rural community is the lack of light pollution" and, "lighting is not needed as it's intrusive to wildlife and destroys the rural atmosphere."

Paragraph 4.85 of Maidstone Borough Council's 2016 Green and Blue Infrastructure Strategy states that, 'Careful consideration is required through the planning process to ensure that increased light pollution from urban expansion does not impact on the biodiversity of local green and blue infrastructure. Adverse effects can potentially include causing migratory birds to collide with lit buildings, false dawns which disrupt bird behaviour, moth deaths, and the disruption of tree and plant biological mechanisms that are controlled by day length.'

Paragraph 125 of the NPPF states that 'Design policies should be developed with local communities so they reflect local aspirations, and are grounded in an understanding and evaluation of each area's defining characteristics.' The people of Otham value their dark lanes and lack of light pollution. The large housing developments H1(6), H1(7), H1(8) and H1(9) will all include lighting schemes in line with Maidstone Local Plan Policy DM8, but against the proven wishes of local people.

8.2 Local Evidence

81% of residents believe no further housing is needed in Otham. (2018)

93% of residents feel that it is important that building style be included in the ONP. (2018)

59% of residents feel that the current level of street lighting i.e. dark lanes is adequate. (2015)

8.3 Aims

In order both to protect and preserve the ancient core of Otham village and the wider parish and to meet the parish's aspiration of remaining a rural village forming part of a 'Green Corridor' that stretches eastwards from urban Maidstone, the Otham Neighbourhood Plan encourages and defines a sensitive and selective approach to any future development. In practice this will mean small-scale infill development on what may be described as 'Windfall Sites', or they might for example comprise previously developed sites that have become available.

In keeping with the vision and aims of this plan which take account of the overwhelming view expressed by parish residents in the planning survey, March 2018, any proposal for further large scale developments in Otham parish will be resisted in order to retain its rural and historic character and to prevent coalescence of settlements.



In line with the central theme of the NPPF, any new development will be sustainable by retaining and supporting our agricultural industry, supporting health and wellbeing and protecting and enhancing the natural environment by supporting biodiversity, minimising pollution and mitigating and adapting to climate change.

8.4 Policies

BE1: Development Proposals

Development will be supported subject to the following criteria:

- It does not displace an active use such as agricultural industry, the storage of agricultural machinery, employment, including agricultural employment, leisure or community facilities.
- Development is located on sites that encourage easy access to facilities through walking, cycling and public transport to promote health and wellbeing. Within larger developments, the design promotes walking within the site to discourage reliance on vehicle use for short journeys.
- It does not result in significant harm to the surrounding landscape or the setting of heritage assets most especially any listed building or the Conservation Area and its setting unless public benefit outweighs harm to the significance of heritage assets.
- Any existing hedgerows are retained and strengthened. Damaged or removed hedgerows are replaced with plants of such a size and species and in such positions to mitigate the loss or damage. Existing roadside hedges are reinforced with appropriate species. Openings and boundary treatments reflect local landscape character.
- Where required, the development takes account of the requirements contained in the flood risk and water management strategies published by the Environment Agency.

The Coppice



Bicknor Wood Development

BE2: Building Design

Design proposals should:

- Where practical, include the use of locally sourced materials to reflect the area's character.
- Provide good quality internal and external environments for their users, promoting health and wellbeing. This includes the building itself through high construction standards, ventilation and appropriate measures to prevent overheating.
- Demonstrate careful planning of aspect and orientation to allow for solar gain for heating, natural lighting and shading.
- Ensure that buildings relate positively to the private, shared and public spaces around them, contributing to social interaction and inclusion.
- Embrace new technologies so that new buildings have a long lifespan. This could include low carbon heating and energy efficiency measures, high construction standards, smart technologies and modern methods of construction.

BE3: Encouraging Sustainable Development Development proposals should:

- Demonstrate, where practical, that buildings are designed to minimise the amount of energy they need and the amount of waste they produce, including the management of grey water and measures to reuse heat and water.
- Where practical and viable, incorporate the following sustainable measures in new buildings:
 - Easy recycling facilities within the home and on the development
 - Smart control systems that can be controlled remotely and promote energy efficiency
 - Water efficient devices built in as standard
 - Water storage in gardens
 - Grey water recycling
 - Space for composting and allotments in communities
 - EV charging points
 - Solar PV

49

- Low carbon heating systems



White Horse Lane

- Provide ecosystem services. This includes:
 - SUDS
 - Air quality
 - Carbon sequestration
 - Biodiversity improvement networks and corridors.
 - Green planting

BE4: Lighting

Lighting associated with new housing developments, recreation and leisure or road safety and traffic calming, if demonstrated to be essential, should:

- Minimise light pollution
- Minimise energy usage
- Limit harm to local residents
- Protect biodiversity
- Minimise the visual impact on the rural character of the area
- Minimise the visual impact on historic buildings

Non-essential street lighting will not be supported.

9. COMMUNITY AND LEISURE

9.1 Context

Otham's Village Hall, originally known as Institute Hall, was built in 1895 as the Men's Institute, later becoming the Women's Institute, serving a community of 335 residents (1901 census). Its current use by the local community of 523 residents (2011 census) is limited, due to its small interior dimensions, its location on a narrow country lane with no off road parking and the absence of any outside space. However, a small pre-school operates in the hall, Parish Council meetings are held there and the hall is used as a polling station and by the community during the summer fete and on Remembrance Sunday, so it currently serves the needs of the residents of the 204 homes in Otham.

However, housing allocations in the adopted Maidstone Local Plan will see the construction of over 1000 new homes in Otham over the next few years. This 500% increase in the population of the village means that the social and leisure needs of the community cannot be met by the existing Village Hall.



Village Hall

In a large scale village questionnaire undertaken in 2015, 47% of responders said that the existing village hall is vital or important and an equal number felt it was nice to have. However, many responses mentioned a new community centre with parking, incorporating a farm shop, a tea room or bar as being a desirable additional amenity and expressed a desire for somewhere in the village for meetings, gatherings and fitness clubs. In a further community Neighbourhood Questionnaire in 2018, 56% of responses favoured the construction of a new community centre.



51

Otham Village Fete



Otham annual litter pick

9.2 Local Evidence

94% of residents believe a village hall is vital, important or nice to have. (2015) 73% of residents believe that villagebased clubs and societies are vital, important or nice to have. (2015)

56% of residents support the construction of a new village hall. (2018)

9.3 Aims

To create a new, larger, multi-use village hall for the local community that will cater for current and new social groups and activities. It will be flexible enough to support existing social activities and space for new ones. This may include a larger multi-use hall, kitchen, WCs, bar and associated parking. It will cater for new indoor sports activities, private hire, community events, social clubs and village meetings, creating a new social hub of the enlarged village which the present village hall, with its lack of size, outside facilities and parking constraints, does not allow. The design and size will respect its surroundings and be future proofed with close regard for the increasing population of the village.

A survey of community need for a new village hall is underway to determine the necessity of a new hall and to find a suitable location in the parish. Some financial contributions have already been allocated via Section 106 agreements. The project is supported by both the Parish Council and the Village Hall Committee.

9.4 Policies

- CL1: The development of a new village hall in the Plan area will be supported, where proposals meet all of the following criteria:
 - 1. The site provides good accessibility to the whole of the village of Otham, particularly by means of convenient walking and cycling routes, with the agreement and support of the Local Highway Authority.
 - 2. The impact of the proposed development upon surrounding amenities can be satisfactorily mitigated through the siting and design of the building, access arrangements, car parking and landscaping.
 - 3. The design of the building and materials should reflect the local vernacular and seek to enhance the village character, particularly in respect of views to/from the countryside and the Conservation Area.

APPENDIX 1 DESCRIPTION OF AND JUSTIFICATION FOR LOCAL GREEN SPACES

1 The grassland between Woolley Road and Church Road and the adjoining Glebe field (3.9 Ha)

OS Grid Ref. TQ78846 53552 and TQ78852 53751



The green space that sits between Woolley Road in Senacre, Shepway and Church Road in Otham covers an area of 3.9 hectares and is made up of two adjacent fields; The Glebe, at the northern end, owned by The Canterbury

Diocesan Board of Finance Ltd, which covers 1.7 hectares, and a field owned by Gore Court (2008) Ltd, which covers 2.2 hectares at the southern end of the site. There is no physical boundary between the two sites. The site is directly adjacent to existing and proposed large urban communities, namely Senacre to the west and the proposed 440 homes to be built at site H1(8) to the north and west.



Southern Field

It is in close proximity to the existing community of Downswood, 300m to the north and the new developments H1(5), H1(6), H1(7) and H1(9) which are between 600m and 1300m to the south.

The southern field is bordered to the south and west by two parcels of ancient woodland, and can be directly accessed from Woolley Road and the residents of Senacre, part of the Shepway South Ward of urban Maidstone. Church Road, opposite Gore Court, a 15th century Grade II* listed manor house, forms the eastern boundary. A farm gate provides access onto Church Road. This field is an occasionally mowed, informal, grassed meadow which contains a large, veteran beech tree. It is covered by well worn, grassy paths which follow a circular route around the field



Sapling Oaks in the Glebe



GF1: Existing access points into The Glebe and existing paths

and also cross into the lower lying, northern part of the site, known as The Glebe.

The Glebe field, adjacent to Otham's 15th century, Grade II listed Rectory, is dominated by a large, veteran oak tree at its centre, which is at least 600 years old and is covered by a Tree Preservation Order. Saplings scatter the site and a copse of trees grow on the foundations of stables that once stood here. This untended, wildflower meadowland also has worn, grassy paths which stretch from the northern boundary to the southern field mentioned above.

Site surveys revealed that the whole site has been used on a daily basis by residents of Senacre, Otham, Downswood and Maidstone for over 45 years for dog walking, walking to work, riding horses and for leisure. Their statements (Appendix 2) reveal that they highly value the fields as a safe, natural, open space to walk their dogs which is close to their homes yet feels part of the countryside due to the density of trees, the sense of space, its tranquillity and the abundance of rich wildlife and wild flowers and view it as an essential community asset.

The site's biodiversity value is highlighted in Maidstone's 2013 Landscape Character Assessment of Gore Court, which forms the eastern border of the site, which noted that 'the grassland areas and field boundaries may have the potential to support reptile species including slow worm and viviparous lizard. Broad-leaved and ancient woodland blocks may provide suitable habitat for protected mammals such as, badgers, dormice, bats and nesting birds. Woodland edge habitats may also support notable invertebrates as well as reptiles.'

2 The Allotments (0.8 Ha) OS Grid Ref. TQ79708 53919



The allotments are situated at Greenhill in Otham. They are approached from Otham Street at Greenhill by a single track, which is about 100 feet in length. Hedgerows and fencing border the allotments. Thomas Hendley

originally gave the

allotment field in Otham within a charitable trust - The Hendley Charity - in 1590.

The field was to be rented out and the income raised was to be used for the relief of poverty in Otham village.

The monies raised were mainly used to buy coal for poor people in the winter.

Some years back the trustees applied to extend the area covered to Maidstone and surrounding districts, as there was not the same need to give to the poor of Otham.

Since then the funds have been donated mainly to a charity called Homeless Care.

The field has always been rented as allotments or ' kitchen Gardens' as far as records go back. There is a record of a Trustee meeting held in 1876 when two tenants were asked to leave. Trustee meetings continue to be held on an



Allotments

annual basis. A representative from the Parish Council attends the annual meetings.

Currently about twenty-five people grow produce on the allotments. Thus the allotments are well used and maintained.

There is no water supply to the allotments, which rely on gathered rainwater.

Bonfires are strictly controlled and only allowed in November.

Residents from Otham and the surrounding area use the allotments. Currently there are:

3 residents from Otham

14 residents from Senacre

- 1 resident from Parkwood
- 4 residents from Madginford
- 1 resident from Downswood
- 2 residents from Maidstone

55

Maidstone Borough Council's analysis of publicly accessible green space against open space standards by ward 2014 confirms that Parkwood Ward (population7040) and Shepway South Ward (population 5860) have no allotments. Shepway North Ward (population 9030) has insufficient allotment space (deficiency/ha-1.48).

The Otham Parish Council Neighbourhood Plan Questionnaire Summary revealed that 36% of residents said allotments were 'nice to have', 23% said 'important' and 13% 'vital'. (See Consultation Statement.)

The allotments are an important and much appreciated amenity in Otham, used by residents from surrounding areas. Furthermore the charitable contribution made by the allotments to the homeless in Maidstone contributes to the importance of the allotments and the need to preserve the allotments as a Local Open Green Space.

3 The Village Green OS Grid Ref. TQ 79845 53721



The Green is situated in Otham Street at the junction with Stoneacre Lane, 1.5km south of the Ashford Road (A20). In size it is c.80m east to west and 160m north to south, an area of 1.28 hectares. It is registered and

protected under the Commons Registration Act of 1965.and lies within the Otham conservation area. The land was given to the village in 1919 by Alfred Johnson of Gore Court and James Rayner Betts of Greenhill as a war memorial to be retained in perpetuity.

The Green is bounded to the west by Otham Street and to the south by Stoneacre Lane. The northern boundary is a wire fence and line of small trees, mainly blackthorn, while to the east a similar fence to allows the important views to the east to be seen. Access to the Green is from anywhere on the western and southern boundaries.

The Green consists of a flat grassy area which is regularly maintained. There are clumps of deciduous trees in the southeast and northwest corners which were planted in 1973



The Village Green

and 1974 in order to enhance the appearance and to frame the views from the Green to the North Downs. In the southwest corner is the most important feature, the War Memorial commemorating those who gave their lives in the First and Second World Wars; adjoining this is a small children's playground.

The Green is used regularly as a recreation area, a place to walk, to exercise dogs or just to kick a ball for which purpose there is a single goal post. It is important to the playschool who lease the Village Institute Hall 100m south of the Green. However, the most important event which takes place is the annual village fete which draws in not only the present villagers but also those who have moved to the surrounding areas on the edge of Maidstone, allowing a grand reunion. Not least, it is a place to sit, to admire the views and to relax.

In the the Otham Conservation Area Appraisal approved by the Maidstone Borough Council in 2009, the Green is referred to as an 'important civic area'. The Open Spaces Quality Audit commissioned by MBC, produced by Val Hyland, Irene Seijo and Sharon Bayne in April 2015, awarded the Green 71% (good) for accessibility and 80% (good) for quality. A survey by Otham Parish Council in 2015 found that 97% of responders thought that the Green and play area were considered to be an important part of village life, while a further survey in 2018, concluded that 95% of those replying thought that it was important to protect existing green spaces and 86% thought it was important to maintain existing views.



Cricket pitch

4 Rumwood Cricket Club (1.5 Ha) OS Grid Ref. TQ79688 52582



The Rumwood Cricket Club (RCC) is situated along the southerly border of the Parish with Rumwood Court and Bicknor Farm and a short distance from the A274 'Sutton Road'. The ground which measures approximately 130

metres by 120 metres is framed by Belts Wood and Bearsted Football club to its western side and fields to the east and north.

The club has been in continuous existence for approximately 120 years providing the local community with an important sporting and social amenity. The original RCC was founded and run by the owners of Rumwood Court for the benefit of its staff. Local villagers were subsequently invited to play alongside and against Rumwood staff.

Today the club is held in Trust as a 'Community and Sports Club' with four Trustees overseeing the running and management of the club. The Groundsman annually prepares and keeps two wickets which are in active use from the third week in April to the middle of September. From the middle of September to middle of April annually the outfields are made available to two football teams of 8-9 year olds from the neighbouring Bearsted FC. RCC represents an important 'all year round' social asset not only to residents of Otham but to the wider communities of Maidstone, Loose and Bearsted. Loose Cricket Club has been using the ground for all 11 of its home games since it lost use of its 'King Edward VII' ground. In addition, RCC plays its 8 home games at the ground.

Two teams involving some some 45-50 boys and girls aged between 8 and 9 from Bearsted FC make use of the outfield areas for training and local games for some 7 months of the year with approximately 40 adults in attendance.

The ground is clearly in high social demand representing a most significant amenity of value to local residents as well as visitors from Maidstone, Loose and Bearsted. It is also a most important 'Local Open Space' with wonderful views towards the Downs to the North.

Protecting this area for recreational purposes is consistent with NPPF paragraph 100 and also with Policy DM19 'Publicly accessible open space and recreation' within the Maidstone Borough Local Plan.

5 The Football Grounds (4 Ha) OS Grid Ref. TQ79564 52733



The Bearsted Football Club currently occupies this area which is accessed from White Horse Lane but sits to the south of Honey Lane, covering 4 hectares. A north-south track runs along its western boundary allowing for the

parking of 150 vehicles on site and pedestrians are able to follow this track to reach Sutton Road. Belts Wood sits at the southern end of the site. The two fields that directly border the west and south of the site have been allocated for housing in the Maidstone Local Plan, sites H1(7) and H1(9), totalling 585 new dwellings. The site borders Rumwood Cricket ground to the south east.

The land is leased to Bearsted Football Club who are a non-professional football club established in 1895. They have played in Otham since 1998 and have recently secured a new 20-year lease. The site has 2 stands with seating, flood lights, hard standing and changing rooms. The club has 20 teams and the players are drawn from the local community and range from under 5's to adults who play in the Kent League. The average attendance at league matches is 60 supporters.

Having Local Green Space status will allow Bearsted Football Club to remain a part of Otham, supporting physical activity for the community of Otham and surrounding areas and also providing an important habitat for wildlife, consistent with NPPF paragraph 100 and Local Plan Policy DM19.



Bearsted Football Club

APPENDIX 2 WALKER SURVEY

Survey of Church Road/Woolley Road/Glebe

Date	How often do you use this space?	For how long have you used this space?	Why do you use this space and what is its value to you? What makes it special?	Which other spaces do you use in Otham? Why?	Postcode
1100hrs 05/05/18	2 times per day, 7 days per week	7 years	45 minute dog walking route - without it we should be lost. It's safe	None – live in Senacre so this is the nearest	ME15 8SS
0715hrs 02/06/18	(2 people) Daily	30+ years	Convenient, adders, slow worms, kestrels, meeting place	Route: Alley, Whitehorse Lane, field by horses, concrete paths, Lens Cottage and Madam Taylor's, Green, big field plus Glebe in the past	ME15 8XD
0730hrs 02/06/18	Daily	6 years	Wildlife, great open space	n/a	ME15 8QC
0730hrs 02/06/18	Daily	45 years	Open space, wildlife, pheasants, kestrels, flora and fauna	Otham Route	ME15 8QE
0755hrs 02/06/18	Daily	45 years (6 with dog)	Nice for dog walk, lovely open space	n/a	ME15 8QA
0830hrs 02/06/18	Every two weeks	8 years	Safe pedestrian route from Gore Court Road to Downswood/Bearsted	Otham footpaths and green spaces	ME15 8RE
1715hrs 02/06/18	Daily	8 years	Dog off lead, great walks even in winter, wildlife	The Glebe in winter - less overgrown	ME15 8HL
1720hrs 02/06/18	Twice daily (am and pm)	18 months	Best short cut ever, peaceful, safe, off-road walk to work and back. (Downswood to Parkwood)	Field opposite church	ME15 8XN
1730hrs 02/06/18	Twice daily (am and pm)	2 years	Dog walking here is my therapy - as a carer for ill father, couldn't cope without it	The Glebe + opposite the church	ME15 8SS
16 June 2018	Often	9 years	Walks	-	ME15 8UP
	Often	_	Dog walks	-	ME15 8LL
	Often	22+ years	Walks	-	ME15 8RL
	Often	24+ years	Walks	-	TN29 9HL
	Often	48 years	Walks	-	ME15 8UN
	Often	38 years	Walks	Many	ME15 8RX
	3 days/week	25 years	Dog walking	All	ME15 8RG
	Often	25+ years	Dog walking	All	ME15 8RG
	Frequently	20+ years	Walking	All of them	ME15 8RX
	Frequently	22 years	Walking	All of them	ME17 3NE
	Lots	30+ years	Exercise, relaxation, walking	All	ME15 8RF
	Regular	43 years	Dog walking	All	ME15 8HE
	Every week day	3 years	Take my son to school at Langley Park	All	ME15 8RG
	Regular	3 years	Dog walking	All	ME15 8RF
	Regular	2 years	Dog walking	All	ME15 8RF
	Regularly	6 months	walking	Walking along the River Len/using footpaths to reach Leeds Village	ME15 8TN

APPENDIX 3 HERITAGE TRAILS

HERITAGE TRAIL 1

This is a circular walk from the Church east to the Green and then leading south past Stoneacre to Honey Lane and returning via Otham Street and East Wood to the Church.

Heritage links

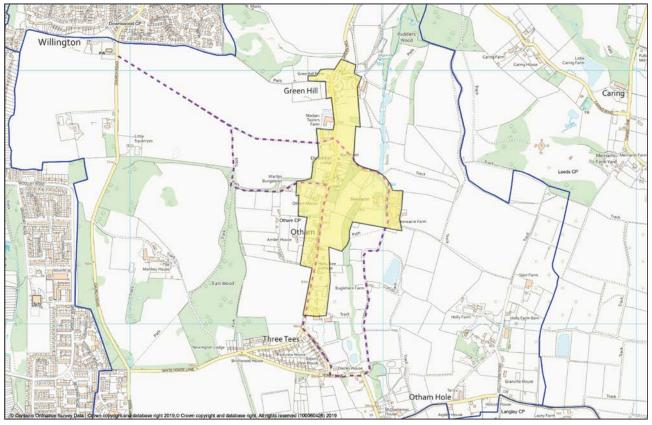
The walk links St Nicholas Church to Madam Taylor's (the manor house) which lies on the western edge of the Green. This land was donated by the Mr Alfred Johnson of Gore Court and Mr james Rayner Betts of Greenhill to commemorate those who died in the service of their country during the First World War. From the Green with its group of listed buildings, the village hall and the former school, the trail continues past Stoneacre, a National Trust property, south along Rooks Lane which forms the eastern side of the medieval ragstone quarry, to Honey Lane where a further cluster of listed buildings is to be found. These are all situated near the area known as Otham Hole, an early sink hole, and include Buglehorn Cottages, Thatched Cottage and Whitehorse Cottage, formerly an inn. The trail continues west to Three Tees a

triangle of mid-twentieth homes, mainly bungalow, and from there to Otham Street. This forms the main north to south road through the village, linking Three Tees to the Green. This part of the trail passes Forge Cottage, Synyards (a wealden hall house) and Swallows (another forge in earlier times). Leading west to East Wood, the walk enters ancient woodland with some fine sweet chestnuts and picks up a roadway leading north to rejoin the walk back to the Church. The roadway was constructed during the Second World War by the army to serve a camp whose building foundations are still apparent.

Views from the trail

There are extensive views of the North Downs during the first part of the walk as well as from the Green where there are views east towards Leeds. Glimpses of the valley which was created by the medieval ragstone quarry are seen during the middle section of the walk with further views of the North Downs towards the final section.

Heritage Trail No. 1 may be extended by turning eastwards at Stoneacre and following the footpath towards Leeds as far as the bridle way leading south to become Holly Farm Road



Heritage Trail 1

and eventually joining Avery Lane. Continuing westwards the walk joins Honey Lane at Otham Hole and the main part of the trail.

The walk from Holly Farm Road to Otham Hole passes several fine listed timber framed houses which include Bishops, another Wealden hall house.

The North Downs are clearly visible between Stoneacre and Holly Farm road.

A Circular Walk from St Nicholas Church, Otham – 2.7 miles

- From Otham Church, take the footpath (KM 88) directly opposite the lychgate.
- 2. Follow the path across the large field. Note the lovely views of the North Downs to your left and look back over your shoulder at views of the Church. In this field you may see buzzards or hear skylarks in season.



- Ignore the footpath going off to the right and continue up a slight incline to the gate. Go through and walk the short distance to the road past pretty houses on the left, formerly farm buildings.
- 4. Cross the road on to the Green. Walk diagonally south east (right) across the Green. If you have time, walk up to the war memorial and the unusual village sign and look again at the view across the Green to the North Downs.

5. The village sign was erected for the centenary of the parish council. The plaque reads 'Otham Parish Council 1894-1994 the tools that shaped our village'. The tools include a mallet, a mattock, a hop-dog, an auger, an adze and a thatcher's knife.



- 6. Join the metalled road signposted to Stoneacre and walk down the short steep hill, looking across the valley and sheep field.
- At the bottom, pause to look at the old fishponds on the left and right, home to much wildlife. You can take the small bridge if the stream is flowing over the road.





8. Walk up the short steep hill and look at Stoneacre on the right, a 15th Century Yeoman's Hall House. This small but beautiful National Trust property is open to the public from March to September on Saturdays and Bank Holidays from 11-5.30pm. Recently, a fabulous new tearoom has been opened which is also open on other days. Check availability at eventsatstoneacre@gmail.com

- 9. Continue up the hill past farm buildings, a path and a house on the left. Continue as the metalled road gives way to a bridleway. There are usually ponies in the fields on the right.
- **10.** Continue on the bridleway, which bends right and left. Continue straight on and note the soft fruit growing in the fields either side, one of the main industries for Otham and surrounding parishes.
- **11.** Just after a sharp right bend the bridleway joins the road, Honey Lane. Straight ahead is Thatch Hall, which contains elements of its origins as a Hall House. Keep right, passing White Horse Cottage, one of the original inns of the village.
- Turn right along Simmonds Lane and walk to the T junction with White Horse Lane/ Otham Street.
- 13. Turn right, signposted Otham and Bearsted. Pass Synyards, on the right one of Otham's historical hall houses, built in the 15th Century. A little further on, on the left and easier to see is Belks, built as a farmhouse in late 14th Century or early 15th Century. Continuing down Otham Street, you can glimpse Stoneacre once more across the valley to the right.



- 14. Just before you reach the Village Hall on the right, there is a turning to the left, which, although currently unmarked, is a footpath (KM90). From the beginning of this path you have a clear view of Otham Hall (formerly Wardes), which is a Grade 1 listed late 14th Century Hall House with 16th Century alterations. It was renovated in 1912 by Sir Louis Mallet, ambassador to Constantinople at the outbreak of the 1st World War.
- 15. Follow the path through trees along the edge of a field. Another path joins from the left (KM85), keep straight on. You are walking through ancient woodlands with many oaks, chestnuts and other trees.
- 16. The path joins a wide path coming from the left (not a footpath, but a private track belonging to Gore Court) and your path bears right and widens out. A bend in the path reveals the magnificent, panoramic view of the North Downs and Otham Church to the left. Continue straight down to the junction with the path you walked along at the beginning.
- **17.** Turn left and retrace your steps back to the Church.



18. If you have time, walk around the beautiful Churchyard and look at some the historical gravestones. St Nicholas is 12th-century, Grade I listed building.

What is a Hall House?

A Hall House is a house built from traditional materials reflecting the needs of the area and using local construction materials. The house centres on an open hall and is usually timber framed, with some examples built in stone. The Wealden Hall House is traditional in the south east of England. Typically built for a yeoman, it is most common in Kent, which has one of the highest concentrations of these surviving medieval timber framed buildings in Europe. The large public area had a fireplace in the centre. One end bay at the 'screens end' or 'lower end' of the hall would contain two unheated rooms commonly called the pantry, used for storing food, and the buttery used for storing drink. The rooms in the 'upper end' bay formed the private space. The rooms on the ground floor of the private space, were known as the parlour while the upper floor room was called the solar.

HERITAGE TRAIL 2 A Circular Walk from Otham Village Green - 3½ miles

This walk focuses on the countryside within Otham and adjacent parishes. It takes in a Site of Special Scientific Interest, demonstrates both traditional and contemporary farming methods and provides outstanding views of the North Downs. It also allows glimpses of Caring Wood, RIBA House of the Year, 2017. The route can be muddy and there are uphill sections.

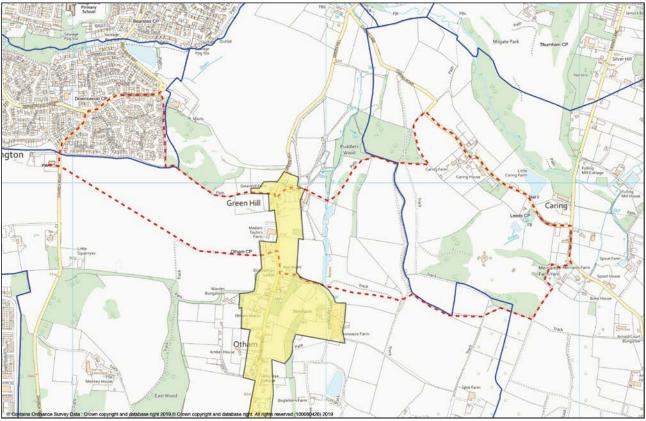
 Starting at the war memorial and village sign, walk on the green away from the housing (North View), along the line of the road.



2. Pass 16th Century home, Madame Taylor's, on the left, one of the oldest houses in Otham, and walk as far as the Diamond Jubilee plinth. At this point, turn left to cross the road and take the path directly opposite (KM132), passing the Cart Lodge and Barn which are on your right.



- **3.** Pass around the metal gate and follow the same path across the large field towards Otham Church in the distance. Ignore the path coming in from the left and admire the views of the North Downs to the right.
- 4. Come out onto Church Road, opposite Otham Church and, going through the lychgate, walk around the churchyard. St Nicholas Church is a 12th Century, Grade 1



Heritage Trail 2



listed building with many interesting memorials. Look through the old gate at the rear of the church to see Grade 2 listed Church House, originally built as cottages in the 16th Century.



5. Return to the road and walk left down the road towards Downswood, joining the footpath when possible. At the T junction at the end of Church Road, turn right onto Deringwood Drive and follow this down to just before the roundabout, where there is a footpath going up steps and through trees on the right. This footpath follows the line of Otham's Site of Special Scientific Interest (SSSI) the face of which can be seen along the path between Downswood and Otham.

What is special about Otham's SSSI?

Downswood was built on the site of a Kentish Ragstone guarry; ragstone is a hard, grey, sandy limestone, used in the construction of many traditional and historical buildings in Kent. Ragstone occurs in a geological formation known as the Hythe Beds of the Lower Greensand, a layer of limestone running from Kent into Surrey, which was laid down in the Cretaceous period, an epoch ending some 65 million years ago. In the Maidstone area it occurs as an east west belt across the borough. The ground was formed of the sandy limestone of the Hythe Beds, but during the Ice Age the land at Otham slipped over the underlying Atherfield Clay. This former face forms a cross-section through a series of tilted, cambered (sloping) blocks, with large gulls or cracks, filled with loess. Loess is sediment formed by the accumulation of wind-blown silt. The site provides the best cross-section through a series of cambers and gulls currently visible in Britain. Also, the loess in the gulls is

noted as containing the fossils of land snails, probably of Wolstonian age, between 352,000 and 130,000 years ago. Loess elsewhere in Britain does not contain fossils and Spot Lane Quarry is one of very few sites available where loess fossils can be studied.

- 6. Continue up until the path rejoins the field and turn left, on Footpath KM86. Follow the path which keeps Downswood on the left and then passes between trees and field then garden boundary. There are good views of Bearsted at this point.
- Come out on the road, Greenhill, cross over, following the sign for the Len Valley Walk. Take the track opposite which then curves right, between houses and through a gate marked Footpath and pass The Oast House and Greenhill Farm.



8. Continue straight ahead, ignoring the first track on the left. Turn into the second track on the left and look for a small gate a few yards ahead on the right marked, 'Please keep to the Footpath' and go through it.



9. Head downhill, following the line of the fence. Go over a stile at the bottom, over a small stream, then another stile to emerge in a large field with beautiful, ancient oak and ash trees.

 The footpath strikes diagonally left and uphill; it is not very obvious to start with. Aim for a metal gate in the top, left hand corner of the field, passing between large oak trees.



- Pass through the gate, into a field with soft fruit polytunnels, and follow the path, keeping the hedge on the left to the next gate on the left. Go through this gate and turn immediately right.
- 12. Cross the gravel drive for Caring Wood and continue between tree plantations to another metal gate. Go through and follow the path left, which can be overgrown, as it meanders towards a line of poplar trees. Ignore Footpath FP258 on the left and come out on a road, Caring Road.



- 13. Turn right, and walk along this very quiet road passing Caring Stud and Jacksons. After a bend, look out for magnificent Caring House on the right, which has the date 1547 above the door.
- **14.** Continue along the road, with glimpses of Caring Wood on the skyline on the right and pass a private fishing lake on the left in the dip.

Caring Wood

Caring Wood is a new, multigenerational family, country home set in 84 acres that won RIBA House of the Year in 2017. Inspired by the traditional oast houses of Kent, Caring Wood uses local building crafts and traditions, including locally sourced handmade peg clay tiles, locally guarried ragstone and coppiced chestnut cladding. The house comprises four towers, with interlinking roofs, echoing other oast houses in the distance. Its brief was to embody the spirit of the English country house and estate in a design which would embrace its context and landscape, while providing a carbon neutral response to climate change. The surrounding grounds have been extensively planted with locally occurring trees and shrubs and there is a hidden solar array near the Lodge.

15. Coming out of the dip, the road joins Caring Lane where you turn right. Walk uphill as far as Rose Cottage, with good views of the North Downs on your left.



- **16.** Turn right up a Restricted Byway, KH264, towards Merriams Farm and Caring Wood Lodge. Follow the path right then around to the left, leaving the gate to Caring Wood Lodge behind. Before the next gate, turn right, taking a partially paved track uphill.
- **17.** At the top of this track, turn right along a bridleway, clearly identified by several stone markers. The bridleway bends left then left again at which point take the footpath on the right that passes through a line of poplar trees, KH359.

APPENDIX 3

18. Follow the straight path to a gap in the hedge. Note the small recently planted cobnut trees on the left, a traditional Kentish crop.



- **19.** Turn right at the gap in the hedge and follow footpath KM97 along the line of polytunnels growing soft fruit. It can be very muddy here due to farm vehicles.
- **20.** At the end of the line of tunnels, turn left and, a few yards on, take the path on the right over the stile. Walk down the middle of this ancient valley, usually home to sheep, to the fishing pond at the bottom. Cross over the stile on the left and come out onto the road.

21. Enjoy overlooking the pond with its abundance of waterfowl and then take the little bridge over the ford to avoid wet feet. On the left is land belonging to Stoneacre, a small National Trust property back up the hill behind you.



22. Walk up the steep hill until you reach the village green on your right.



APPENDIX 4 GORE COURT, OTHAM

The extent of the landscape is shown in this map and the site contains historic features which are detailed below (Kent County Council Monument Full Report, 19.06.2019).

HER Number TQ 75 SE 31 - MKE2150

Site Name Gore Court Otham. House, formerly school, grade II*, C15 origins.

Summary from record TQ 75 SE 231: Grade II* listed building. Main construction periods 1367 to 1932.

Description from record TQ 75 SE 231: The following text is from the original listed building designation (1952):

CHURCH ROAD TQ 75 SE OTHAM (East Side) 3/216

Gore Court, grade II* House, formerly school, now house. Late C15 or early C16, with late C16, (possibly C17) and late C18 alterations and additions. Late C14 or early C15 cellar, probably associated with a preceding building.

HER Number TQ 75 SE 86 - MKE15230

Site Name Gore Court gardens.

Gardens at Gore Court, Otham. Remains of park laid out c1830 including Ha Ha running in front of west front of house and continuing as west edge of belt of trees (now edge of overgrown Victorian pleasure garden). Ha Ha constructed of ragstone and mostly only visible as an earthwork. Runs from TQ 79045332 to TQ 7897 5301 approx. Area to south of house planted as Victorian pleasure garden incorporating existing trees and featuring exotic flowering shrubs. Pond in the centre of this area (at TQ 7904 5310) was fed from reservoir in SW corner of park (at junction of Church Rd and White Horse Lane. Pond issued into channel running along S side of walled garden. Formerly featured rustic bridges. Two substantial walled gardens to S of house, with range of glasshouses (now mostly demolished) against S facing wall, of C19 date. Gardens altered in 1930s inc. construction of private golf course in W side of park (now



removed). Very little remains of the ornamental gardens that were previously so extensive. However, a 300 year old cedar and the largest tulip tree in southern England remain as specimens in front of the Victorian wilderness, to the south of the house. This was once extremely ornamental with flowering shrubs, especially azaleas, and was riddled with water channels, pools and rustic bridges. These features are today impossible to discern. There has been extensive 1987 storm with little repair at the time of the last survey. Extending formally to the south of the house is a double line of large dome-shaped ancient yews. Beyond these yews to the west, is the remains of a ha-ha separating the garden area from the park. To the front of the house is a croquet lawn and to the side is a small, attractive, but fairly plain courtyard garden. The house has had a chequered history, being used as a nursing home, an aeroplane factory and more recently, a school. This is the site of a medieval building. Its ancient parkland is now largely arable. A private golf course is around the periphery of the estate. Lanes marking the boundary are marked by a ditch lined on one side by old hedgerows and on the other by a line of beeches, oaks and elms. The northern

boundary, with a footpath along it, is marked by coppiced hornbeams. There is a large timber-framed house, much altered throughout the centuries. The extensive Victorian gardens were maintained by ten gardeners until the 1930s. There are two large walled kitchen gardens behind the house. Associated with these is a series of glasshouses along the south -facing wall. The original boilers remain below these. Between the house and the walled gardens are stables, laundry and cow sheds surrounding a yard.

HER Number TQ 75 SE 87 - MKE15231

Site Name Gore Court laundry, Otham.

Nineteenth century laundry building for Gore Court situated SE of the main house.

HER Number TQ 75 SE 88 - MKE15232

Site Name Stone quarry pits near Gore Court.

Disused quarry pits beside Church Road, Otham, both in the shaw to the W of the road and in field to E. Probably ragstone quarries related to construction work at nearby Gore Court. Probably post date the construction of the road c1830.

HER Number TQ 75 SE 91 – MKE9234 **Site Name** Medieval seal-die at Otham.

APPENDIX 5 THE SSSI AT SPOT LANE QUARRY

'The site is located to the east of Maidstone and is centred on the east face of an abandoned quarry. The floor of this quarry has been infilled and developed for housing. The site consists of a narrow 150 metre long strip which runs along a small 2 metre cliff immediately behind a series of gardens. The face shows a series of large blocks of rock which consists of alternate layers of hard limestone and soft sandstone (rag and hassock). These blocks are separated laterally by deep fissures, known as gulls. These gulls were opened up during the 'Ice Age' by the slow down-slope movement of layers of hard rock (rags and hassock) over softer clay rich rocks. This process is known as cambering.

The gulls at Spot Lane have been infilled by yellow-brown silt, which was deposited by the wind during the 'Ice Age' and is known as loess. The loess at Spot Lane is very unusual in that it contains the remains of snails. In summary, this is one of the very few sites where a good section through cambered rocks still exists and is therefore of particular importance.'



(This information and map have been supplied by kind permission of English Nature.)

70

Agenda Item 15

Strategic Planning and Infrastructure Committee

13 April 2021

Local Plan Review Budget

Final Decision-Maker	Policy and Resources Committee
Lead Head of Service/LeadMark Green, Director of Finance and BuDirectorImprovement	
	Rob Jarman, Head of Planning
Lead Officer and Report Author	Ellie Dunnet, Head of Finance
Classification	Public
Wards affected	All

Executive Summary

It was identified during the 2021/22 budget process that there may be insufficient resources in the budget to fund work on the Local Plan Review and related planning policy work. This report sets out the programme for the Local Plan Review and related projects and shows how these will be delivered within the Council's agreed budget and policy framework.

This report makes the following recommendations to this Committee:

That it notes:

- 1. The programme for the Local Plan Review and related projects.
- 2. Arrangements for funding this work in line with the Council's agreed budget and policy framework.
- 3. The process for monitoring actual expenditure and reporting this back to the Policy and Resources Committee and this Committee.

Timetable	
Meeting	Date
Strategic Planning & Infrastructure Committee	13 April 2021

Local Plan Review Budget

1. CROSS-CUTTING ISSUES AND IMPLICATIONS

Issue	Implications	Sign-off
Impact on Corporate Priorities	The Local Plan is a key part of the framework for delivering the corporate priorities. The budget for the Local Plan Review sets out in financial terms how it will be delivered, within the context of the overall budget, which reflects the Council's decisions on the allocation of resources to all objectives of the strategic plan.	Section 151 Officer & Finance Team
Cross Cutting Objectives	Service budgets support the cross-cutting objectives in the same way that they support the Council's other strategic priorities.	Section 151 Officer & Finance Team
Risk Management	This has been addressed in section 5 of the report.	Section 151 Officer & Finance Team
Financial	Set out in body of report.	Section 151 Officer & Finance Team
Staffing	Service budgets identify the level of resources available for staffing over the medium term.	Section 151 Officer & Finance Team
Legal	There are no legal implications associated with the recommendations. The Council has a statutory obligation to maintain a balanced budget and to ensure that the review costs of the Local Plan Review is funded within agreed budgets and policy framework and in accordance with the provisions set out in the Council's Constitution. Under Section 151 of the Local Government Act 1972 (LGA 1972) the Section 151 Officer has statutory responsibilities in relation to the financial administration and stewardship of the authority. The financial implications set out in the main body of the report is a relevant consideration. This report helps to fulfil these responsibilities.	Russell Fitzpatrick (MKLS (Planning) Team Leader)

Privacy and Data Protection	Privacy and Data Protection is considered as part of the development of new budget proposals. There are no specific implications arising from this report.	Policy and Information Team
Equalities	No implications.	Equalities and Corporate Policy Officer
Public Health	No implications.	[Public Health Officer]
Crime and Disorder	No implications.	Section 151 Officer & Finance Team
Procurement	The budget sets out the resources available for individual activities and therefore sets the financial framework for decisions about procurement of specific services.	Section 151 Officer & Finance Team

2. INTRODUCTION AND BACKGROUND

Local Plan Review

- 2.1 Maidstone Borough Council has a current, adopted Local Plan which covers the period 2011-2031. When examining the Plan, the government's independent Inspector stated that an early review would be required. In addition, the National Planning Policy Framework has subsequently been revised and introduced amended requirements which the Local Plan review will need to address.
- 2.2 The Local Plan plays a central part in delivery of the Council's strategic priorities. It is therefore essential that appropriate budgetary provision exists to ensure that the review is carried out to a high standard.

Funding Arrangements

- 2.3 The Council has set aside an annual budget of £200,000 for work on the Local Plan Review, above and beyond the day-to-day running costs of the in-house Planning Policy team. As the Local Plan Review is a multi-year project, it has been agreed that unused budgets may be carried forward from one year to the next.
- 2.4 At the outset of the Local Plan Review process, a detailed projection was prepared by planning officers and reported to Strategic Planning & Infrastructure Committee at its meeting on 25th June 2019. This indicated that the annual allocation would be more than sufficient to fund the necessary work over the lifetime of the review. Costs were projected to be £794,500 against an available budget of £1 million (ie £200,000 per annum for the five years 2018/19 to 2022/23).
- 2.5 At the start of the financial year 2020/21, there was £308,280 of unused budget from previous years' allocations. In line with the principle of carrying forward unused budgets from one year to the next, this was available to be used in 2020/21.
- 2.6 During 2020/21, a number of issues emerged that have created pressure on the budget for the Local Plan Review:
 - further work on sustainability appraisals and transport modelling
 - accelerated timetable for LPR completion
 - extension of contracts for specialist contractors
 - volume of responses to December 2020 consultation.
- 2.7 These were recognised at a late stage in the course of the normal annual budget setting cycle so were not reflected in budget growth proposals in the usual way. However, when budget proposals came to be considered by Service Committees, the Strategic Planning and Infrastructure Committee concluded at its meeting on 12th January 2021 that further resources should be directed to the formation and strengthening of the Council's planning policies and expressed concern expressed that the Local Plan Review budget was insufficient. The matter was accordingly referred to Policy and Resources Committee.

- 2.8 Policy and Resources Committee considered the recommendations from the Strategic Planning and Infrastructure Committee at its meeting on 10th February 2021. The officer report to Policy and Resources Committee noted that the recommendations of the Strategic Planning and Infrastructure Committee arose from substantive issues about the pressure on planning budgets. It was agreed by the Committee that these issues would be dealt with through the budget setting and monitoring process, as follows:
 - Current year (2020/21) pressures on the planning service budget would be addressed as described in the Quarter 3 budget monitoring report, as presented to the Strategic Planning and Infrastructure Committee on 9th February. This should an overspend of £62,844, which was to be met through corporate contingency budgets.
 - So far as the overall funding of the local plan review is concerned, officers would review the budget for the current local plan review, through to its prospective adoption in 2023, and would bring forward growth proposals for future years and/or proposals for budget transfers in 2021/22 in future reports to Policy and Resources and Strategic Planning and Infrastructure Committees. These would be dealt with through the budget virement process within the 2021/22 financial year.

Review of funding requirements

- 2.9 A thorough review of the work needed to bring the Local Plan Review process to completion has now been carried out by the Head of Planning and the Interim Local Plan Review Director in conjunction with finance staff. A summary of the projected costs is included in Appendix A. In drawing up these projections, every effort has been made to anticipate all the likely future requirements. Where work needs to be outsourced, a prudent estimate of the likely cost has been made, balancing the cost of obtaining advice in the market and the need for the Council to obtain value for money.
- 2.10 Recognising that an exercise such as this cannot give a precise projection of detailed expenditure, a programme-specific contingency of £30,000 has been included. The amount of the contingency may increase if some lines in the programme under-spend; conversely it may be necessary to draw on the contingency if there are areas of over-spend, or new requirements emerge.
- 2.11 Note that work on the Town Centre Plan has not been included in the costs to be funded from the Local Plan Review budget, as set out in Appendix A. This is because the Head of Planning has confirmed that this work may be funded from Section 106 contributions. The Town Centre Plan is intended to be cross-cutting, including strategies that go beyond the minimum requirements of the Local Plan Review. This Committee will be consulted on its scope in due course.
- 2.12 Overall, it can be seen that an additional £200,000 will be required in 2021/22 and an additional £135,000 in 2022/23, above and beyond existing

budgets. It is proposed that these additional requirements be dealt with as follows.

2021/22 – The Council has an annual corporate contingency budget of £300,000. The £200,000 will be funded from this budget. This gives less capacity for addressing other unexpected overspends, but the contingency can be replenished during the course of 2021/22 with any windfall gains.

2022/23 – The additional spend of £135,000 will be included as a proposed growth item as part of the Council's consideration of its budget for 2022/23. This consideration starts in July 2021 with a report to Policy and Resources Committee setting out the scope for the annual update of the Medium Term Financial Strategy and the budget planning process.

Note that the existing Local Plan budget allocation for 2022/23 is £300,000, rather than £200,000. This is because £100,000 of budget allocations for future years were brought forward to 2022/23 in the Strategic Revenue Projection agreed by Policy and Resources Committee on 10^{th} February. If possible, in year funding of £100,000 will be identified as part of the 2022/23 budget process in order to avoid having to bring forward future allocations in this way.

2.13 The Council will also need to consider the ongoing level of funding for local plan review work. However, by doing this as part of the regular annual process, the priority for planning work can be weighed fairly by members against other budget priorities, rather than a unilateral decision being made which could inadvertently lead to funding being reduced in an unplanned way elsewhere in the Council's budget.

3. AVAILABLE OPTIONS

- 3.1 **Option 1**: To note the proposed course of action.
- 3.2 **Option 2**: The Committee could propose an alternative course of action.

4. PREFERRED OPTION AND REASONS FOR RECOMMENDATIONS

4.1 Option 1 is the preferred option. It provides a good level of assurance that there is sufficient funding to deliver the Local Plan Review and related projects, and is consistent with the Council's agreed budget policy and framework.

5. RISKS

5.1 The projections set out in this report remain subject to risk and uncertainty. This is mitigated by the inclusion of a contingency figure within the overall projections and will be managed during the remainder of the Local Plan Review project by regular monitoring of expenditure and any updates to the projections.

6. CONSULTATION RESULTS AND PREVIOUS COMMITTEE FEEDBACK

6.1 This report responds to previous Committee feedback at Strategic Planning and Infrastructure Committee on 12th January 2021 and Policy and Resources Committee on 10th February 2021.

7. NEXT STEPS: COMMUNICATION AND IMPLEMENTATION OF THE DECISION

7.1 Actual spend against the projections set out in Appendix A will be reported quarterly to Policy and Resources Committee and the Strategic Planning and Infrastructure Committee. If at any stage it appears that overall expenditure will exceed the projected levels, officers will put forward proposals for dealing with the overspend.

8. **REPORT APPENDICES**

The following document is to be published with this report and forms part of the report:

• Appendix A: Local Plan Review and related projects – projected expenditure.

9. BACKGROUND PAPERS

There are no background papers.

LOCAL PLAN REVIEW AND RELATED PROJECTS

PROJECTED EXPENDITURE 2020/21 - 2022/23

The table below sets out projected one-off expenditure on the Local Plan Review and related projects. It does not include in-house staffing and establishment costs.

	2020/21 £000	2021/22 £000	2022/23 £000
Core spending Specialist advice: Ecological Advice Service Economic development needs assessment Gypsy and Traveller Accom Assessment Gypsies and Travellers DPD Habitat Regulations Assessment Heritage Assessment Invicta Barracks Leeds Langley Relief Road - Business Case Settlement Hierarchy Assessment Sustainability Appraisal Traffic & Highways Modelling Viability Assessment Water Cycle Study Other	293	170	70
Regulation 19 submission LPR preparation, examination, adoption and	0	10	0
legal costs	10	50	310
Total Core Spending	303	230	380
New requirements: Green & Blue Infrastructure Phosphates & Nitrates Study	0	30	0
Discretionary: <i>Garden Settlements</i> <i>Advice about healthy planning</i> <i>Playing Pitch and Sports Strategy</i> <i>Additional SPDs</i>	77	35	0
Additional staffing requirements	191	75	25
Contingency	0	30	30
Budget allocation	-508	-200	-300
BALANCE TO BE FUNDED	63	200	135

Funded separately: Town Centre Plan

APPENDIX A

STRATEGIC PLANNING AND INFRASTRUCTURE COMMITTEE

13 April 2021

Consultation on the Swale Borough Council pre-submission (Regulation 19) plan

Final Decision-Maker	Strategic Planning and Infrastructure Committee
Lead Head of Service	Rob Jarman
Lead Officer and Report Author	Helen Garnett
Classification	Public
Wards affected	All

Executive Summary

Consultation on Swale Borough Council's Local Plan Review (Regulation 19) submission draft commenced on the 08 February 2021. This report sets out the scope of the consultation and the key matters arising from the plan which are of consideration for Maidstone Borough Council. It recommends that members agree a formal response to the consultation, as drafted by officers and appended to this report.

Purpose of Report

To inform Members of the current consultation on the Swale Local Plan Review and to seek agreement to the response appended to this report

This report makes the following recommendations to this Committee:

- 1. That Members note the current consultation on the Swale Borough Council Local Plan Review.
- 2. That Members resolve to submit Maidstone Borough Council's response to this consultation as appended to this report.

Timetable	
Meeting	Date
Strategic Planning and Infrastructure Committee	13 April 2021

Consultation on the Swale Borough Council pre-submission (Regulation 19) plan

1. CROSS-CUTTING ISSUES AND IMPLICATIONS

Issue	Implications	Sign-off
Impact on Corporate Priorities	 The four Strategic Plan objectives are: Embracing Growth and Enabling Infrastructure Safe, Clean and Green Homes and Communities A Thriving Place Accepting the recommendations will enable the Council to ensure that plans elsewhere in Kent do not materially harm its ability to achieve each of the corporate priorities. 	Rob Jarman
Cross Cutting Objectives	 The four cross-cutting objectives are: Heritage is Respected Health Inequalities are Addressed and Reduced Deprivation and Social Mobility is Improved Biodiversity and Environmental Sustainability is respected The report recommendations support the achievements of the four cross cutting objectives by ensuring that the actions of neighbouring authorities do not materially harm the council's ability to achieve these objectives.	Rob Jarman
Risk Management	The recommendations seek to reduce the risk associated with the production of the Local Plan Review by ensuring that plans in a neighbouring authority are not in conflict with our own and those set out in government policy.	Rob Jarman
Financial	The recommendations seek to reduce the risk associated with the production of the Local Plan Review by ensuring that plans in a neighbouring	Section 151 Officer & Finance

		I — 1
	authority are not in conflict with our own.	Team
Staffing	We will deliver the recommendations with our current staffing.	Rob Jarman
Legal	Accepting the recommendations will help to fulfil the Council's duties under Planning and Compulsory Purchase Act 2004 and the Town and Country Planning (Local Planning) (England) Regulations (2012).	Russell Fitzpatrick (MKLS (Planning))
Privacy and Data Protection	Accepting the recommendations will not increase the volume of data held by the Council.	Policy and Information Team
Equalities	The recommendations do not propose a change in service therefore will not require an equalities impact assessment.	Senior Policy and Equalities Officer
Public Health	No implications identified	Public Health Officer
Crime and Disorder	- · · · · · · · · · · · · · · · · · · ·	
Procurement	N/A	Rob Jarman & Section 151 Officer

2. INTRODUCTION AND BACKGROUND

- 2.1 Swale Borough Council's Local Plan (Bearing Fruits 2031) was adopted in July 2017 and sets out the development strategy for Swale up to 2031. As required by the NPPF this plan should be reviewed after five years and in 2018 Swale Borough Council (SBC) commenced work on its Local Plan Review.
- 2.2 This review extends the plan period to 2038 and seeks to meet revised housing targets as defined through the government's standard methodology. SBC undertook consultation on the plan review in the spring of 2018 with the 'Looking Ahead' document (Regulation 18). This Regulation 18 document was an early-stage document which did not have any specific development proposals, rather it sought views on strategic matters.
- 2.3 Maidstone Borough Council (MBC) responded to that consultation, stating that they supported Swale's ambition to meet its employment and housing land need, adding that SBC should seek to mitigate any impact on Maidstone Borough. Furthermore, it was reiterated that MBC would welcome early engagement on any cross-administrative boundary issues, including the A2 and A249 corridor solutions and any air quality impacts arising from the plan.

- 2.4 Since that consultation, work has further progressed on its Local Plan Review, and on 08 February 2021 SBC commenced its Regulation 19 Consultation on The Swale Borough Local Plan Review (Reg 19) Pre-Submission Document. Although this consultation was initially due to run until the 23 March 2021, the deadline was extended until 30 April 2021.
- 2.5 The draft plan constitutes the 'full' plan as will be submitted to the Planning Inspectorate for examination. It sets out the strategic vision, objectives and spatial strategy for Swale borough, as well as identifying sites to meet housing and employment land need, along with planning policies that will guide future development.
- 2.6 As this is a Regulation 19 draft, the consultation is only seeking representations as to (1) legal compliance (i.e., that SBC has complied with the various legal requirements under s.20(5) of the Planning and Compulsory Purchase Act 2004) and (2) the 'soundness' of SBC's Local Plan Review. In accordance with paragraph 35 of the NPPF, plans are, briefly staged, considered to be 'sound' if they:
 - Are positively prepared
 - Are justified
 - Are effective and
 - Are consistent with national policy.

Headline considerations from the Swale Local Plan

2.7 A full copy of the Swale Borough Local Plan Review (Regulation 19) Presubmission Consultation is available at <u>https://swale.gov.uk/planning-andregeneration/local-plans/local-plan-review/public-consultation#h2</u>. This report, focusses on those matters that impact on the Borough of Maidstone.

Evidence base

- 2.8 SBC's Regulation 19 Draft Plan is accompanied by a suite of evidence base documents as listed below. As this is the first consultation since the issues and options consultation in 2018, many of these documents have not previously been made available for comment.
 - Habitat Regulations Assessment
 - Local Development Scheme
 - Statement of Community Involvement and Addendum.
 - Infrastructure Delivery Plan
 - Swale Borough Council Transport Strategy 2022 2037
 - Air quality Assessment
 - Employment land review
 - Strategic Flood Risk Assessment
 - Housing Trajectory
 - Housing Market Assessment
 - Transport Assessment
 - Gypsy, Traveller and Travelling Show person Accommodation Assessment (2018)

- Strategic Housing Land Availability Assessment
- Important Local Countryside Gap study
- Viability Assessment

Duty to cooperate

2.9 MBC and SBC have engaged in ongoing duty to cooperate throughout the development of their respective plans. Whilst SBC makes reference to its DTC obligations in the Statement of Community Involvement, it does not set out the details of engagement has taken place with MBC to date. MBC Officers consider that this engagement could be better evidenced in its submission to the Inspectorate, so as to more accurately reflect the work that both MBC and SBC have undertaken to date in addressing cross boundary strategic matters.

Housing and employment land need

- 2.10 Under the current adopted local plan SBC are required to deliver 776 dwellings per year. Under the standard methodology set out in national guidance, SBC are now required to deliver 1,038 new dwellings per year. This represents an increase of 33.8% per annum. Taking into account sites already allocated in the adopted local plan, along with projected windfalls, the remaining housing need is 6,290 additional dwellings that will need to be accommodated through the Local Plan Review. SBC is seeking to meet this need and MBC support this approach.
- 2.11 The SBC Gypsy and Traveller and Travelling Showperson Accommodation Assessment identified a cultural need of 76 pitches, and of this number a Planning Policy for Traveller Sites (PPTS)-defined need of 59 pitches. The plan seeks to meet this need through the expansion of existing sites and as such it does not propose any new Gypsy and Traveller sites. However, whilst MBC is supportive of the approach taken by SBC in this regard, the plan itself does not expressly indicate whether it will be seeking to meet the 59 or 79 pitch need requirement.
- 2.12 In terms of employment land, the SBC Employment Land Review identified a need of 15 ha of office land and 41ha of industrial and warehouse land, with 15ha of this industrial and warehouse land required in the short term and 26ha required in the longer term. Again, Swale is seeking to meet its own employment land need and MBC is supportive of this approach.

Spatial Strategy

2.13 The existing spatial strategy focussed much of Swales growth around Sittingbourne and the Isle of Sheppy, but these areas do suffer from air quality and traffic constraints, along with constrained viability which can hamper build out rates. The updated spatial strategy will focus some growth in Faversham and the Isle of Sheppy, and will continue organic growth of Sittingbourne. Teynham has been identified as an 'area of opportunity' to support new housing development and Rushenden will see an expansion to the mixed-use Regeneration Area of Queenborough & Rushenden. Smaller settlements will be considered suitable for infill and redevelopment sites, and development in the countryside will be resisted.

Transport

- 2.14 The plan review is supported by an Infrastructure Delivery Plan and a Transport Strategy. The following transport schemes are those which are considered necessary to support the growth identified in the plan which are relevant to Maidstone borough:
 - 1. Improvements to M2/Junction 5 via Highways England national road delivery programme project commencing 2021
 - 2. A249/Key Street junction improvements (which has existing Housing Infrastructure Fund (HIF) funding);
 - 3. A249/Grovehurst junction improvements (including pedestrian and cycle way links between new development allocations at North West Sittingbourne to employment areas at Ridham) (which has existing HIF funding);
 - 4. A249/ Bobbing junction may also need to be re-assessed as part of the A249 corridor and the associated development being promoted together with Key Street and Grovehurst junctions.
- 2.15 Officers recognise the need for and support these highway improvements and will continue to engage with SBC to assess their impacts as part of the duty to cooperate process.

Environment

- 2.16 The impact of the plans proposals on European sites in Maidstone has been tested through a Habitats Regulation Assessment.
- 2.17 Air quality is considered through an Air Quality Assessment and consideration has been given to the impact of the local plan review on the M20/A249 junction. SBC has sought to mitigate against any increase in air pollution through the incorporation of policies or policy elements that seek to reduce trip rates based on the provision of sustainable and active travel options for new development.

Summary

- 2.18 As this is a Regulation 19 draft, the scope of the Councils response is limited to matters of legal compliance and soundness that it may wish to raise. A plan is considered legal when it complies with the legal requirements under section 20(5) (a) of the Planning and Compulsory Purchase Act 2004. Following this consultation, SBC may consider making pre-submission plan changes in response to the consultation.
- 2.19 To be sound, a plan must: as a minimum, seek to meet the needs objectively assessed needs whilst delivering sustainable development; be considered against reasonable alternatives and supported by adequate evidence; be deliverable over the plan period and based on effective cross-boundary strategic priorities and; be consistent with national policy.
- 2.20 Taking into account the information presented with the consultation and subject to the comments raised in the attached representation, MBC does

not wish to raise issues with the plan in terms of legally compliance and 'soundness' for the purposes of the NPPF.

3. AVAILABLE OPTIONS

- 3.1 Option 1: That officers submit a formal response to the consultation as appended to this report. This will enable a comprehensive response and for MBC's views to be taken into consideration by SBC prior to the submission of its Local Plan to examination.
- 3.2 Option 2: That MBC makes no response. This will mean that the SBC Local Plan Review is progressed without MBC's views and interests being taken into account.

4. PREFERRED OPTION AND REASONS FOR RECOMMENDATIONS

4.1 For the reasons set out above, it is recommended that Option 1 is followed and that a formal response is made by officers as appended to this report.

5. RISK

5.1 The risk associated with these proposals, as well as any risks should the Council not act as recommended, have been considered in line with the Council's Risk Management Framework. We are satisfied that the risks associated are within the Council's risk appetite and will be managed as per the Policy.

6. **REPORT APPENDICES**

- 6.1 The following documents are to be published with this report and form part of the report:
 - Appendix 1: Draft Response to the SBC Local Plan Review Regulation 19 Consultation.

Jill Peet Planning Policy Manager Swale Borough Council Swale House East Street Sittingbourne ME10 3HT Maidstone Borough Council

Maidstone House, King Street ME15 6JQ

maidstone.gov.uk
 maidstonebc
 maidstoneboroughcouncil

Date:

Dear Jill,

RE: SWALE BOROUGH LOCAL PLAN REVIEW REGULATION 19 CONSULTATION

Thank you for consulting Maidstone Borough Council (MBC) on the Regulation 19 pre submission Swale Local Plan Review. The responses below are officer-level comments, submitted ahead of the extended consultation deadline of 30 April 2021.

As you now, we have had regular meetings under the Duty to Co-operate and, as set out in those meetings, we have no significant concerns with this latest version of your Local Plan. Our main point is around clarity with regard to Gypsies and Travellers.

The Localism Act 2011 places a legal duty on planning authorities to engage constructively, actively, and on an ongoing basis, to ensure the effectiveness of Local Plan preparation in relation to strategic, cross-boundary issues. Effective and on-going joint working between strategic policy-making authorities is integral to the production of a positively prepared and justified strategy. MBC formally responded to the previous Swale Borough Council consultation on its Regulation 18 Issues and Options.

The plan and supporting evidence identifies that the objectively assessed housing need for Swale is 16,608. We welcome the Plan's commitment to meet the full OAN for housing within the borough boundaries as expressed in Policy ST1.

The plan is supported by a gypsy and traveller accommodation assessment ,however, the plan is not clear what the assessed need for gypsy and traveller site is over the plan period, nor does it address whether there is a need for a transit site/s. MBC feels that the plan could be clearer on what the overall need for gypsy and traveller sites is. The plan does not seek to allocate gypsy and traveller pitches, instead adopting a flexible approach to pitch provision by allowing sites to come forward under Policy DM19.

MBC welcomes that the plan intends to meet its employment need through policy ST1, which states that a need for 56ha of employment land, of which 15ha for office floorspace, is provided for in the Local Plan Review.



Maidstone Borough Council

Maidstone House, King Street ME15 6JQ

maidstone.gov.uk
 maidstonebc
 maidstoneboroughcouncil

The plan seeks to address infrastructure needs arising from the plan, and this is set out in the Infrastructure Delivery Plan supporting the Local Plan Review. MBC supports the overarching development strategy for Swale which focusses new development in those areas best suited and best able to accommodate growth, taking into account infrastructure and existing constraints.

The Local Plan review is supported by a suite of evidence base documents, including a sustainability appraisal which assesses the reasonable alternatives including growth scenarios and sites.

We note that the Detailed Simulation Area in the Swale Transport Model extends beyond the Borough and we welcome that this enables consideration to be given to the potential impact of the plan on roads in Maidstone borough, particularly the A249. To reduce the impact on the highway network, SBC will seek through their local plan to encourage sustainable travel, so as to reduce the need for car journeys. MBC notes that the Swale Transport Model indicates that this will result in a mitigated impact on J17 of the M20.

In terms of duty-to cooperate, whilst the Statement of Community Involvement sets out the requirements for cooperation and defines the cross boundary strategic matters, the Regulation 19 deposit draft should ideally be accompanied by evidence to demonstrate the steps SBC has taken to address cross boundary strategic matters. Maidstone Borough Council and Swale Borough Council have undertaken significant engagement so as to ensure effective and ongoing engagement on cross boundary strategic matters. MBC considers that SBC have fulfilled their duty to cooperate, however, MBC would wish to see the work both boroughs have undertaken on this matter to be better reflected in the submission.

In summary, aside for some clarification in respect to the precise needs for gypsy and traveller sites and the need to evidence duty-to-cooperate, MBC considers the plan to be positively prepared, justified, effective and consistent with national policy.

Yours sincerely

Rob Jarman Head of Planning



Agenda Item 17

STRATEGIC PLANNING AND INFRASTRUCTURE COMMITTEE

13 April 2021

Conservation Areas Work Programme Update

Final Decision-Maker	Strategic Planning and Infrastructure Committee
Lead Head of Service Rob Jarman, Head of Planning and Devel	
Lead Officer and Report Author	Deanne Cunningham, Team Leader (Heritage, Landscape and Design)
	Paul Robertshaw & Christopher Rainsford, Principal Conservation Officers
Classification	Public
Wards affected	All

Executive Summary

This report identifies the work undertaken to date in respect of the conservation areas work programme and advises Members of the timescales for the public consultation and adoption of three additional conservation area appraisals and management plans.

Purpose of Report

The purpose of this report is to update the committee on progress of the two year work programme for Maidstone's conservation areas as agreed at the meeting of this Committee on 10 September 2019.

This report makes the following recommendations to this Committee:

1. Notes the contents of the report

Timetable	
Meeting	Date
SPI Committee	13 April 2021

Conservation Areas Work Programme Update

1. CROSS-CUTTING ISSUES AND IMPLICATIONS

Issue	Implications	Sign-off
Impact on Corporate Priorities	We do not expect the recommendations will by themselves materially affect achievement of corporate priorities. However, they will support the Council's overall achievement of its aims as set out in section 3.	Head of Planning and Development
Cross Cutting Objectives	The report recommendations support the achievements of the Heritage is Respected cross cutting objective by preparing appraisals and management plans for the borough's conservation areas .	Head of Planning and Development
Risk Management	Refer to section 5 of the report	Head of Planning and Development
Financial	The proposals set out in the recommendation are all within already approved budgetary headings and so need no new funding for implementation.	Section 151 Officer & Finance Team
Staffing	There will be Staffing implications and these are set out in section 3	Head of Planning and Development
Legal	Accepting the recommendations will assist the Council in fulfilling its statutory duties under the Planning (Listed Buildings and Conservation Areas) Act 1990.	Cheryl Parks Mid Kent Legal Services (Planning)
Privacy and Data Protection	Accepting the recommendations will increase the volume of data held by the Council. We will hold that data in line with our retention schedules.	Policy and Information Team
Equalities	The preservation of the historic environment is of a positive benefit for all members of the community, helping achieve a strong sense of belonging. Community engagement and an equalities assessment would be carried out as part of the development of individual management plans to consider issues such as accessibility.	Equalities and Corporate Policy Officer
Public Health	We recognise that the recommendations will not negatively impact on population health or that of individuals.	Public Health Officer

Crime and Disorder	No direct implications have been identified.	Head of Planning and Development
Procurement	No procurement will be required	Head of Service & Section 151 Officer

2. INTRODUCTION AND BACKGROUND

- 2.1 There are 41 designated conservation areas in Maidstone Borough. Of these 14 have an appraisal, management plan or both.
- 2.2 In September 2019 Members agreed a two year work programme covering 2019-2021 for the production of documents for additional areas, resourced through the Business Rates Retention Scheme.
- 2.3 In September 2020 Members were updated on the work programme. Completed work comprised the Boughton Monchelsea Conservation Areas boundary review and draft Appraisal and Management Plan documents (CAAMPs) for Sutton Valence and Maidstone Town Centre, Chillington House and Ashford Road Conservation Areas.
- 2.4 In accordance with the agreed work programme, draft CAAMP documents have been prepared for Yalding, Lenham Elmstone Hole and Harrietsham East Street Conservation Areas. These will be made available in draft on the Council's website for public consultation.
- 2.5 The table in Appendix 1 sets out the status of each conservation area to include the new draft documents.

Policy considerations

- 2.6 The Planning (Listed Buildings and Conservation Areas) Act 1990 requires local planning authorities to review their conservation areas from time to time, to formulate and publish proposals for their preservation and enhancement and consult the public in the area in question, taking account of views expressed (Sections 69(2) and 71(1 and 2)).
- 2.7 National planning policy guidance advises that a conservation area appraisal can be used to help authorities to develop a management plan and appropriate policies for the Local Plan, and that a good appraisal will consider features that made a positive or negative contribution to the area, thereby identifying opportunities for beneficial change or planning protection (PPG, Para 025).
- 2.8 Historic England advises that an up to date conservation area appraisal and management plan is the most appropriate way for a local authority to fulfil the above duties (Designation, Appraisal and Management of Conservation Areas, January 2019).

Work completed, 2020/2021

- 2.9 The boundaries of Boughton Monchelsea The Green and The Quarries Conservation Areas were extended following a public consultation. The revised boundaries were formally adopted under delegated powers on 25.03.20.
- 2.10 Appraisal and Management Plans for Sutton Valence, Maidstone Ashford Road, Maidstone Centre and Maidstone Chillington House Conservation Areas were adopted under delegated powers on 18.01.21 following public consultation.
- 2.11 Draft appraisal and management plans have been prepared for Yalding, Lenham Elmstone Hole and Harrietsham East Street Conservation Areas.

Upcoming work, 2020/2021

- 2.12 The above draft documents will be made available on the Council's website for public consultation. Following this meeting, they will be publicised by contacting Ward Members, Yalding Parish Council, Lenham Parish Council, Harrietsham Parish Council and other groups and stakeholders relevant to each conservation area. Due to current COVID restrictions it will not be possible to have physical documents available to the public as would ordinarily be the case, but we will endeavour to provide paper copies if specifically requested.
- 2.13 Following a period of not less than six weeks the documents will be amended in light of comments received and reported to the Head of Planning and Development for delegated approval. The final adopted documents will be added to the website accordingly.
- 2.14 Appraisal and Management Plans will be drafted for Lenham Village and Headcorn Conservation Areas, which were identified as the next highest priority areas in the 2019 report. These are due to be completed in September 2021.
- 2.15 The work programme priorities will be reviewed towards the end of the year to take account of management plan actions, specific requests from Members and residents, Local Plan recommendations, and available resources. A new work programme will be reported to Members at this stage.

3. AVAILABLE OPTIONS

- 3.1 The work will be mainly be carried out by the part-time conservation officer, who is employed on a temporary contract due to end at the beginning of January 2022. In addition to the conservation area work, officers will be carrying out project work in relation to the Local Plan review.
- 3.2 The project has been resourced in since 2019 by money allocated from the Business Rates Retention Scheme, which has been used to increase the

hours of the part-time officer. Funding will continue to be available during 2021.

4. PREFERRED OPTION AND REASONS FOR RECOMMENDATIONS

4.1 In order to fulfil the Council's duties in relation to its designated conservation areas and in accordance with the previous resolution of this Committee it is appropriate to publish further appraisals and management plans.

5. RISK

5.1 The risks associated with this proposal, including the risks if the Council does not act as recommended, have been considered in line with the Council's Risk Management Framework. We are satisfied that the risks associated are within the Council's risk appetite and will be managed as per the Policy.

6. NEXT STEPS: COMMUNICATION AND IMPLEMENTATION OF THE DECISION

- 6.1 The stakeholders will be notified in relation to the proposed consultation exercise for the CAAMPs produced for Yalding, Lenham Elmstone Hole and Harrietsham East Street Conservation Areas.
- 6.2 A work programme update will be reported to SPI Committee in due course.

7. **REPORT APPENDICES**

• Appendix 1: Maidstone Conservation Areas status

8. BACKGROUND PAPERS

None

APPENDIX 1 - MAIDSTONE CONSERVATION AREAS STATUS

Conservation Area	Appraisal (CAA)	Management Plan (CAMP)
Bearsted	Combined CAAMP 2	22.03.10
Bearsted Holy Cross Church		
Boughton Malherbe		
Boughton Monchelsea the Green	26.03.08	11.04.17
Boughton Monchelsea the Quarries	27.02.09	
Boughton Monchelsea Cock Street	27.02.09	
Boxley Village		
Boxley Abbey		
Broomfield		
Detling	26.03.08	
East Farleigh Dean Street		
East Farleigh Lower Road		
Grove Green Harrietsham East Street	Droft April 2021	
Headcorn	Draft April 2021	
Hollingbourne Broad Street		
Hollingbourne Eyhorne Street		
Hollingborne Upper Street		
Leeds Lower Street		
Leeds Upper Street		
Lenham Village		
Lenham Sandway		
Lenham Elmstone Hole	Draft April 2021	
Lenham Liverton Street		
Linton	26.03.08	22.03.10
Loose Valley		
Maidstone All Saints	2003	2003
Maidstone Ashford road	Combined CAAMP 18.01.21	
Maidstone Centre	Combined CAAMP	
Maidstone Chillington House	Combined CAAMP 18.01.21	
Maidstone Holy Trinity Maidstone Rocky Hill	02.10.07	22.03.10
Marden		
Otham	27.02.09	
Staplehurst	27.02.03	
Sutton Valence	Combined CAAMP :	18.01.21
Teston		
Wateringbury		
West Farleigh		
Wormshill		
Yalding	Draft April 2021	

Agenda Item 18

STRATEGIC PLANNING AND INFRASTRUCTURE COMMITTEE

13 April 2021

Kent Downs AONB Management Plan Adoption

Final Decision-Maker	Strategic Planning & Infrastructure Committee
Lead Head of Service	Rob Jarman, Head of Planning & Development
Lead Officer and Report Author	Deanne Cunningham, Team Leader (Heritage, Landscape & Design)
Classification	Public
Wards affected	All

Executive Summary

The Countryside and Rights of Way Act 2000 requires local authorities to produce, adopt and keep under review Management Plans for Areas of Outstanding Natural Beauty (AONB). The Kent Downs AONB covers a large proportion of Maidstone and, working through the Kent Downs AONB Unit and with other authorities in the Kent Downs AONB, a review has been undertaken to update the current plan for the period 2021 – 2026.

This report proposes adoption of the reviewed Management Plan, which strongly reflects the existing, already adopted plan.

Purpose of Report

Decision.

This report makes the following recommendations to this Committee:

- 1. That the report be noted;
- 2. That the Kent Downs AONB Management Plan Review 2021-26 (attached at Appendices 1- 15) be approved for adoption;
- 3. That the Head of Planning and Development be given delegated powers to accept reasonable minor changes made by other local authorities prior to formal adoption;
- 4. That a date to be confirmed by the Kent Downs AONB Unit once the last of the 12 local authorities resolves to adopt the plan be approved as the formal date for adoption.

Timetable		
Meeting	Date	
Strategic Planning & Infrastructure Committee	13 April 2021	

Kent Downs AONB Management Plan Adoption

1. CROSS-CUTTING ISSUES AND IMPLICATIONS

Issue	Implications	Sign-off
Impact on Corporate Priorities	 The four Strategic Plan objectives are: Embracing Growth and Enabling Infrastructure Safe, Clean and Green Homes and Communities A Thriving Place We do not expect the recommendations will by themselves materially affect achievement of corporate priorities. However, they will support the Council's overall achievement of its aims as set out above. 	Rob Jarman Head of Planning and Development
Cross Cutting Objectives	 The four cross-cutting objectives are: Heritage is Respected Health Inequalities are Addressed and Reduced Deprivation and Social Mobility is Improved Biodiversity and Environmental Sustainability is respected The report recommendation supports the achievement of the above cross cutting objectives through the Kent Downs AONB Management Plan. 	Rob Jarman Head of Planning and Development
Risk Management	• No direct risk management implications arise from this report.	Rob Jarman Head of Planning and Development
Financial	 No direct financial implications arise from this report. 	Section 151 Officer & Finance Team
Staffing	 No direct staffing implications arise from this report. 	Rob Jarman Head of Planning and Development

Legal	 Pursuant to s.89 of the Countryside & Rights of Way Act 2000 (as amended) an AONB management plan must be reviewed at least every 5 years. To approve the recommendation would be in compliance with the legislation and regularise the Council's present breach. 	Russell Fitzpatrick (MKLS (Planning) Team Leader
Privacy and Data Protection	 No privacy and data protection implications have been identified. 	Policy and Information Team
Equalities	• The recommendations do not propose a change in service therefore will not require an equalities impact assessment	Senior Policy and Equalities Officer
Public Health	• We recognise that the recommendations will not negatively impact on population health or that of individuals.	Public Health Officer
Crime and Disorder	• No crime and disorder implications arise from this report.	Rob Jarman Head of Planning and Development
Procurement	• No procurement implications arise from this report.	Rob Jarman Head of Planning and Development & Section 151 Officer

2. INTRODUCTION AND BACKGROUND

- 2.1 Areas of Outstanding Natural Beauty (AONBs) are designated under the 1949 National Parks and Access to the Countryside Act, for the primary purpose of conserving and enhancing the natural beauty of the landscape. The Kent Downs AONB was designated in 1968 and is a landscape of national and international importance (International Union for Conservation of Nature (IUCN) Category V, Protected Landscape).
- 2.2 A secondary purpose of designation is to take account of the needs of agriculture, forestry and other rural industries and of the economic and social needs of local communities. Particular regard should be paid to promoting sustainable forms of economic development that in themselves conserve and enhance the environment. Whilst recreation is not an objective of designation, the demand for recreation should be met so far as this is consistent with the conservation of natural beauty.

- 2.3 The preparation and publication of an AONB management plan is a statutory duty placed on local authorities by the Countryside and Rights of Way Act 2000 (CROW Act). The "Kent Downs Area of Outstanding Natural Beauty Management Plan" (AONB Management Plan) was first published in 2004 and has been adopted by this and other Kent Councils. It is required to be reviewed at least every 5 years. This is the third review of that Management Plan. It is not a new plan.
- 2.4 For purposes of consistency in decision making, all 12 local authorities with land area in the Kent Downs AONB have adopted the same AONB Management Plan. This is the final version of the review of the AONB Management Plan which has been extensively consulted on and is now presented to this Committee for adoption.
- 2.5 The AONB Management Plan has the potential to improve the quality of life for residents of Maidstone living and working in and around the AONB through the conservation and enhancement of its landscape and supporting the social and economic wellbeing of communities. The management plan presented for adoption is the result of extensive participation and consultation. It has been redrafted and reflects the comments made by this Council, either in the form of strengthened wording, clarification, or through inclusion of terms in a new glossary. Additionally, it has been confirmed that the funding commitment by the Council would not be more onerous. The plan has also been amended following comments made by the Kent Downs AONB Joint Advisory Committee (JAC) at its meeting on the 26th January 2021 and by local authorities after this meeting.
- 2.6 In its formal observations, Natural England (NE) confirmed that the revised plan conforms with relevant guidance and the statutory requirements and represents good practice. The formal observation letter is attached at Appendix 16 for information.

AONB MANAGEMENT PLANS

- 2.7 Part IV of the CROW Act (2000) placed a statutory duty on constituent local authorities of AONBs to prepare and publish management plans for AONBs by 1 April 2004 and to review them at regular intervals. This report refers to the third review of the Management Plan, first adopted by this council in 2004.
- 2.8 Guidance for the production and review of management plans for AONBs has been provided by the Countryside Agency in its publication 'AONB Management Plans: A Guide' and subsequent management plan review guidance published by Natural England, the National Association for AONBs and Defra.

Review

2.9 The review process for the Kent Downs AONB Management Plan has been delayed for several reasons. Initially there was a question about the role of policies within the plan and consequently its consistency with the CROW Act

and subsequent guidance. This was resolved to the satisfaction of NE and the JAC. Once a draft plan was agreed for consultation this was delayed by purdah for the 2019 General Election and subsequently the impact of the first Covid-19 lock down. The formal public consultation took place in the summer and early autumn of 2020.

The revisions include making the Plan fit for the rapidly changing context and drawing on new evidence from the Government's Review of AONBs and National Parks. The Plan responds to:

- The national guidance and legislation for the preparation and review of AONB Management Plans.
- The findings of a wide ranging public and stakeholder consultation and engagement programme.
- The Government's 25 Year Environment Plan
- Expected EU exit and seeks to be fit for post exit Environmental Land
- Management Systems and the expected Agriculture and Environment Acts
- Biodiversity and environmental net gain
- The stronger emphasis in policy on the natural capital and ecosystems services approach
- Responding to the Climate and Environment declarations of many of the Local Authority partners
- Being fit to accommodate the findings of the Government's Landscape Review
- Responding to the findings of the Kent Growth and Infrastructure Framework, Environment Strategy and Draft Biodiversity Strategy.
- \circ $\,$ Being fit to accommodate the findings of the National Tree Strategy $\,$
- Aligning with the plans and policies of Local Authority and Defra family partners
- Providing relevant, up to date evidence and principles to assist Local Authorities in their functions.
- 2.10 There has been careful and thorough engagement and consultation leading to the revised management plan that is recommended for adoption. There has also been a statutory process which has included the production of a Strategic Environmental Assessment and Environment Report, a Sustainability Appraisal, an Equalities Impact Assessment and Habitat Regulations Assessment.
- 2.11 NE, the Government's advisors on Protected Landscapes, has been closely involved in the review process to ensure that the statutory process has been properly followed, and that the third revision of the Kent Downs AONB Management Plan represents good practice.
- 2.12 A participation and engagement process has been carried out involving over 1000 individuals and organisations who have an interest and role to take in the Kent Downs AONB. The process has included:
 - Meetings with officers and elected members from the AONB Local Authorities (through the JAC) with discussion and debate about the key

issues and opportunities they wish to see addressed in this Plan, and the way that policies need to be presented.

- An extensive engagement process linked to the celebration of the Kent Downs AONB 50th Anniversary.
- A series of 'expert opinion debate' meetings, presentations and discussion with a wide range of other key stakeholders including public bodies and voluntary organisations, parish councils, farmers and land managers to examine what is important, what are the key issues to them and solutions that the Management Plan can take forward.
- 2.13 A formal consultation process was supported by KCC's consultation team on behalf of the JAC. Copies of the draft third revision of the AONB Management Plan were distributed to the JAC and widely through the KCC consultation portal and contact lists which included relevant officers, parish councils, appropriate government agencies, public bodies, businesses, interest and amenity groups relevant to the Kent Downs as well as interested members of the public. Special efforts were made to contact and engage with 'hard to reach' groups. At its meeting on 8 September 2020 this Committee agreed the Council's consultation response to the draft AONB Management Plan which was passed on to the Kent Downs AONB Unit for consideration.
- 2.14 A good response was received with feedback and comments from over 140 individual respondents from the main groups of organisations and many members of the public. Summary findings included:
 - 92% of respondents strongly agree or tend to agree with the overarching vision for the Kent Downs AONB in 2030
 - 96% of respondents strongly agree or tend to agree that the Management Plan identifies what makes the area distinctive and special
 - 85% of respondents strongly agree or tend to agree that the key social and economic components have been identified
- 2.15 Following the consultation a final draft plan was circulated for comment to the JAC in December 2020 and reviewed by the JAC on 26 January 2021. Following the JAC meeting in January 2021 all local authorities were afforded a final opportunity to comment on the plan and this final adoption version of the plan reflects these comments.
- 2.16 Overall there has been strong and positive support for the AONB Management Plan revision. The various input and comments received formed the basis for amendments to the AONB Management Plan. In particular, the following amendments have been made:
 - The previous policies of the AONB Management Plan have been redefined as principles to be more consistent with the NPPF and Government guidance
 - The AONB Management Plan has been reframed to respond positively to the rapid growth trajectory identified for Kent in the Kent Growth and Infrastructure Framework

- There is greater focus on biodiversity recovery, wilding and naturebased solutions to climate change impacts
- A revised Landscape Character Assessment has been produced to support the development of the AONB Management Plan.
- The AONB Management Plan has been updated to reflect changes in guidance and new legislation such as the Agriculture Act
- The AONB Management Plan has been updated to reflect the findings of the Government's independent protected "Landscape Review" to consider the next steps for National Parks and AONBs in England (also known as the Glover Review)
- The AONB Management Plan has been updated to reflect changes resulting from the UKs exit from the EU and the potential substantial changes and opportunities this might bring, for instance in the renewed approach to farm and land management public payments
- The AONB Management Plan is more clearly positive on issues of diversity and inclusion
- The AONB Management Plan identifies how the AONB landscape and partnership can take an active part in the recovery from the impact of Covid-19

Conclusion

2.17 The Council is legally required to have an AONB management plan in place and to keep this under review. Together with the 11 other Kent Downs AONB authorities, the Council has worked with the Kent Downs AONB Unit to review the AONB Management Plan. All 12 local authorities with land area in the Kent Downs AONB are legally required to adopt an AONB Management Plan. The review has been carried out within the relevant guidance and statutory requirements and reflects the Council's aims and objectives and it is considered appropriate for the Council to adopt it.

3. AVAILABLE OPTIONS

- 3.1 Option A: Not to adopt the report's Recommendations. There is a statutory duty on constituent local authorities of AONBs to prepare and publish management plans for AONBs and to review them at least every 5 years. The current (second) revision of the AONB Management Plan ended in April 2019. Notwithstanding the various reasons for the delay to the current revision (see paragraph 2.9 above), the Council is presently in breach of its statutory duty.
- 3.2 Option B: To agree the adoption of the plan without approving delegated authority to make minor amendments could compromise the plan and frustrate the process as delays would be caused by the need for a further report to SPI to re-consider the plan again once the other 11 local authorities have agreed adoption.
- 3.3 Option C: To approve the adoption of the Kent Downs AONB Management Plan, attached at Appendices 1-15. Approving the recommendation will

ensure the Council complies with its statutory obligations. It will also aid the development planning decision making process.

4. PREFERRED OPTION AND REASONS FOR RECOMMENDATIONS

4.1 Option C is recommended. This option will help to ensure that the adoption of the Plan is timely and expedient.

5. RISK

- 5.1 The risks associated with this proposal, including the risks if the Council does not act as recommended, have been considered in line with the Council's Risk Management Framework. That consideration is shown in this report at sections 3 and 4.
- 5.2 The risks associated are within the Council's risk appetite and will be managed as per the Council's policy.

6. CONSULTATION RESULTS AND PREVIOUS COMMITTEE FEEDBACK

- 6.1 The consultation process was carried out by the Kent Downs AONB Unit and is outlined in paragraphs 2.12 to 2.16 above.
- 6.2 At its meeting on 8 September 2020 Strategic Planning and Infrastructure Committee agreed the Council's consultation response to the draft Kent Downs AONB Management Plan which was passed on to the Kent Downs AONB for its consideration.

6 NEXT STEPS: COMMUNICATION AND IMPLEMENTATION OF THE DECISION

6.2 Once the Management Plan text has been adopted by all 12 local authorities it will be published as a hard copy and in a digital version and deposited with the Secretary of State as required by the CRoW Act 2000.

7 **REPORT APPENDICES**

- Appendix 1: Kent Downs AONB Management Plan- Introduction
- Appendix 2: Kent Downs AONB Management Plan- Foreword
- Appendix 3: Kent Downs AONB Management Plan- 1. Kent Downs AONB

- Appendix 4: Kent Downs AONB Management Plan- 2. Management
- Appendix 5: Kent Downs AONB Management Plan- 3. Sustainable development
- Appendix 6: Kent Downs AONB Management Plan- 4. Landform and landscape character
- Appendix 7: Kent Downs AONB Management Plan- 5. Biodiversity Appendix 8: Kent Downs AONB Management Plan- 6. Farmed landscape
- Appendix 9: Kent Downs AONB Management Plan- 7. Woodland and trees
- Appendix 10: Kent Downs AONB Management Plan- 8. Historic, cultural and scientific heritage
- Appendix 11: Kent Downs AONB Management Plan- 9. The heritage coasts
- Appendix 12: Kent Downs AONB Management Plan- 10. Geology and natural resources
- Appendix 13: Kent Downs AONB Management Plan- 11. Quality of life and vibrant communities
- Appendix 14: Kent Downs AONB Management Plan- 12. Access, enjoyment and understanding
- Appendix 15: Kent Downs AONB Management Plan- Glossary
- Appendix 16: NE formal observation letter

8 BACKGROUND PAPERS

None

Introduction

An Area of Outstanding Natural Beauty (AONB) is exactly what it says it is: a precious landscape whose distinctive character and natural beauty are so outstanding that it is in the nation's interest to safeguard them.

AONBs represent only 18% of the land area of England and Wales. In this small proportion of the country it is the landscape that must come first. The Kent Downs is home to some of the most enchanting landscapes of southern Britain. Put simply, the purpose of this Management Plan is to set out the strategy to conserve and enhance the landscape and to bring forward the wider benefits to society that this work brings including supporting the sustainable development goals and enhancing health, well-being and creating the simple joy that beautiful landscapes can provide.

The Kent Downs Area of Outstanding Natural Beauty partnership has worked closely with many individuals and organisation to prepare and produce this revision of the Management Plan for this special place. We are grateful to the many people who have been involved in developing this Plan.

The Management Plan provides the strategic framework energy, direction and commitment for the future of the landscape and through the previous versions of the Plan, much has been achieved. Indeed the Kent Downs AONB partnership is recognised nationally as one of the most effective at securing resources to support the management of this fine landscape.

At the same time the pressures on this particular landscape have grown once again, Kent is facing unprecedented levels of development and change including the challenges of the climate and biodiversity crises.

Our response to this greater pressure and to the difficult financial environment is not to retreat to seeking merely to protect the Kent Downs; instead, this Plan is more ambitious for the landscape and seeks wider, stronger and more collaborative and inclusive partnerships to meet its positive objectives. The ultimate goal of the Management Plan remains to ensure that the natural beauty of the landscape and vitality of the communities in and around the Kent Downs AONB are recognised, valued and strengthened well into the future. We seek to do this in a way which enhances health and well-being, is inclusive and engaging and supports much needed sustainable growth and development especially in response to the Covid-19 pandemic.

We encourage you to take part, to work with us to conserve and enhance this most beautiful and most threatened landscape.

Chris Reynolds	
Chairman	

Nick Johannsen Director I am fortunate that England's Areas of Outstanding Natural Beauty are part of my Ministerial responsibilities. Whether it be rolling hills, sweeping coastline or a tranquil village, spending time in an AONB can stir the heart and lift the spirit.

This is a pivotal moment for all AONBs. The Government has set its ambition in the 25 Year Environment Plan which states clearly the importance of natural beauty as part of our green future, while AONBs retain the highest status of protection for landscape through national planning policy. Leaving the EU brings with it an opportunity to develop a better system for supporting our farmers and land managers, who play such a vital role as stewards of the landscape. The Government welcomes the Review of National Parks and Areas of Outstanding Natural Beauty led by Julian Glover - the first of its kind for generations - to ensure our designated landscapes can flourish in the years ahead.

In my visits to AONBs around the country, I have been struck by the passion of many people - farmers, volunteers, and hard-working staff - for the beautiful places they live and work. In this spirit I am delighted to welcome publication of this Statutory Management Plan for The Kent Downs AONB. It is significant that this plan will be delivered in partnership by those who value the Kent Downs. I would like to thank all those involved in preparation of this document, and wish you the best of success in bringing it to fruition.



1. The Kent Downs Area of Outstanding Natural Beauty

Contents

Summary of changes	2
1 Overview	2
1.1 A vision for the Kent Downs AONB in 2030	3
1.2 The special components, characteristics and qualities of the Kent Downs AONB	3
Dramatic landform and views; a distinctive landscape character	4
Biodiversity-rich habitats	4
Farmed landscape	4
Woodland and trees	on4
A rich legacy of historic and cultural heritage	5
The Heritage Coasts	5
Geology and natural resources	5
Tranquillity and remoteness	6
2 Quality of life in the Kent Downs	6
Vibrant communities	6
Access, enjoyment and understanding	6

Summary of changes for final draft

Note of changes following final comments from the Kent Downs AONB Joint Advisory Committee/ Jan/ Feb 2021

Overview

An Area of Outstanding Natural Beauty (AONB) is an exceptional landscape whose distinctive character and natural beauty are so precious that they are safeguarded in the national interest. The Kent Downs is recognised nationally and internationally for its quality and character. This is a landscape of drama and intimacy; there is diversity and contrast within the AONB; there are ancient places as well as the bright white of a new cliff fall, the quiet of a woodland walk, dramatic hills and tranquil valleys, birdsong, breath-taking views, dazzling wild flowers, stars at night and the crashing of waves. The landscapes of the Downs have been shaped by the combination of nature and human hands, creating a place that has inspired art and science; retains remarkable historic



places and patterns, internationally valued nature and is much valued by people. This is a distinctive, national landscape of outstanding quality and value.

1.1 A vision for the Kent Downs AONB in 2041

The first AONB Management Plan agreed a 20-year vision; while this 2004 vision remains fundamentally unchanged the context has changed markedly, with unprecedented growth predicted in Kent by the Kent Growth and Infrastructure Framework, adding around 25% to the population by 2031, just 10 years. The decline in biodiversity and impact of climate change which has been declared or recognised as an emergency by Parliament and most of the AONB partnership and there is a consensus that radical change is required by 2030 if we are to address these emergencies. The policy context that the AONB partnership is operating in is rapidly moving and in the light of this – while the partnership remains far sighted and ambitious for the AONB, with a long term overall vision for the landscape each section of the plan is re-focused order to spur impact and the achievement of the aims and principles of the plan in a 10 year period.

Our vision for the Kent Downs

In 2041... the qualities and distinctive features of the Kent Downs AONB, the dramatic south-facing scarp, far-reaching views, secluded dry valleys, network of tiny lanes, isolated farmsteads, churches and oasts, orchards, dramatic cliffs, the ancient woodlands and delicate chalk grassland along with the ancient, remote and tranquil qualities, are valued, secured and strengthened.

The Kent Downs has become a landscape where change supports the AONB's distinctive and valued features. Nature recovery, responses to development pressures and climate change have enhanced the Kent Downs landscape. The Kent Downs is greener, healthier, wilder and more beautiful, it is recognised and valued, enjoyed and cherished and its future conservation and enhancement is a certainty.

Strong, assertive leadership from the AONB partnership along with positive partnerships with organisations, civil society, local people and land managers act together with wider publics to recover, conserve, enhance, enjoy and promote a nationally and internationally recognised and valued landscape.

1.2 The special components, characteristics and qualities of the Kent Downs AONB

The rich landscape of the Kent Downs AONB, is made up of landscape components with special characteristics and qualities which together distinguish it as a landscape of national and international importance and underpin its significance and natural beauty. Often the setting of the Kent Downs has great value and was a principle reason for the Kent Downs AONB designation. The identified components, characteristics and qualities are consistently recognised and valued by the public, individuals, institutions, organisations and experts alike; the Covid-19 pandemic brought a new spotlight on the importance of contact with nature and beauty and places the National Landscapes in a key position for societal and economic recovery.

The landscape components of Kent Downs have been identified as:



Dramatic landform and views; a distinctive landscape character

The Kent Downs dramatic and diverse topography is based on the underlying geology. Key features comprise impressive south-facing steep slopes (scarps) of chalk and greensand; scalloped and hidden dry valleys, especially valued where they have a downland character; expansive plateaux; broad, steep-sided river valleys, and the dramatic, wild and iconic white cliffs and foreshore.

Breath-taking, long-distance panoramas are offered, often across open countryside, estuaries and the sea from the scarp, cliffs and plateaux. The dip slope dry valleys and river valleys provide more intimate and enclosed vistas.

The character of the Kent Downs is much valued; it arises from a distinctive, recognisable and pattern of elements in the landscape that make the Kent Downs particular and special as well as significant nationally and internationally.

Biodiversity-rich habitats

The unique landscapes of the Kent Downs create and contain a rich and distinctive biodiversity of local and often national or international importance. This landscape provides a home to several species that are largely or wholly confined to the Kent Downs in Britain.

Habitats found in the Kent Downs include chalk grassland and chalk scrub; woodlands (ancient woodland, veteran trees and wood pasture), traditional orchards and cobnut platts, chalk cliffs and the foreshore, chalk streams and wet pasture, ponds and spring lines; heath and acid grassland. Hedgerows and trees outside woodlands are key features of the landscape and serve an important wildlife function along with networks of linear features of shaws, flower-rich field margins and road verges.

The wildlife of the farmed landscape is special in the Kent Downs. Many key habitats are farmed and the Downs support some of the most important arable weed communities in Britain.

Farmed landscape

A long-established tradition of mixed farming has helped create and maintain the natural beauty of the Kent Downs. The pastoral scenery is a particularly valued part of the landscape. Farming covers around 64% of the AONB. Disconnected 'ribbons' of permanent grassland (shaves) are found along the steep scarp, valley sides, and on less-productive land having been created by grazing. Locally concentrated areas of orchards, cobnut plats (nut orchards), hop gardens other horticultural production are also present, their regular striate form can enhance the rise and fall of the land, increasingly widespread vineyards add to this ordered character.

Woodland and trees

The Kent Downs is one of Britain's most wooded landscapes. Broadleaf and mixed woodland cover around 23% of the Kent Downs and frame the upper slopes of the scarp, dry valleys and plateaux tops. Almost 70% of the woodlands are ancient woodland meaning they have been continuously present at least since at least 1600; they support nationally important woodland plant and animal species. Large areas of sweet chestnut coppice are present throughout the Downs. Woodland is a much-valued component of the landscape, the sights, changing colours, smells and sounds adding to the perceptual qualities of the landscape.



Individual, hedgerow, fine and ancient trees outside woodlands are a most important, characteristic and sometimes dramatic element of the landscape.

A rich legacy of historic and cultural heritage

Millennia of human activity have created an outstanding cultural inheritance and strong 'time depth' to the Kent Downs. In the original designation the characteristic villages, churches and castles are particularly noted and the historic settlement pattern remains an important distinctive component of the AONB. There are the remains of Neolithic megalithic monuments, Bronze Age barrows, Iron Age hill-forts, Roman villas, roads and towns, medieval villages and hamlets focused on their churches, post-medieval stately homes with their parks and gardens and historic defence structures from Norman times to the twentieth century.

Fields of varying shapes and sizes and ancient wood-banks and hedges, set within networks of droveways and sunken lanes have produced a rich historic mosaic, which is the rural landscape of today. Architectural distinctiveness is ever present in the scattered villages and farmsteads and oast houses, barns and other characteristic agricultural buildings, farmsteads, churches and historic country houses. The diverse range of local materials used, which includes flint, chalk, ragstone, timber, brick and peg tile, contributes to the character, colour, tone and texture of the countryside.

The AONB landscape has long been an inspiration to artists, scientists and leaders, from Shakespeare to Samuel Palmer, Darwin to Churchill and Turner to Moore; it was Toys Hill, in the Kent Downs, 'that inspired Octavia Hill to found the National Trust'. Today contemporary and more diverse publics are drawing their own inspiration from this extraordinary place. The inspiration that the landscape of the Kent Downs offers is not confined to the influential and famous, we know that a wide variety of people greatly value this place for many of the same reasons.

The Heritage Coasts

The Heritage Coasts either side of Dover, include the shoreline, marine flora and fauna cliffs, heritage features and adjacent downland. The White Cliffs form part of our national identity and display internationally important geological exposures, they form a soaring land and seascape of vast horizons of sea and sky extending westwards to the subtle crumbling Greensand and Clay cliffs of Folkestone.

The wildlife of the Heritage Coasts is internationally important, the clifftops consisting of nationally important chalk grassland and scrub, the cliff-faces supporting important breeding sea bird colonies including Fulmars, Rock Pipits, Lesser-black backed Gulls and the only Kent population of Kittiwakes. Seabirds wheeling high in the sky connect the sea and sky.

Geology and natural resources

The imposing landform and special characteristics of the Kent Downs is underpinned by its geology. This is also the basis for the considerable natural capital and natural resources which benefit society. These include the soils which support an important farming sector and can sequester carbon; soil represent and is important biodiversity resource in its own right. The water and the water resources which support rivers teeming with wildlife and offering enchanting landscapes. Hidden below the chalk is a significant aquifer providing 75% of Kent's drinking water and feeding the much-valued chalk



streams of the Downs. Fresh, clean air is experienced across the AONB and the vegetation patterns of the Downs are effective at removing air pollution.

Tranquillity and remoteness

Much of the AONB provides surprisingly tranquil and remote countryside – offering dark night skies, space, beauty and peace. Simply seeing a natural landscape, hearing birdsong, seeing and hearing the sea, watching stars at night or 'bathing' in woodland are important perceptual qualities of the AONB.

2. Quality of life in the Kent Downs

While not defined as characteristics and qualities of the landscape, the social and economic components of the Kent Downs are vital to the communities of Kent, the Kent Downs and beyond and key to its future conservation and enhancement.

Vibrant communities

The Kent Downs is a living, working landscape shaped and managed by people. The most up to date population estimate as shows a total population of 96,000. While changing in nature, many of the Kent Downs communities are strong and vibrant, assertively seeking to conserve and enhance the place that they live in. Surrounding the AONB are large, rapidly growing and increasingly diverse urban communities, the Kent Downs offer a greatly valued landscape of peace, beauty and space to breath.

Access, enjoyment and understanding

The Kent Downs is an easily accessible and charming landscape well provided with access opportunities; well over 1 million people live within a kilometre of the AONB boundary. There is considerable demand for access and recreation in the Kent Downs and providing this in a way which supports the special characteristics and qualities of the AONB is an increasingly important but challenging task; many site managers are reporting 'over-visiting' with sites being at and beyond their capacity on many occasions.

The AONB provides a public rights of way network four times as dense as the national average and there is a high relative density of bridleways and byways. Active user groups help to promote the sustainable management and use of the AONB for quiet countryside recreation.

Access to the Kent Downs AONB particularly through walking, cycling and riding provide demonstrable benefits to health and well-being at the same time visiting can support the local economy and services.

Improving the understanding and enjoyment of the AONB is an important task, without this the landscape may not be fully recognised, valued or enjoyed and its future conservation and enhancement may not be assured.

Public Perception of the Kent Downs

In the preparation of the 2004 Management Plan and its subsequent reviews, comments and engagement have been sought from many participants including local authorities, stakeholders, local residents and visitors to the AONB. A key issue was to confirm what is



most valued about the Kent Downs and what are the most important related issues and priorities in the view of respondents. The main consultation method used for the 2004 plan was a written questionnaire in the Kent Downs newspaper, *The Orchid*. Respondents could also complete an online questionnaire.

For this 2019/20 review the AONB Unit used the 'Head for the Hills' 50th anniversary celebrations of the Kent Downs AONB to reach a wider audience. Nearly 1000 individuals and organisations participated and, as in previous consultations, the special characteristics and qualities that formed the basis of the original AONB designation are still those most valued by people today.

Nb in final printed version this table will be presented in order of importance as per 2019 survey

Most important components of natural beauty in the Kent Downs AONB	2003	2008	2013	201
Chalk Downland	59%	74%	71%	70%
Woodland	52%	43%	41%	48%
Landform & Geology	45%	41%	34%	34%
Ancient Lanes and Paths	33%	47%	40%	45%
Orchards/Cobnut Platts	21%	17%	14%	12%
River Valleys	20%	21%	19%	13%
Hedgerows	20%	19%	18%	15%
Historic Settlements	17%	25%	24%	239
Mixed Farmland	14%	17%	12%	149
Dry Valleys	7%	7%	8%	119
Historic Parklands	6%	9%	7%	99
Most valued features of the Kent Downs AONB	2003	2008	2013	201
Scenery and Views	86%	83%	79%	749
Wildlife	49%	48%	39%	589
Peace and Quiet	46%	49%	39%	459
Outdoor Recreation	33%	10%	12%	169
Villages and Village Life	32%	32%	29%	219
		17%	14%	
0	24%			
Historic Buildings Dark Skies	n/a	6%	7%	139 129
Dark Skies Amenities	n/a 10%	6% 8%	7% 7%	129 49
Dark Skies Amenities Available Local Produce	n/a 10% 7%	6% 8% 8%	7% 7% 5%	129 49 69
Dark Skies Amenities Available Local Produce Visitor Attractions	n/a 10% 7% n/a	6% 8% 8% n/a	7% 7% 5% 7%	129 49 69 49
Dark Skies Amenities Available Local Produce Visitor Attractions PROW Network	n/a 10% 7% n/a n/a	6% 8% 8% n/a 41%	7% 7% 5% 7% 45%	12° 4° 6° 4° 47°
Dark Skies Amenities Available Local Produce Visitor Attractions	n/a 10% 7% n/a	6% 8% 8% n/a	7% 7% 5% 7%	129 49 69 49 479
Dark Skies Amenities Available Local Produce Visitor Attractions PROW Network	n/a 10% 7% n/a n/a	6% 8% 8% n/a 41%	7% 7% 5% 7% 45%	12° 4° 6° 4° 47°
Dark Skies Amenities Available Local Produce Visitor Attractions PROW Network Locally Distinct Highways Priorities for Action Prevention of Illegal Activities	n/a 10% 7% n/a n/a n/a 56%	6% 8% 8% 1/2 1% 77%	7% 7% 5% 7% 45% 3% 7%	12° 4° 4° 4° 2° 62°
Dark Skies Amenities Available Local Produce Visitor Attractions PROW Network Locally Distinct Highways Priorities for Action	n/a 10% 7% n/a n/a n/a	6% 8% 8% n/a 41% 1%	7% 7% 5% 7% 45% 3%	12° 4° 6° 4° 47° 2°



Conserving Tranquillity	38%	36%	43%	59%
Preventing Loss of Historic Buildings	8%	22%	20%	22%
Management of Equine Land Use	n/a	8%	5%	4%
Information about Access to Countryside	2%	10%	15%	8%
Information on Features of AONB Landscape	12%	8%	2%	7%
More organised events	9%	6%	8%	5%
Research and Response to Climate Change	n/a	12%	7%	12%
Access	n/a	n/a	4%	n/a
Action Needed to Improve Enjoyment of AONB				
Encourage farmers to use more environmentally				
friendly techniques	45%	39%	44%	52%
Improve Sustainable Transport	23%	39%	38%	32%
Ensure Peace and Quiet	29%	64%	50%	50%
Greater Emphasis on Development Control	27%	34%	43%	39%
Getting Out and About	23%	14%	13%	15%
Better Information on Wildlife in Area	22%	9%	10%	13%
More Information on Where to Go in AONB	20%	17%	21%	17%
Improve or Increase Visitor Facilities	16%	17%	15%	12%
More Information on Local Produce	11%	11%	12%	9%
Highways Management that respects sensitivity				
of AONB	n/a	23%	22%	27%
Control of Light Pollution to Protect Dark Night				
Skies	n/a	19%	18%	26%

Figure 1.1 'Have Your Say' Survey Results 2003-2019

In addition to the AONB Survey, the Kent Downs AONB partnership participates in the Kent Environment Strategy Public Perception Survey (2018) which demonstrates that 97% of Kent respondents felt that the countryside was either important or very important to them with over 80% using the countryside at least once a fortnight; for many people walking, benefits to their children, loving nature were important motivators, the most important elements of the Kent countryside were woodlands, rivers and lakes, undeveloped coast, low lying hills and wildflower grasslands, all important components of the Kent Downs AONB.



2. The Management of the Kent Downs AONB

Contents	
Summary of changes	8
1. Our vision	9
2.1 The Kent Downs in context	9
2.1.1 Areas of Outstanding Natural Beauty	9
2.1.2 International recognition	10
2.1.3 National legislation	11
2.1.4 The Kent Downs AONB	12
2.1.5 Definition of natural beauty and landscape	13
2.2 Management planning for AONBs	14
2.2.1 The role of this management plan revision	14
2.2.2 The status and role of management plan principles	15
2.2.3 A Duty of Regard	15
2.2.4 Who is the plan for?	15
3. The role of the Kent Downs AONB partnership	16
4 The management of the Kent Downs AONB - issues opportunities and threats	
5 The management of the Kent Downs AONB - aims	
6 The management of the Kent Downs AONB - principles	

Summary of changes

Note of changes following final comments from the Kent Downs AONB Joint Advisory Committee/ Jan/ Feb 2021

Aim 2 has been amended as agreed at the January '21 JAC meeting

MMP2 – reworded so that it is in keeping NPPF/PPG that the AONB is a material consideration in plan making and decision taking.



Our vision for the management of the Kent Downs AONB

In 2031... the Kent Downs AONB is widely recognised and greatly valued. It is a landscape cherished and held in the highest esteem by those who visit, live and work there and nearby as well as by those who influence its future. Residents and visitors know where the AONB is and they understand its character and qualities and support and help deliver the purposes of its designation. The Kent Downs AONB partnership is acknowledged, supported, funded and equipped to be the main and an influential and effective advocate, convenor and champion for the AONB. A diverse range of individuals and organisations are delivering positive action on the ground and are collaboratively engaged in the partnership and management planning. The AONB partnership is engaging and open about the conservation and management of the AONB.

2.1 The Kent Downs in context

2.1.1 Areas of Outstanding Natural Beauty

The 46 Areas of Outstanding Natural Beauty (AONB) in England, Wales and Northern Ireland cover approximately 1/8th of the land surface. In England 33 AONBs amount to 15% of the total land area. They vary greatly in landscape character and size ranging from the smallest, the Isles of Scilly (16sq. km) to the largest, the Cotswolds (2,038 sq. km). In Kent, the High Weald and Kent Downs AONB cover around a third of the county's land area.

The distinctive character and natural beauty of AONBs make them some of the most special and cherished places in Britain. AONBs are living, working landscapes that contribute some £16bn every year to the national economy. Although home to less than half a million people (under 2% of England's population), over two thirds of England's population live within half an hour's drive of an AONB and at least170 million people visit English AONBs every year, spending in excess of £2bn.

Together with National Parks, AONBs represent our most outstanding landscapes; unique and irreplaceable national assets, each with such distinctive character and natural beauty that they are recognised internationally as part of the global protected areas family to be managed in the interest of everyone – local residents, businesses, visitors, and the wider public - and protected for future generations.





Figure 2.1 National Parks and Areas of Outstanding Natural Beauty in England

2.1.2 International recognition

Areas of Outstanding National Beauty are recognised and classified by the International Union for Conservation of Nature (IUCN). Along with National Parks and Heritage Coasts the AONBs in England and Wales fall into Category V – Protected Landscapes/ Seascapes. These are defined as a 'protected area where the interaction of people and nature over time



has produced an area of distinct character with significant ecological, biological, cultural and scenic value: and where safeguarding the integrity of this interaction is vital to protecting and sustaining the area and its associated nature conservation and other values.' The IUCN primary objective for Category V Protected Landscapes is 'to protect and sustain important landscapes/seascapes and the associated nature conservation and other values created by interactions with humans through traditional management practices.'

Until recently, the AONB designation was regarded (together with that of UK National Parks) as an anomaly in the international protected area system which prioritised 'naturalness' as a criterion of value. In the last quarter-century, however they have come to be recognised, particularly within Europe, as leaders in the move towards area-based sustainable development. AONBs, in particular, as 'working' landscapes, lead the way in pioneering new approaches to integrated countryside management based on voluntary partnerships engaging and working with local communities to secure common goals.

2.1.3 National legislation

The National Parks and Access to the Countryside Act 1949 legislated for the designation of AONBs and National Parks. Their purpose was to be similar – to conserve and enhance natural beauty. The Countryside Commission further defined the purpose of AONB designation in a statement of 1991.

Purpose of AONB designation...

'...is primarily to conserve and enhance natural beauty'.

'In pursuing the primary purpose of designation, account should be taken of the needs of agriculture, forestry, and other rural industries and of the economic and social needs of local communities. Particular regard should be paid to promoting sustainable forms of social and economic development that in themselves conserve and enhance the environment".

'Recreation is not an objective of designation but the demand for recreation should be met so far as this is consistent with the conservation of natural beauty and the needs of agriculture, forestry and other uses.'

Areas of Outstanding Natural Beauty: A policy statement (Countryside Commission, CCP 356, 1991, p. 5).

Various Acts progressively strengthened the legal framework for AONBs; the Countryside and Rights of Way Act 2000, revised and partially replaced the AONB provisions of the 1949 Act, including a requirement that a management plan be prepared for each AONB and reaffirms the primary purpose (Section 82). In the case of the Kent Downs AONB (and others covered by more than one local authority), the management plan must be prepared by the local authorities acting jointly, it is the AONB Unit which takes forward this work with and for the Local Authorities.

Four common national aims unite AONBs partnerships and management plans:

• Conserve and enhance the natural and cultural heritage of the UK's AONBs ensuring they meet the challenges of the future.



• Support the economic and social well-being of local communities in ways which contribute to the conservation and enhancement of natural beauty.

• Promote public understanding and enjoyment of AONB landscapes and encourage people to conserve and enhance them.

• Value, sustain and promote the benefits that AONBs provide for society including clean air and water, food and carbon storage.

2.1.4 The Kent Downs AONB

The Kent Downs AONB is a nationally important landscape and one of the most enchanting parts of southern England. The AONB was designated in July 1968; it covers 878sq.km (326 sq. miles) stretching from the Surrey/Greater London border to the Strait of Dover. Aside from a small area within the London Borough of Bromley, the AONB lies wholly within the county of Kent and covers around 23% of the total land area of the county. It rises to an altitude of 250m above sea level at its highest point at Toy's Hill south of Sevenoaks, and is crossed in three places by the river valleys of the Darent, the Medway and the Stour, all flowing northwards.

The Kent Downs are the eastern half of the North Downs ridge of chalk stretching from Farnham in Surrey to the English Channel. The western half of the chalk ridge lies within the Surrey Hills AONB, which adjoins the Kent Downs. The same ridge of chalk reappears on the French side of the Channel, where it lies within the Parc Naturel Régional des Caps et Marais d'Opale. In Kent, the North Downs, along with part of the Greensand Ridge and Lympne Escarpment form the Kent Downs AONB.

The Kent Downs is the eighth largest AONB in England and Wales, and administratively one of the most complex falling within twelve local authorities and lying partly or wholly within 137 parish council boundaries.

When the Kent Downs were confirmed as an AONB, the overall remarks of the designation committee were summarised as:

"The scarp slope and dry valleys of the Kent Downs are the main target for designation, particularly where they retain a downland character, that woodlands are highly valued throughout the designated area and particularly on the scarp slope and dry valley sides, and that other qualities of note are views from the escarpment, pastoral scenery, parklands, villages, churches and castles."

The boundary of the Kent Downs AONB was drawn over 50 years ago, over time a variety of requests to extend the boundary have been submitted but the view of the Joint Advisory Committee has been to hold off from formally promoting boundary reviews until the process for extension has been simplified, despite the merits of extension (the body currently responsible for designation and boundary reviews is Natural England). Simplifying boundary extensions is a recommendation of the Government's Landscape Review which might create the opportunity to extend the AONB in the future (the Review also recommends a new National Landscape Service which would take responsibility for the designation process).



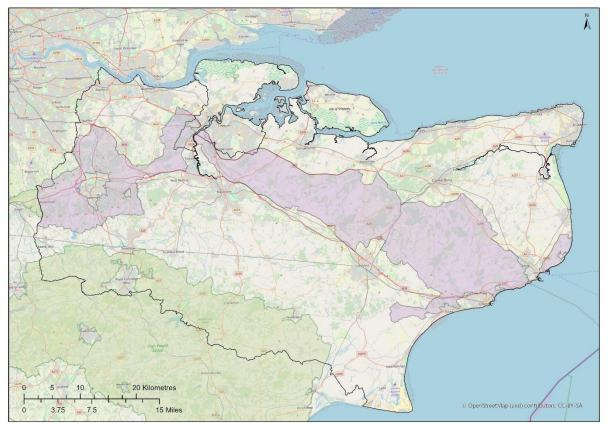


Figure 2.2 Kent Downs AONB Boundary

2.1.5 Definition of natural beauty and landscape

The term 'natural beauty' remains at the heart of the purpose of AONB designation. Part IV of the 2000 Act provides the following definition of natural beauty:

"Any reference in this Part to the conservation of the natural beauty of an area includes a reference to the conservation of its flora, fauna, geological and physiographical features". Countryside and Rights of Way Act 2000, section 92.

The term 'natural beauty' was always intended to embrace more than just the visual or scenic elements of the landscape and the definition has been updated and broadened to include historic and cultural heritage. Government agency guidance specifically on AONBs provides a useful non-technical definition:

"Natural beauty is not just the look of the landscape, but includes landform and geology, plants and animals, landscape features and the rich history of human settlement over the centuries."

(Areas of Outstanding Natural Beauty: A guide for AONB partnership members – Countryside Agency, CA24, November 2001)

The Natural Environment and Rural Communities Act 2006 (NERC): Section 99 formally clarifies in law that the fact that an area consists of or includes land used for agriculture or woodlands, or as a park, or 'any other area whose flora, fauna or physiographical features



are partly the product of human intervention in the landscape' does not prevent it from being treated, for legal purposes 'as being an area of natural beauty (or of outstanding natural beauty).'

At the core of the secondary purpose of AONB designation is the understanding that the landscape is not just scenery, but it is the result of the historic and on-going interaction between people and place. Social and economic activity that contributes to the landscape and natural beauty is fundamental to shaping the future of the AONB.

The important link between people and place is emphasised in the European Landscape Convention (Council of Europe) where landscape is defined as "an area, as perceived by people, whose character is the result of the action and interaction of natural and/or human factors". The convention, ratified by the UK in 2006, also recognises that "the landscape is an important part of the quality of life for people everywhere; in urban areas and in the countryside, in degraded areas as well as in areas of high quality, in areas recognised as being of outstanding beauty as well as everyday areas".

2.2 Management planning for AONBs

In recognition of the national and international importance of AONB landscapes the Countryside and Rights of Way Act 2000 required relevant Local Authorities to jointly prepare, publish and subsequently review a Management Plan. It is required that the Plan (as a whole) formulates their policy for the management of the AONB and for carrying out their functions in relation to it. The Management Plan is essentially about conserving and enhancing the natural beauty of the AONB, the statutory purpose of the designation, but it is widely scoped partly because of the complexities of what is included in 'landscape' and 'natural beauty' and also to respond to the wide variety of functions Local Authorities are responsible for.

Increasingly the Management Plan is designed to enhance the beauty and character as well as the quality of the landscape, the essential services the landscape provides to society and should be seen as a part of a suite of Management Plans for all of the National Landscapes which together make up a strategic resource for the nation.

2.2.1 The role of this management plan revision

The first statutory Kent Downs AONB Management Plan was adopted in April 2004. This is the third revision. In their formal observations the Countryside Agency and subsequently Natural England recognised the Kent Downs AONB Management Plan and its early reviews as representing 'exemplary' and 'best practice'.

This revised Management Plan is based on the original plan and its subsequent revisions. It justifies and details the aims and principles for the conservation and enhancement of the Kent Downs AONB. It has been prepared by the Kent Downs AONB Unit and Joint Advisory Committee (JAC) for, and on behalf of, the twelve local authorities that have land within the Kent Downs, thus fulfilling part of their statutory obligations.

The public consultation on this plan was extensive and took place during the 2020 Covid-19 Pandemic. Feedback from businesses, individuals and organisations was generally that the experience of the Pandemic made the vision aims and policies of the AONB Management Plan ever more important and urgent.



2.2.2 The status and role of management plan principles

The overarching aim of this Management Plan is to achieve the purpose of AONB designation.

The scope of the CRoW Act was wide for AONB Management Plans requiring policy both for the management of the AONB and for the Local Authorities to carry out their many functions. As part of this review process the Joint Advisory Committee has recommended that the approach of the plan is altered to recognise that the Management Plan as a whole represents their Policy (to be consistent with the CROW Act 2000 and PPGs). With this in mind what were described as 'Policies' in previous versions of the plan are now described as 'Principles'; some previous Policies have been removed so as not to repeat national policy.

The Management Plan does not and cannot formulate land use planning policies but provides evidence to assist in the policy and decision-making process in planning. The status of the Management Plan combined with the thorough process of Management Plan making and review means that the AONB Management Plan is a material consideration in planning matters and should be afforded weight in decisions. The Planning Practice Guidance confirms this, stating that 'AONB Management Plans may contain information which is relevant when preparing plan policies, or which is a material consideration when assessing planning applications'.

2.2.3 A Duty of Regard

The strengthened status of AONBs through the CRoW Act has brought commitments from a wide range of organisations – including those who are not directly involved in the AONB partnership. Section 85, Part IV of the CRoW Act requires all public bodies, statutory undertakers and relevant authorities to demonstrate that they have taken account of the purposes of the AONB in their decision making.

The Kent Downs AONB partnership has prepared a series of guidance documents, which support the Management Plan and inform and provide practical ways for organisations and individuals to implement their Duty of Regard.

In support of the Duty several Public Bodies and Statutory undertakers have either signed Joint Accords or have developed practical projects to deliver the conservation and enhancement of Natural Beauty on the ground. Notable amongst these are the Forestry Commission, Natural England and UK Power Networks.

2.2.4 Who is the plan for?

First and foremost, the Management Plan belongs to the AONB local authorities – the plan provides the vision, aims and principles that formulates their policy for the management of the AONB and for carrying out their functions in relation to it.

Second, this Management Plan is for all the government agencies, statutory undertakers, utilities and public bodies which have a 'duty of regard' (under S85 of the CRoW Act 2000)



for the purposes of the AONB designation in their functions and operations. All public bodies and relevant authorities have to demonstrate that they have taken into account the purposes of the AONB designation in all their functions within the area. This Management Plan will inform, guide and influence that process.

Finally, and importantly, this is a plan for everyone who cares for, manages or whose work might affect the AONB as well as for those who live, work or play in the Kent Downs. The impact and difference that can be made by farmers, land managers, individuals, countryside management organisations, and community and voluntary organisations, when viewed as a whole is critical to the future of the Kent Downs. We intend that this Management Plan is practical and relevant to a wide and diverse range of individuals and organisations, and that it will help advise and influence activities, decisions and the perception people have of the Kent Downs.

3. The role of the Kent Downs AONB partnership

Within an area as large and varied as the Kent Downs, there are many hundreds of individuals and organisations which have a role in managing the landscape, supporting local business and communities and enabling quiet recreation.

Together the Kent Downs AONB partnership plays a central, pivotal and convening role in realising the strategic vision for the Kent Downs AONB and overseeing the Management Plan.

The Joint Advisory Committee (JAC) for the Kent Downs AONB was established in July 1997 and is at the heart of the partnership. JAC membership includes the twelve local authorities who have joint responsibility to prepare and review the Management Plan, namely: Ashford, Bromley, Canterbury, Dover, Gravesham, Kent, Maidstone, Medway, Sevenoaks, Folkestone and Hythe, Swale and Tonbridge & Malling; as well as Natural England. Additional advisory members are the Environment Agency, Country Land and Business Association (CLA), the National Farmers Union (NFU), Visit Kent, The Kent Association of Local Councils (KALC) and Action with Communities in Rural Kent (ACRK).

An Executive of JAC representatives and some outside advisors has assisted in steering the work of the Kent Downs AONB Unit. At a much larger scale, an occasional Kent Downs Forum is held for a wider audience, to discuss current issues and gain input and advice.

The AONB Unit is employed through and hosted by Kent County Council and works on behalf of Government and the JAC to carry out the preparation and review of the Management Plan, to advocate its vision, aims and principles and work in collaborative partnerships to deliver a range of actions described in the Action Plan.

The objective of the JAC is to ensure that the AONB Unit is effective, efficient and authoritative, recognised and valued by partners and policy makers as a professional body securing the purposes of the designation, delivering significant added value and enabling action on the ground.

The approach of the AONB Unit is to:

• Build knowledge and partnerships in order to inform and realise the ambitions of the



Management Plan.

• Deliver great value to partners, providing authoritative advocacy, advice and support, catalysing activity amongst existing organisations and leading where appropriate.

• Carry out a timely, inclusive and authoritative review of the AONB Management Plan on behalf of Local Authorities.

• Lead on the delivery of the AONB Management Plan and generate partnerships and collaboration in support.

• Build capacity, motivation and professionalism and retains expertise and high quality, highly motivated staff.

• Actively seek finance, partnerships and other resources to support the delivery of the Management Plan.

In doing this the Unit retains the highest standards of business management and relates positively and openly with partner organisations, individuals, businesses and civil society.

Defra and local authority partners provide essential funding to support the AONB Unit to enable it to fulfil its role in the wider AONB partnership.

Together the JAC, its Executive and the Unit form the Kent Downs AONB partnership.

The Government's **Landscape Review** made several recommendations about the future governance, funding and staffing arrangements for both AONBs and National Parks, these seek to ensure that AONBs in particular had sufficient resources to meet the objectives of the designation, improve efficiency and collaboration, strengthen participation and inclusion and enhance delivery. In addition the impact of the Covid-19 have been substantial on the health and wellbeing of society as well as the economy and has placed a new focus on the role of the AONB in recovery. In the light of the findings of the Landscape Review and the need to support the recovery from Covid-19 pandemic it is expected that the behaviours, values and culture of the AONB partnership, its governance and the funding arrangements of the Kent Downs AONB will be reviewed in the plan period.

'Today, we have a system [in England] which is fragmented, sometimes marginalised and often misunderstood. Indeed it is not really a system at all, but 10 National Parks, who do not always work together effectively, and an entirely separate network of 34 less powerful Areas of Outstanding Natural Beauty (AONBs). They have different purposes from National Parks, vastly less money, but sometimes greater pressures; and yet cover areas that are more visited, sometimes more biodiverse and are just as beautiful.'

The AONB partnership's role in planning policy and decisions

Planning and development issues have a fundamental impact on the statutory purposes of AONB designation; until the CRoW Act 2000, the land use planning system was the main mechanism by which AONBs were protected, conserved and enhanced.

Within the context of the National Planning Policy Framework and planning legislation, the Kent Downs AONB partnership has agreed to take on a limited land use planning role, in summary this is to:



- Provide design guidance in partnership with AONB Local Authorities.
- Comment on forward/strategic planning issues e.g. Local Plans.
- Involvement in development management only in exceptional circumstances, e.g. in terms of scale and precedence.
- Provide planning advice/comments on development management in other cases at the request of a Kent Downs AONB Joint Advisory member and /or local authority Planning Officers and Government.

This Management Plan is required by the legislation to 'formulate the local authority policy for the management of the AONB and for carrying out their functions in relation to it'. The planning function of Local Authorities is a critical way to conserve and enhance the Kent Downs.

Delivering in partnership and developing wider collaboration

Much that has been achieved since the publication of the first Kent Downs Management Plan has been through the many partners who work on the ground in the AONB. The Kent Downs AONB partnership is recognised nationally as one of the most effective at securing activity and resources in support of the Management Plan and its principles; this revision recognises that even greater benefit could be generated through larger scale and more broadly scoped collaborative partnerships working across sectors, seeking greater inclusion and diversity and at a landscape scale, including working beyond the boundary of the Kent Downs, for example for landscape scale conservation, projects and programmes which benefit populations outside the AONB and for the Nature Recovery Network.

4 The management of the Kent Downs AONB – issues opportunities and threats

The Governments Landscape Review has provided an overarching evidence-based assessment of the issues opportunities and threats affecting the management of our National Landscapes, they are recognised and supported by the Kent Downs AONB Joint Advisory Committee and so this plan does not repeat them here. The local response to the Review will be framed by the vision, aims and principles of this plan.

5 The management of the Kent Downs AONB - aims

A landscape in which:

1. In line with the findings and recommendations of the Government's Landscape Review the partnership leading the conservation and enhancement of the landscapes of the Kent Downs is effective and influential, properly resourced, suitably representative and has powers which are fit for purpose.



- 2. The AONB partnership provides leadership and direction for the future conservation and enhancement of the AONB within the context of the Kent Downs AONB Management Plan and is open to the views of all people, is adaptive and flexible to change.
- 3. The AONB partnership provides leadership and direction for the future conservation and enhancement of the AONB within the context of the Kent Downs AONB Management Plan.

6 The management of the Kent Downs AONB - principles

- MPP1 The Kent Downs AONB Management Plan and its supporting documents, supported by a strong partnership approach, will be pursued as the primary means to develop, co-ordinate and promote the management, conservation and enhancement of the Kent Downs AONB.
- MMP2 The Kent Downs AONB is a material consideration in plan making and decision taking, and so local authorities will give a high priority to the AONB Management Plan vision, aims, principles and actions in Local Plans, development management decisions, planning enforcement cases and in taking forward their other relevant functions.
- MPP 3 The development of strong, diverse working partnerships and landscape scale collaborations to implement the vision, aims and principles of the Kent Downs AONB Management Plan will be pursued.
- MPP4 Collaborative working partnerships and initiatives with other National Landscapes and the implementation of the findings of The Landscape Review will be pursued.
- MPP5 The involvement and engagement of diverse interest groups in decisions about and affecting the Kent Downs AONB future will be pursued.
- MPP6 The preparation and review of the Management Plan, advocacy of its vision, aims and principles and work in partnership to deliver the actions described will be pursued through a properly resourced Kent Downs AONB Unit supported technically and financially by the local authorities.



3. Sustainable Development

Contents

ooment	5	
Summar	<u>y of changes</u>	
3. Our vi	<u>sion</u>	
<u>3.1 Ov</u>	<u>erview</u>	
<u>3.1.1</u>	I The Sustainable Development Goals	
<u>3.1.2</u>	2 Sustainable Development in the Kent Downs AONB	
<u>3.1.3</u>	<u>3 Unprecedented growth and development pressures</u>	
<u>3.1.4</u>	<u> 1 Cumulative Change</u>	
<u>3.1.5</u>	5 The London City Region	
<u>3.2</u>	Guiding themes	
<u>Natu</u>	Iral Capital and the provision of ecosystem services	
Clim	ate Change in the Kent Downs	
<u>A lar</u>	ndscape led approach, local character and qualities	
Inter	nded Net Gain	
Gree	en infrastructure provision	
<u>3.3</u>	Recurrent themes	
Tran	quillity and remoteness	
<u>Setti</u>	ng	
Desi	gn and materials	
Mitig	jation	
<u>3.4</u>	Sustainable development – main issues, opportunities and threats	
	Sustainable development – aims	
3.6	Sustainable development – principles	
		-

Summary of changes

Note of changes following final comments from the Kent Downs AONB Joint Advisory Committee/ Jan/ Feb 2021

The revised description of a Landscape Led approach has been included – this was discussed at the JAC meeting in Jan '21



It has been noted that the Government's 'standard method' which uses a formula to identify the minimum number of homes expected to be planned for, increases Kent and Medway's housing need, compared to the Kent Growth and Infrastructure framework.

Specific reference to use of land bridges mentioned in SD 12 following request of highway authority.

3. Our vision for sustainable development in the Kent Downs AONB

In 2031 ... the principles and goals of sustainable development are at the heart of the management of the Kent Downs. Change reinforces and enhances the characteristics, qualities and distinctiveness of the Kent Downs and benefits its communities and economy. While the surrounding urban areas have expanded considerably, innovative management techniques and policy approaches successfully address the pressure and opportunities presented by growth to the landscapes of the AONB. Through landscape scale restoration, conservation and enhancement the Kent Downs has a key role in mitigating and balancing any negative environmental impacts of the significant growth that Kent has (and continues to) experience.

The impacts of climate change are being felt but the mitigation and adaptive responses taken are landscape led, effective and carefully chosen to enhance the characteristics, qualities and distinctiveness of the landscape rather than detracting from them. The natural capital and ecosystems service provision of the Kent Downs has been enhanced. Important areas of tranquillity have been identified, protected and expanded and provide 'oases of calm'.

The Kent Downs landscape and partnership take an important and appropriate role in the economic and societal recovery from Covid-19.

3.1 Overview

Achieving sustainable development is an overarching principle for much national and international policy. The UN General Assembly defined sustainable development as meeting the needs of the present without compromising the ability of future generations to meet their own needs.

3.1.1 The Sustainable Development Goals

The 2030 Agenda for Sustainable Development is a historic global agreement to eradicate extreme poverty, fight inequality and injustice and leave no one behind. Agreed by world leaders at the UN in 2015, the 17 Sustainable Development Goals (SDGs) succeed the Millennium Development Goals (MDGs). The SDGs are universal with all signatories expected to contribute to them internationally and deliver them domestically. This Management Plan is underpinned by and contributes towards delivery of the United Nation's Sustainable Development Goals; the Plan contributes locally to some of the ways that the UK Government is supporting the delivery of the Sustainable Development Goals domestically.

3.1.2 Sustainable Development in the Kent Downs AONB

Sustainable development has economic, social and environmental dimensions. In the



context of the Kent Downs Area of Outstanding Natural Beauty, sustainability should be judged widely and in accordance with the sustainable development goals but with a focus on the purposes of the AONB designation.

Applying this to the local circumstances of the Kent Downs, particular attention should be given to the special characteristics and qualities of the area and supporting a landscape led approach. These in turn help to apply to a variety of plans, strategies and policy frameworks so that proposals in or affecting the AONB can be judged. The protection afforded to the AONB should be commensurate with the national and international status of the area and give appropriate weight to the AONB's importance.

To assist this process, this management plan identifies the special characteristics and qualities of the Kent Downs landscape and provides an updated description of the landscape character of the area. In this context, key issues, threats and opportunities are identified along with a vision, aims and principles which respond to them. Strategic issues are identified in this section of the plan these are: over-arching 'guiding themes' (3.2) arising from the purposes of designation the context of the natural capital approach and the need to respond to climate change and ecological loss, and 'recurrent themes' (3.3) which arise frequently across the topics in this plan. These themes will be considered first when considering projects, proposals, policies and local authority functions, before turning to specific sections later in the management plan. In the absence of local criteria-based policies, the intention is that this management plan's vision, aims and principles will provide helpful evidence to assist with decision making.

3.1.3 Unprecedented growth and development pressures

The position of the Kent Downs, close to London, mainland Europe, major urban centres and growth areas means that the Kent Downs AONB, perhaps more than any other of Britain's protected landscapes – AONBs, Heritage Coasts or National Parks, has experienced and is experiencing severe development pressure. Evidence from a Defra commissioned review of growth and development in AONBs carried forward by Prof. Bibby (University of Sheffield) shows the Kent Downs AONB as being an 'outlier' in the amount of growth it has accommodated '*The Kent Downs AONB stands out as an area which has experienced major, but expected, change, showing a rate of urban growth of almost 10%.pa, with the urban area spreading by 14 ha over the decade' (2014 unpublished) the population of the Kent Downs has increased by 3% in the previous plan period.*

The Kent Growth and Infrastructure Framework (2018 update) prepared by a wide partnership of Local Authorities at the County level has identified an unprecedented level of planned growth in Kent in the period 2011 to 2031, this includes a 24% growth in the number of homes (additional 178,600) and a 23% growth in the number of people (additional 396,300); there is an increase of 21% of jobs (additional 170,300) planned. It should be noted that the Government's 'standard method' which uses a formula to identify the minimum number of homes expected to be planned for, increases Kent and Medway's housing need, compared to the Kent Growth and Infrastructure framework.

It is the scale and pace of change which was the primary reason that the Kent Downs AONB Joint Advisory Committee decided to shorten the immediate vision period of the AONB Management Plan from 20 to 10 years; so that the plan responds effectively to the immediate issues of growth, biodiversity loss and climate change.



The issues of growth, urbanisation and development present a variety of opportunities and threats. New transportation infrastructure including strategic trans-European highways, High Speed Rail, the proposed Lower Thames Crossing, communications infrastructure and housing, as well as the pressures of intensive agriculture and forestry, increased recreational use and illegal activities such as fly tipping and off road driving, loss of tranquillity, landscape character and qualities can detract significantly from this important landscape.

An important role of the management plan is to achieve the management and mitigation of the detracting pressures on the landscape and to do so with ambition and at a scale to match the threat – good examples include the creation of land bridges which can mitigate the very significant negative impacts on the AONB from major roads and provided ecological connections. At the same the approach of the Management Plan is to seek a positive exchange of goods and services between the Kent Downs and the surrounding urban areas. Despite the intense pressure experienced in the Kent Downs, it is still true that the AONB has largely retained its character and qualities. Community based, focused projects have shown the real benefit of sustainable development approaches.

The development pressures experienced in the Kent Downs AONB are specifically referenced in the Government's Landscape Review describing the Kent Downs (and High Weald) as:

'especially large AONBs which cross multiple local authority boundaries and under particular development pressure,'

3.1.4 Cumulative Change

Against this backdrop of large-scale development, there is continual pressure for small-scale development and change creating a cumulative impact on the special character and qualities of the AONB. The landscape character assessment review of the Kent Downs continually picked up small scale poorly designed or inappropriately located, housing development, detracting influences from recreational land management, such as golf courses, equine facilities and visitor attractions, poor boundary treatments, badly designed highways, water and telecoms infrastructure, each individually small impact taken cumulatively is progressively diminishing the qualities and character of the AONB at a strategic scale. At the same time the cumulative impact of careful enhancements made through individual agrienvironment schemes, conservation projects and carefully judged development can cumulatively conserve and enhance the landscape.

3.1.5 The London City Region

The Kent Downs AONB Unit led a group of organisations from 12 National Landscapes operating in the London City Region to develop a 25 year vision. The vision recognises the opportunities and threats generated by the area's predicted population growth from 12 – 20m in the period 2017 to 2042. The overall aim is to collaborate to establish London and the South East as the World's Greenest City Region, where the Protected Landscapes are treasured and the population mobilised to enjoy and care for these natural environments.

A 7 point plan of goals was created; this management plan seeks to deliver against those goals at the local level.

3.2 Guiding themes



Some of the sustainability issues to be addressed in the Kent Downs AONB are of a highlevel, over-arching nature which underpin much of the quality as well as character and beauty of the landscape which should inform actions and decisions in the area generally. These are natural beauty (outlined in section 1.2.1), natural capital and the provision of ecosystems services, climate change, ecological loss and nature recovery, a landscape led approach, net gain and green infrastructure provision.

Natural capital and the provision of resilient ecosystem services

This plan is strongly informed by a natural capital approach; natural capital includes the air, water, soil and ecosystems that support all forms of life, the various sections of the plan contribute, where appropriate, to supporting the natural capital goals of the Government's 25 Year Environment Plan: clean air, clean and plentiful water, thriving plants and wildlife, reducing environmental risk, using resources more sustainably, managing environmental pressures, mitigating and adapting to climate change, minimising waste, enhancing biosecurity and, most particularly, enhancing beauty, heritage and engagement with the natural environment.

The UK government has repeatedly emphasised the importance of 'natural capital'. Natural capital offers a range of goods and services that society benefits from, called ecosystem services. These services range from crop pollination soil fertility maintenance, waste sinks to climate and water regulation. Ultimately all human life depends on ecosystem services for clean air, clean water and food production. Services have been grouped into four categories:

• Supporting services, such as nutrient cycling, oxygen production and soil formation. These underpin the provision of the other 'service' categories.

- Provisioning services, such as food, fibre, fuel and water.
- Regulating services, such as climate regulation, water purification and flood protection.
- Cultural services, such as education, recreation, and aesthetic value including beauty.

The ecosystems services of the Kent Downs are identified in Natural England's National Character Assessment for the North Downs and Wealden Greensand and are therefore not repeated here. The Kent Nature Partnership is in the process of generating a high level Natural Capital Account for Kent including the Kent Downs AONB. The Management Plan, taken as a whole, seeks to secure, conserve, enhance and make more resilient the natural capital value of the Downs and therefore the ecosystems services that the landscapes of the Kent Downs offer society.

Climate Change in the Kent Downs

Climate change will affect the ability of future generations to meet their needs. The UK Climate Projection (UKCP) Programme 2018 provided a much finer grain (2.2km2) projection of climate change to 2100. Headline changes include hotter, drier summers; particularly hot summers and hot summer days are expected to become more common. While summers are expected to be drier there will be an increase in the intensity of heavy summer rainfall events. Warmer, wetter winters are also predicted with greater rainfall intensity. Sea level rise is predicted to continue (already 17cm since the start of the 20th century), with predictions ranging from around 30cm to 90cm by 2100 depending on the emissions



scenario, these are significantly higher than the 2009 projections.

The UK Climate Impact Programme (UKCIP 2019) provides tools to establish adaptation approaches to the projections. At a Kent level the information and evidence provided by the UKCP and UKCIP has provided an evidence base for the Kent Climate Change Risk and Impact Assessment (KCCRiA 2020). Key impacts are consistent with the UKCP predictions. Several key characteristics and qualities of the Kent Downs are predicted to change these include introduction of new pests and diseases, sea level rise and coastal erosion, wild fire, both drought and flooding affecting water bodies, water scarcity, soil erosion, air quality issues, changes in species distribution and abundance and changes in land management practice.

In recognition of the very serious threats climate change places on society the UK Parliament has declared an environment and climate emergency. Many of the local authority partners to the Kent Downs AONB Joint Advisory Committee have either declared or recognised an emergency or have plans to significantly reduce greenhouse gas emissions by 2030. There are a number of nature-based responses to climate change, some of which are mentioned in the Committee on Climate Change report on land use (2020) these include wilding, tree and hedgerow establishment, permanent grassland creation and management and soil carbon enhancement for instance through regenerative farming, all of which would be coherent with the Kent Downs AONB landscape character and qualities and which increase resilience and reduce the impact. New energy crops are promoted along with a shift in consumption from (and therefore production of) the most carbon intensive foods these approaches are reflected and promoted elsewhere in the plan.

There is an important role for both the AONB landscape and partnership in helping to achieve carbon sequestration and cutting greenhouse gas emissions.

Ecological loss and nature recovery.

Set against a backdrop of unprecedented concern for the future of the natural world, intergovernmental and national reports demonstrate that the current response to the effects of human impact on nature is insufficient, along with the clear guidance from the Government's Landscape Review – there is a clear and pressing need to increase the scale and pace of nature recovery activity in AONBs. This is recognised in the National AONB Declaration on Nature in AONBs, the Colchester Declaration, which sets out a strategy for change. Nature recovery is an essential guiding theme of the Management Plan and the local implementation of the Colchester Declaration an important priority in order that we restore functioning ecosystems and extend and return lost habitats and species to the landscape.

A landscape led approach, local character and qualities

Section 4 of the Plan demonstrates that landscape is made up of many component factors; it is complex and all the more wonderful for that. The primary purpose of an AONB is to conserve and enhance the natural beauty of the landscape, this must take into account all of the factors identified in this plan and in relevant guidance. The landscape of the Kent Downs AONB extends beyond administrative boundaries and is a strategic matter which should be specifically considered in local authority's duty to cooperate in plan making.



A landscape led approach to design, resource management and development means starting with an understanding of the landscape as a framework for evidence. In a nationally protected landscape the purposes of the designation have to be the driving force when considering or undertaking change. The starting point of achieving landscape led approach is an understanding of the site and its setting, the local landscape character, supporting this it is the landscape elements, context, special character and qualities, distinctiveness, sense of place, patterns and sensitivities; how it is perceived by people and for what reasons it is valued by people are key to the approach. Applying best practice and an iterative approach are key in practice to conserve and enhance the natural beauty of the AONB. A landscape led approach does not mean simply imposing an intervention within an existing landscape pattern. In a landscape led development, a site's landscape capacity will not be exceeded. For policies, plans and projects in or affecting the Kent Downs AONB delivering the purposes of the designation should be a primary consideration from start to finish, taking a landscape led approach is essential to achieving this.

Local characteristics and qualities are the triumph of the distinctive and the diverse over the uniform. Each section in this management plan explains what that means in the Kent Downs. Many aspects of local characteristics and qualities are specific to the designated area, such as the landform and landscape of the scarp and dip slope, the woodland and biodiversity which thrive on the steep scarp slopes, the sights and scents, the ecosystems services provided by the landscape, the time depth, access routes, patterns of settlement and farming practices which respond to them all.

Many more local characteristics are distinctive to individual places or small localities, from building materials to traditional events, fruit trees to dew ponds and dene holes. These provide variety around different parts of the AONB, in addition to the sense of place which comes from being within the designated area. These qualities, features and experiences should not be seen in isolation but as vital components of a landscape led approach to AONB management which reveres and therefore conserves and enhances what is locally special.

As part of the statutory review of this Management Plan a revision of the Kent Downs AONB Landscape Character Assessment has been taken forward; Landscape Character Assessment is covered in more detail in section 4. Landscape Character Assessment is an important tool for taking a landscape led approach and the Kent Downs AONB Landscape Character Assessment forms an integral component of this plan.

Intended Net Gain

The intention of achieving a net gain, initially for biodiversity and eventually for the environment as a whole, through development is a key principle in the government's 25 Year Environment Plan. It is expected that biodiversity net gain will become mandatory during the plan period. Net gain is also required by national planning policy in the National Planning Policy Framework para 170 and 174. Biodiversity Net Gain is covered in more detail in section 5 (Biodiversity).

Net Gain provides the potential to generate substantial new investment streams to achieve the sustainable development and biodiversity objectives of the AONB Management Plan. While this is important and welcome for the AONB whether a net gain can be achieved is yet to be proven.



Green infrastructure provision

The Kent Downs AONB is recognised as a strategically important component of the Green Infrastructure of Kent and the south east of England. Green Infrastructure provision is embodied in the National Planning Policy Framework and Planning Practice Guidance and is an essential component of good planning for urban and rural areas. Green infrastructure is a key tool to create a resilient environment in the face of climate change supporting biodiversity and access opportunities.

3.3 Recurrent themes

Some topics arise so frequently when seeking to conserve and enhance the natural beauty of the Kent Downs that they should be understood for their strategic importance to the landscape management of the AONB. These cross-cutting topics are usually one of a number relevant to any action or decision affecting the AONB. They are assembled here to highlight their overall importance and should be viewed as matters to address first whenever this management plan is relevant, before turning to specific topics in each of the following sections. This does not mean that each one will necessarily be significant to every decision or action, but that their possible applicability should always be considered.

Tranquillity and remoteness

The perception of being away from the noise, sights and smells of modern life is a much valued feature of many parts of the AONB where people can refresh body and soul. In the south east of England absolute tranquillity is an increasingly rare resource. The Landscape Institute's overview on Tranquillity (2017) recognises the importance of relative tranquillity which is relevant in the case of a busy county like Kent:

A distinction is made between absolute tranquillity and relative tranquillity. When we refer to tranquillity in the UK, it is therefore almost always relative tranquillity that we are referring to, but in differing degrees. For instance, the tranquillity promoted by a summer sunrise on a calm day on top of a high mountain may be close to absolute, with almost no disturbance of any kind detracting from that state of mind. Yet the benefit to people of the relative tranquillity may be very high, despite intrusion from background traffic noise or the presence of many other people. Both sorts are important to recognise and value...'

Research by the Campaign for the Protection of Rural England (CPRE) has shown that since the 1960s England has lost over 20% of its tranquil areas to urban sprawl, traffic and light pollution. The average size of our tranquil areas has reduced by 73%. As Kent's population increases, this resource will become more important and increasingly under threat. National tranquillity mapping carried out by the CPRE and more recently by Winchester University has confirmed that the Kent Downs offers important areas of relative tranquillity.

A 2016 CPRE survey documents the loss of dark night skies through badly designed and sited night lighting, it also identifies the areas of England with pristine night skies; the report suggests a series of recommendations to protects and enhance dark skies. An accepted and often valued part of living in or visiting the countryside has always been dark, star-filled skies. These qualities are increasingly difficult to enjoy outside the AONB, while there are parts of the Kent Downs which benefit from truly dark skies it is important to seek to both protect and extend these.



The importance of tranquillity has been noted in the National Planning Policy Framework which requires (paragraph 180 (b)) that planning policies and decisions should aim to 'identify and protect areas of tranquillity which have remained relatively undisturbed by noise and are prized for their recreational and amenity value for this reason'. One way that tranquillity within the Kent Downs is currently impacted is as a result of several main flight paths passing over the AONB; the impact of overflying airplanes on landscape tranquillity can be significant, especially where background noise is otherwise low.

The erosion of tranquillity is an issue that has been emphasised in the public engagement stage of this AONB Management Plan, it is an important issue for the public and local authority partners and a part of the special characteristics and qualities of the Kent Downs.

Tranquillity mapping will be inserted

Setting

The setting of the Kent Downs AONB is broadly speaking the land outside the designated area which is visible from the AONB and from which the AONB can be seen, but may be wider when affected by intrusive features beyond that. The setting of the Kent Downs is not formally defined or indicated on a map. The setting of the AONB landscape should be distinguished from the setting of listed buildings and other heritage assets (on which there is legislation and also policy in the National Planning Policy Framework and elsewhere).

Proposals which would affect the setting of the AONB are not subject to the same level of constraint as those which would affect the AONB itself. The weight to be afforded to setting issues will depend on the significance of the impact. Matters such as the size of proposals, their distance, incompatibility with their surroundings, movement, reflectivity and colour are likely to affect impact. Where the qualities of the AONB which were instrumental in reasons for its designation are affected by proposals in the setting, then the impacts should be given considerable weight in decisions.

The Kent Downs AONB Joint Advisory Committee has prepared a 'Setting Position Statement' which provides helpful further advice supporting the vision, aims and principles of the Plan.

Design and materials

The special characteristics and qualities of the Kent Downs include the quality of the built heritage and settlement patterns. To conserve and enhance the natural and scenic beauty of the Kent Downs, the scale, extent and design of new development, re-development and restoration is critical. The NPPF places considerable focus on the importance of good design, stating that 'Permission should be refused for development of poor design that fails to take the opportunities available for improving the character and quality of an area and the way it functions' while the Planning Practice Guidance advises that all development in AONBs 'will need to be located and designed in a way that reflects their status as landscapes of the highest quality'.

To support the statutory Duty of Regard towards the conservation and enhancement of natural beauty placed on public bodies and statutory undertakers the Kent Downs AONB Partnership has produced a series of design guidance documents:

• The Kent Downs AONB Landscape Design Handbook



- The Kent Downs Area of Outstanding Natural Beauty Rural Streets and Lanes: A
 Design Handbook
- The Kent Downs AONB Farmsteads Design Guidance
- Managing Land for Horses a guide to good practice in the Kent Downs Area of Outstanding Natural Beauty.
 The Kent Downs AONB Guidance on the Selection and Use of Colour in Development
- A Buildings and Settlement Design Guide is planned.

The Kent Downs has a rich tradition of half-timbered and weather-boarded buildings. There is also a legacy of locally distinctive architecture in locally derived building materials such as Ragstone, flint and chalk. Soft red bricks and peg-tiles lend colour and here and there long-straw thatching can be seen. The predominance of local materials helps to establish the distinctive character of the built environment. The conservation and enhancement of these diverse buildings requires local sources of building materials, as well as skilled craftsmen who understand and respect the building traditions of the past and the architectural vernacular. High quality modern design can draw from the past. New development should use available, sustainably sourced traditional as well as appropriate new materials and a design approach which fits neatly with and complements the valued traditions, forms and patterns of the past, while securing environmental efficiency and affordability.

Mitigation

This plan promotes the use of the mitigation hierarchy so that first adverse impacts on any of the sustainable development goals should be avoided and, wherever possible, alternative options which reduce or eliminate such impacts should be pursued. Where adverse impacts are unavoidable, measures to mitigate the impact should be applied. Where adequate mitigation measures are not possible, compensatory measures should be adopted.

This approach is supported in para. 32 of the National Planning Policy Framework; this management plan follows the priorities set out in the NPPF by focusing on the avoidance of damage to the characteristics and qualities of the Kent Downs AONB. However, mitigation is also important. Reducing the impacts of unavoidable change from infrastructure and growth and a growing population close to the AONB, changing land management, the needs of the AONB population and access and enjoyment, for instance, is an on-going challenge. Likewise, infrastructure and growth in the setting of the AONB can challenge the qualities of the AONB itself. Mitigation will also be needed where schemes which have benefits for the AONB also themselves have adverse effects, for example where:

- affordable housing to sustain local AONB communities is needed but must be constructed in ways which minimise impacts on their surroundings;
- infrastructure to reintroduce woodland management (with benefits including biodiversity, wood products, renewable energy, and employment) may also need road access, harm local amenities or erode tranquillity; and
- improved recreational access to enjoy the qualities of the AONB could erode those very qualities.
- Farm management and diversification activities

In addition, the AONB must play its part in appropriately mitigating the impacts of climate change, which demands responses by all sectors. This should be achieved in a way which supports rather than harms the character and qualities of the AONB.



Given the anticipated pace and scape of growth it is increasingly likely that impacts on the AONB may not be mitigated satisfactorily. In these circumstances the AONB partnership will seek compensatory measures to enable conservation and enhancement of the landscape elsewhere in the AONB.

3.4 Sustainable development – main issues, opportunities and threats

- a. The predicted scale and pace of growth in Kent and the London City Region is unprecedented; to conserve and enhance the natural beauty of the AONB and to create benefit for existing and new communities significant new efforts and investment in the enhancing the green infrastructure, landscape, its natural capital and ecosystems services will be required. Through landscape scale restoration, conservation and enhancement the Kent Downs has a key role in mitigating and balancing any negative environmental impacts of the significant growth that Kent has (and continues to) experience and should be a target for net gain investments in Kent.
- b. There is a rapidly changing context in which the management, conservation and enhancement of the Kent Downs AONB landscape is conducted.
- c. Cumulative loss of landscape features, biodiversity, tranquillity and character and suburbanisation has been experienced in the AONB due to incremental poorly located, designed and badly screened development, visitor pressure and leisure uses, intensive agricultural and forestry and woodland management practices, pressure from traffic and significant levels of urban growth and development.
- d. The expected impact of climate change is clear, being felt and will be substantial; mitigation and adaptation responses supporting decarbonisation of the economy and focusing on nature based solutions should be implemented that are urgent, evidence based and enhance landscape character, qualities and resilience.
- e. There is a need to work at a community level to support project-based sustainable development initiatives and exemplars in the AONB and to increase the scale, integration and impact of activity.
- f. Despite a significant loss and continuing pressure, the Kent Downs still provides important relatively tranquil areas; the National Planning Policy Framework (NPPF) places a requirement on Local Planning Authorities to identify tranquil areas.
- g. Dark night skies are a feature of some parts the Kent Downs and are a valued part of the experience of tranquil rural areas.
- h. The quality of the setting of the AONB particularly in the experience of views is recognised as important in the original designation and in the enjoyment of the landscape today.
- i. The choice of design and materials in restoration, new development and landscape management are recognised as critical when seeking to conserve and enhance the landscape of the Kent Downs AONB.



- j. By applying the Sustainable Development Goals to the management principles of the Kent Downs AONB the partnership can bring forward environmental, social and economic benefits for existing and new communities.
- k. Biodiversity net gain and eventually environmental net gain provide major opportunities to take forward the conservation and enhancement of the landscapes of the Kent Downs AONB
- The Kent Downs AONB landscape and partnership is well placed to take an appropriate role in supporting efforts to recover from the economic and societal impacts of the Covid-19 pandemic, including supporting the rural and visitor economy, supporting the resilience of farming and food production and the health and well-being of communities.

3.5 Sustainable development – aims

A landscape in which:

- 1. AONB conservation and enhancement, sustainable development goals and the vision aims and principles of the AONB Management Plan are the starting point of net gain and green infrastructure investments, plans, projects and policies affecting the Kent Downs.
- 2. The character and distinctiveness of villages, farmsteads and individual buildings are conserved and enhanced by combining the best traditions of the past with the best technologies of the present to create environmentally sustainable and locally enhancing development.
- 3. A positive, proactive and urgent approach is taken to the implications of climate change and intelligent and effective mitigation and adaptation responses are chosen which support landscape character, resilient ecosystem services and drive rapid greenhouse gas reductions and increase in sequestration.
- 4. All development achieves landscape enhancement, biodiversity gain and supports carbon neutrality; conservation and mitigation is delivered in every case.
- 5. A comparatively tranquil environment is protected, conserved and enhanced.
- 6. The setting and views in and out of the AONB are conserved and enhanced.
- 7. The detrimental impact of existing infrastructure on the qualities of the AONB is significantly reduced.
- 8. Individual and cumulative development and change contribute to the conservation and enhancement of the AONB rather than detracting from it.
- 9. The AONB partnership takes an active and appropriate role in supporting the economic and societal recovery from the Covid-19 pandemic.



3.6 Sustainable development – principles

- SD1 Ensure that policies, plans, projects and net gain investments affecting the Kent Downs AONB take a landscape led approach are long term, framed by the Sustainable Development Goals appropriate to the Kent Downs, cross cutting and recurrent themes, the vision, aims and principles of the AONB Management Plan.
- SD2 The local character, qualities, distinctiveness and natural resources of the Kent Downs AONB will be conserved and enhanced in the design, scale, siting, landscaping and materials of new development, redevelopment and infrastructure and will be pursued through the application of appropriate design guidance and position statements.
- SD3 Ensure that development and changes to land use and land management cumulatively conserve and enhance the character and qualities of the Kent Downs AONB rather than detracting from it.
- SD4 A strategic, evidence led approach to both the adaptation to and mitigation of the impacts of climate change on the natural beauty and historic character of the Kent Downs, and its human consequences, will be pursued with an urgent focus on supporting greenhouse gas emission reduction and sequestration through nature based solutions.
- SD5 Renewable and sustainable energy initiatives and energy efficiency measures will be pursued where they help to conserve and enhance the natural beauty and landscape character of the Kent Downs AONB and bring environmental, social and economic benefits to local people and ensure proposals conform with the Kent Downs AONB Renewable Energy Position Statement and resisted where they do not.
- SD6 Activities to increase understanding of the importance and the extent of tranquillity, remoteness and dark night skies within the Kent Downs will be pursued.
- SD7 New projects, proposals and programmes shall conserve and enhance tranquility and where possible dark night skies.
- SD8 Ensure proposals, projects and programmes do not negatively impact on the distinctive landform, landscape character, special characteristics and qualities, the setting and views to and from the Kent Downs AONB.
- SD9 The particular historic and locally distinctive character of rural settlements and buildings of the Kent Downs AONB will be maintained and strengthened. The use of sustainably sourced locally-derived materials for restoration and conversion work will be encouraged. New developments will be expected to apply appropriate design guidance and to be complementary to local character in form, siting, scale, contribution to settlement pattern and choice of materials.
- SD10 Positive measures to mitigate the negative impact of existing infrastructure and



growth on the natural beauty and amenity of the Kent Downs AONB will be pursued.

- SD11 Major development should avoid the Kent Downs AONB in line with NPPF guidance. Where it is decided that development will take place that will have a negative impact on the landscape character, characteristics and qualities of the Kent Downs AONB or its setting, mitigation and or compensatory measures appropriate to the national importance of the Kent Downs landscape will be identified, pursued, implemented and maintained. The removal or mitigation of identified landscape detractors will be pursued.
- SD 12 Transport and infrastructure schemes and growth areas are expected to avoid the Kent Downs AONB. Unavoidable developments will be expected to fit unobtrusively into the landscape, respect landscape character, be mitigated by sympathetic landscape, buffering, land bridges and design measures and provide compensatory measure through benefits to natural beauty elsewhere in the AONB.
- SD13 A strategic, landscape led approach to green infrastructure and net gain investments is taken to ensure the recovery, conservation and enhancement of the special characteristics and qualities of the Kent Downs AONB and its setting. The Kent Downs AONB takes a key role in accommodating net gain investments derived from growth elsewhere where the intended gain cannot be delivered locally.
- SD14 The Kent Downs AONB partnership will support efforts to achieve an economic and societal recovery from the Covid-19 pandemic in a way that supports the vision, aims and principles of the AONB Management Plan.



4. Landform and landscape character

Contents

Summary record of changes	35
4.1 Our vision	35
4.2 Overview	35
4.3 Landscape Character Types and Areas within the Kent Downs AONB	36
Landscape character	36
National Character Areas	38
Landscape condition and change	38
4.4 Landform and landscape character - main issues, opportunities and threats	39
4.5 Landform and landscape character - aims	40
4.4 Landform and landscape character - principles	40

Summary record of changes

Note of changes following final comments from the Kent Downs AONB Joint Advisory Committee/ Jan/ Feb 2021

The clarification of issue g discussed at the Jan 21 JAC has been included

The clarification of LLC4 discussed at the Jan 21 JAC has been included

4.1 Our vision for landform and landscape character in the Kent Downs AONB

In 2031... the rich diversity of landscape character and qualities distinctive to the Kent Downs are protected, enhanced and managed to the highest standards in a co-ordinated and continual programme. The special characteristics and qualities of the Kent Downs AONB are widely recognised, valued and strengthened and landscape character informs land and resource management, nature recovery plans, intended net gain and natural capital investments, responses to climate change and development decisions.

4.2 Overview

The fundamental and special characteristics that distinguish the natural beauty of the Kent Downs landscape were identified when the Kent Downs AONB was designated in 1968. These were reconfirmed in the 1995 Kent Downs AONB Landscape Assessment and its reviews and again in the views expressed in the public and stakeholder consultation for the original AONB Management Plan and its subsequent reviews.



4.3 Landscape Character Types and Areas within the Kent Downs AONB

Landscape character

Landscape character is described as a distinct, recognisable and consistent pattern of elements in the landscape that makes one landscape different from another and can provide a helpful description and sense of place to our surroundings. A landscape led, Landscape Character supported approach, further supported by historic landscape character assessment, can assist in informing landscape management decisions and its use is supported by Planning Practice Guidance for the Natural Environment.

The founding Kent Downs AONB Landscape Assessment was prepared by the Countryside Commission (1995 CCP 479); it identified 13 Landscape Character Areas in the AONB. Many of these have been divided into local character areas which detail specific local characteristics and identify some of the pressures facing them. Drawing from these descriptions, the 2004 Landscape Assessment of Kent described Landscape Character Area condition and sensitivity assessments. At a local level landscape character assessments have been prepared as part of the Local Plan Process for several Kent Downs Local Authorities.

As part of this review of the Management Plan a full review of the **Landscape Character Areas** (LCAs) was taken forward. This used a professionally led approach and up to date guidance and included defining Landscape Character Types and reviewing the established Landscape Character Area descriptions and some boundaries.

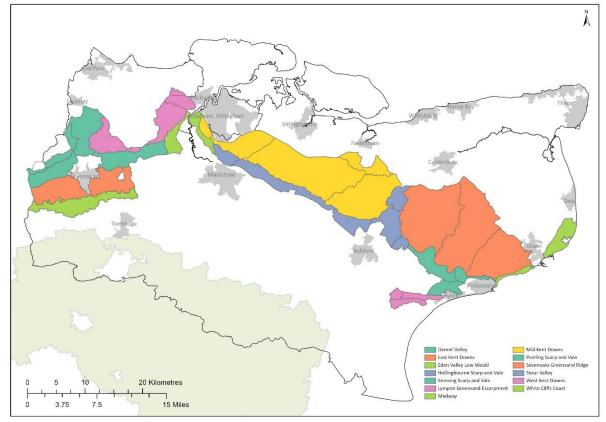


Figure 4.1 Kent Downs AONB landscape character areas



Landscape Character Types (LCTs) are defined as distinct types of landscape that are relatively homogenous in character. They are generic in nature in that they may occur in different areas but wherever they occur, they share broadly similar combinations of geology, topography, drainage patterns, vegetation, historical land use and settlement pattern.

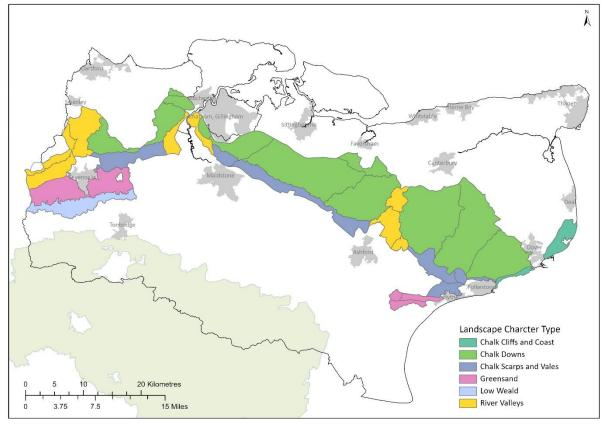


Figure 4.2 Kent Downs AONB landscape character types

There are six LCTs within the Kent Downs AONB, reflecting the area's underlying geology and its topography; these are Chalk Scarp and Vales, Chalk Cliffs and Coast, Chalk Downs, Greensand, Low Weald and River Valleys.

The Chalk Scarp and Vales

The long arc of the North Downs chalk ridge is the most dominant element of the AONB, consisting of the steep, south-facing scarp slope rising above the Gault clay vale below. Spectacular views are offered along the chalk escarpment across the Vale of Holmesdale; the scarp along with the dramatic views it affords was a key target for the original designation of the Kent Downs AONB.

The Chalk Cliffs and Coast

The Chalk scarp ends dramatically at the English Channel forming the White Cliffs, one of the most evocative and best-known British landmarks. The scale of the Kent Downs landscape is at its greatest here. The high vertical cliffs and the white chalk contrast starkly with the foreshore and constantly changing sea below with the bustle of ferries and shipping; overall the coast provides an awe-inspiring panorama. The expansiveness and drama is increased further by enticing glimpses of the French coast on the horizon.



The Greensand

The undulating Greensand Ridge rises to one of the highest points in southeast England at 250 metres at Toy's Hill. The views from along the length of the Greensand Ridge are some of the best in southern England, and on a clear day, the High Weald and the South Downs beyond can be seen. In the east Kent Downs, the Lympne escarpment of calcareous Sandstone and Ragstone provides a spur of higher ground affording dramatic views across the near-level Romney Marsh and Hythe Bay.

The river valleys

Further diversity is provided at the points where the three main rivers, the Darent, Medway and the Great Stour cut through the chalk. Each river flows in a northerly direction and they form broad, steep-sided valleys with open vistas along the river corridors. The River Medway does not lie in the AONB itself, although parts of its tidal flood plain are within the boundary.

Chalk Downs

Behind the scarp, open plateau and dry valleys offer a beautiful, greatly valued and intimate feature of much of the Kent Downs landscape and they are often criss-crossed by a maze of tiny, sunken one-track lanes. The downland valleys often have a narrow strip of rough grassland, scrub or woodland along their steepest slopes, locally known as shaves, which are important for wildlife. The larger dry valleys such as Elham and Alkham have the sporadic winterbournes such as the Nailbourne in Elham, flowing occasionally during the very wettest winters. The plateaux areas often dominated by stiff clay with flint soils overlying the solid chalk, the soils were historically difficult to cultivate and were used extensively for sheep grazing. Much of the ancient woodland remains framing the plateaux and enclosing the dry valleys.

National Character Areas

Natural England has described National Character Areas (NCAs) which divide England into 159 distinct natural areas. Each is defined by a unique combination of landscape, biodiversity, geodiversity and cultural and economic activity. Their boundaries follow natural lines in the landscape rather than administrative boundaries, making them a good decision making framework for the natural environment. The National Character Areas Profiles which cover the Kent Downs AONB Include the North Downs (119), Wealden Greensand (120) and Romney Marshes (123).

Landscape condition and change

Landscape condition is strongly influenced by external factors which can contribute to or detract from landscape character. The assessment of condition evaluates the landscape pattern and the presence of incongruous features (detractors). It also evaluates how well the landscape functions as a habitat for wildlife and the condition of cultural or 'man-made' elements such as enclosures, built elements and roads. Urban fringe areas are often under pressure and are therefore often described as being in poor condition whilst other more remote areas may still have the same basic features but be described as in a better condition. It is therefore practical to assume that condition may vary throughout a character area and any conclusions should be regarded as a summary of the overall situation.

Landscapes are not static; they change and evolve over time. In a Protected landscape setting the purpose of management planning is to drive positive change that '*conserves and enhances*' the character and qualities that are valued and for which the landscape was designated. It is remarkable and re-assuring how consistently the public attitude of what is



most valued in the Kent Downs reflects the original targets for designation.

More than for any previous revision of the Kent Downs AONB Management Plan the context is changing rapidly; there are new opportunities and threats from leaving the EU and a shared urgency to respond to climate change, biodiversity loss and the economic and social impacts of the Covid pandemic. In this context this Management Plan seeks to be forward looking and to promote positive landscape change that supports the purposes of the designation, reflects what is valued by the public and takes a positive approach to the climate and ecological emergencies, this means that the plan will promote more tree establishment than has been suggested in the past, is positive about wilding and will be more active on low carbon land management and encourage new opportunities for access for health and well-being.

4.4 Landform and landscape character - main issues, opportunities and threats

While the Landscape Character Area review found an overall positive picture driven by the interventions of the AONB partnership, partner organisations, farmers and land managers and many others there remains concern and further opportunity, these are picked up in detail in the revised Landscape Character Assessment of the Kent Downs AONB 2020.

- a. Loss of and damage to the quality and character of the AONB through the cumulative effect of inappropriate, poorly designed general development, unsustainable land management approaches and land use change, the impacts of growth in visitor pressure.
- b. Degradation of the setting and urban fringe impacts in certain Kent Downs landscape character areas through development, infrastructure, urbanisation and recreational pressure.
- c. The impact of Ash Dieback disease with the consequent loss of tree cover in woodland, roadsides and in open landscapes is already impacting significantly on landscape character and will continue to do so.
- d. The erosion of natural beauty and special character through illegal and antisocial activities such as fly tipping, abandoned cars and illegal off-road vehicles.
- e. The opportunity to promote landscape character conservation and enhancement through at a substantial scale new funding mechanisms (E.L.M.s, Net Gain etc.) and new partnerships specifically focusing on proposed positive management actions as well as addressing the enhancement to ecosystems services and seeking to remove or mitigate identified detractors.
- f. General lack of awareness of the importance and value of the Kent Downs landscape, its characteristic features and the social and economic benefits it brings.
- g. A landscape led approach, supported by a landscape character assessment is not used sufficiently or appropriately in land-use, land management, design and development management decisions, Landscape and Visual Appraisals, Landscape and Visual Impact Assessments and design; landscape character assessments are not always consistent or up to date.



- h. Major potential threats and opportunities lie in responses to climate change, the Covid-19 pandemic, the introduction of intended net gain policies and natural capital/ ecosystems services payments. These could drive outcomes which are either contrary or supportive of the valued landscape characteristics and qualities of the Kent Downs.
- i. New and innovative forms of land management which meet natural capital enhancement objectives (such as wilding, regenerative agriculture and agro-forestry) may bring new and potentially valued character to the landscape.

4.5 Landform and landscape character - aims

A landscape in which:

- 1. The diversity of landscape character across the Kent Downs is properly described and understood, maintained, conserved and enhanced, and the strong sense of place of individual localities is recognised, reinforced and celebrated.
- 2. A landscape led approach supported by landscape character is used to inform AONB management decisions and areas of opportunity and threat are identified and become the focus for action.
- 3. The highest standards of landscape conservation, restoration and enhancement are encouraged and integrated into all land uses in the Kent Downs and its setting.
- 4. There is better understanding of which landscape features local people and visitors value and all people are encouraged to play a part in retaining and enhancing these features.
- 5. New interventions in the landscape developed to provide, public good, intended net gain, natural capital enhancement, nature recovery and climate mitigation support the valued characteristics of the Kent Downs, seeking to manage, enhance, change positively so as to amplify and augment landscape character and qualities and make it more resilient and more valued for the future.

4.4 Landform and landscape character - principles

- LLC1 The protection, conservation and enhancement of special characteristics and qualities, natural beauty and landscape character of the Kent Downs AONB will be supported and pursued.
- LLC2 The promotion, management, restoration and appropriate creation of viewpoints will be supported.
- LLC3 The provision of co-ordinated and high-quality landscape conservation guidance will be pursued, focusing on the special characteristics and qualities, natural beauty and the landscape character of the Kent Downs AONB.



- LLC4 The prevention, detection and enforcement action against illegal and overtly damaging activities which detract from landscape character will be pursued.
- LLC5 The revised Kent Downs AONB Landscape Character Assessment forms an integral, interconnected, component part of the AONB Management Plan and should be used to inform proposals and land management impacting the AONB.
- LLC6 The improved awareness and appreciation of all the special qualities of the Kent Downs AONB landscape and its conservation to people who influence the future of, live, work in or visit the AONB will be pursued.
- LLC7 The development of strategic, long-term, landscape action and enhancement plans for areas of the Kent Downs AONB which present the greatest threats or opportunities or where natural capital enhancement, intended net gain, nature recovery, ELM or climate mitigation investments are proposed, will be pursued.



5. Biodiversity

Contents	
Summary record of changes	43
Our vision	43
5.1 Overview	44
5.1.1 Nature in the Landscapes of the Kent Downs	44
5.1.2 A rapidly changing context	44
5.1.3 IUCN Category V Protected Landscape Status and nature conservation	45
5.1.4 The Colchester Declaration	45
5.1.5 A Local Nature Partnership for Kent	45
5.1.6 Kent Biodiversity Strategy	45
5.1.7 The Lawton Principles	45
5.1.8 Wilding	46
5.2 Biodiversity - special characteristics and qualities	47
5.2.1 The wildlife of the Kent Downs	47
5.2.2. Designated nature conservation sites	51
5.3 Biodiversity - main issues, opportunities and threats	52
<u>5.4 Biodiversity - aims</u>	54
5.5 Biodiversity – principles	55

Summary record of changes

Note of changes following final comments from the Kent Downs AONB Joint Advisory Committee/ Jan/ Feb 2021

The 20% net gain principle has been amended to be clear that while supported it is still subject to further evidence and testing and any requirement will ultimately be decided and set out individual local authorities local plans.

It has been made clear that the Environment Bill is subject to amendment

EU legislation now forming part of the UK framework has been noted

Reference to biodiversity decline in the Kent Downs strengthened

Our vision for biodiversity in the Kent Downs AONB

By 2031... the distinctive nature of the Kent Downs is understood better, enjoyed, celebrated and is in favourable, resilient condition with key habitats and species flourishing. There is a far-sighted, effective nature recovery plan being implemented across the Downs, which



recognises and responds to the substantial changes that will be experienced and is connected with a wider national nature recovery network. An ambitious approach to intended biodiversity net gain is agreed and implemented, it is achieving secure advances in biodiversity across the Kent Downs. There has been an increase in the extent and quality of key characteristic habitats and abundance of species of the Downs. People, policy and funding regimes recognise, value and support the importance of nature in the Kent Downs.

5.1 Overview

5.1.1 Nature in the Landscapes of the Kent Downs

The unique landscapes and history of the Kent Downs created and contain a rich and distinctive biodiversity which contributes greatly to the natural beauty of this exceptional place, adding much of the detail which makes the Kent Downs significant, characteristic and special.

The natural vegetation of the Kent Downs is believed to have been broadleaved woodland. This would have been varied in structure and composition, with open glades and patches of grassland and heath created by fallen trees and grazing animals, and chalk grassland refugia found on exposed areas such as cliff tops. Many of the species originally contained in the wilder landscape of the Downs are now absent. The 'wildwood' would have been a dynamic system with varied habitats but much the woodland element has been cleared and managed over the last 6,000 years. Woodland clearance gave way to the expansion of grasslands, scrub and arable, however heavy, flint laden soils have meant that woodland clearance has been less than in many parts of Britain. The Kent Downs is a heavily wooded landscape and in many places a centuries-old landscape remains in place, nonetheless, farming and cultivation has been a significant influence on the biodiversity of the AONB.

5.1.2 A rapidly changing context

While the natural heritage of the Kent Downs is characteristic, distinctive, valued and vested through millennia, the strategic and policy context for biodiversity conservation and enhancement has changed substantively. This is partly due to multiple failures to prevent biodiversity loss at a local, national and international level, at the local level monitoring has indicated declines in species abundance and biodiversity across the AONB. The 2019 State of Nature Report shows that, at a national level, the 'UK's wildlife loss continues unabated' with 41% of species in decline since 1970, abundance of wildlife in decline and 15% under threat from extinction. At the same time the potential impacts and risks of climate change are now better researched and understood and the approach of the plan needs to be far sighted in its response, nature based solutions to climate change will be an important part of the tool kit.

Many of the Local Authority partners to the Kent Downs AONB have declared or recognise a Climate and in some cases Ecological Emergency; The Government's 25 Year Environment Plan gives us some idea of the ambition and direction of travel and stated clear intent for AONBs and National Parks; The Government's Review of Designated Landscapes has been clear that there is much more that can be done in National Landscapes to support nature recovery and what we have now is 'not good enough'. The AONBs and National Parks have been identified by the Government as potentially forming the key component of the UK's commitment to protect 30% of the UK's land for the recovery of nature by 2030 and are described as the 'backbone' of a national nature recovery network. The mechanisms by which the ambitions of the 25 year plan, the 30% commitment to recover nature and the Landscape (Glover) Review will be delivered are still in development.



5.1.3 IUCN Category V Protected Landscape Status and nature conservation.

The Kent Downs AONB is recognised as an International Union for the Conservation of Nature (IUCN) Category V Protected Landscape. The primary objective of Category V status is, 'To protect and sustain important landscapes/seascapes and the associated nature conservation and other values created by interactions with humans through traditional management practices.' The conservation and enhancement of nature is a primary objective of this Plan and traditional management practices are a vital component of the methods available for the conservation of both the species and habitats of the Kent Downs. Be it in woodlands, farmed landscapes, heath or down, the integrity of the interaction between people and nature over time has produced the distinctive character and is an essential component of its future conservation and enhancement.

5.1.4 The Colchester Declaration

At its national conference in July 2019, the National Association for Areas of Outstanding Natural Beauty jointly agreed '<u>The Colchester Declaration</u>'.

The Declaration recognises the global concern for the future of the natural world and has established a series of pledges that the AONBs will take forward if Government provides the powers and resources to do so. The principles and actions of this plan will take forward the commitments made in the Declaration.

5.1.5 A Local Nature Partnership for Kent

The Natural Environment White Paper created the opportunity to develop Local Nature Partnerships to further objectives for the natural environment. The Kent Nature Partnership has a vision for the Garden of England to have a healthy natural environment that is rich in wildlife, is enjoyed and valued by all and underpins our long-term economic, social and personal wellbeing. The Kent Downs AONB partnership is represented on the Board of the Kent Nature Partnership and this plan is an important part of delivering that wider vision.

5.1.6 Kent Biodiversity Strategy

The Kent Nature Partnership's Biodiversity Strategy for Kent was published in 2020 and it is clear that most species and habitats important in the Kent Downs AONB have been recognised a significant part of the Kent Resource. This Management Plan and the Kent Biodiversity Strategy are closely aligned, within the wider context of the Colchester Declaration and national legislation.

5.1.7 The Lawton Principles

The Lawton Report 'Making Space for Nature' draws from a wide range of evidence to review England's wildlife and ecological network. The report reiterates that the natural world is fundamental to our wellbeing, health and economy and that priorities for action at a landscape scale should be:

- 1st Manage existing sites better
- 2nd Make existing sites larger
- 3rd Create new sites
- 4th Enhance connectivity
- 5th Create new corridors

While much emphasis is now being placed on new and larger areas for nature, landscape



scale approaches to enhancing biodiversity, the Lawton principles promote the better management of existing sites first in most cases. In addition the contribution of many small-scale individual enhancements can help support this more overarching approach, indeed it is a critical component.

5.1.8 Wilding

In recognition of the loss of biodiversity and that high input habitat management can be unsustainable and even counter-productive, there is a new emphasis on the restoration of natural processes. The 'wilding' approach calls for the establishment of large expanses of land set aside for nature and natural processes, connected by corridors which allow the movement of species between the larger areas. The approach encompasses terrestrial, aquatic and marine environments.

It is recommended that wilding takes place on sites of least risk first (i.e. where there is limited other value), this builds on the central idea that natural processes should be allowed to take their course, including natural succession on open habitat, fluctuations in population abundance and presence of species without deliberate intervention. This is in contrast to much conservation practice which often involves the close management of habitats to maintain them at a particular successional stage (such as grassland or heathland) in order to support a distinct array and abundance of species in 'favourable status'. Intervention under a rewilding approach is limited to restoring missing species and missing parts of the system which allow natural processes to occur. (Definition taken from Woodland Trust position statement). The charity Rewilding Britain emphasises the 'need to encourage a balance between people and the rest of nature where each can thrive'.

The most prominent example of wilding in southern lowland Britain is at the Knepp Estate in Sussex, in Kent more recent examples include the Wilder Blean and Wilder Nashenden projects (in the Kent Downs). The landscape generated by wilding evolves and differs from that which is described in the designation of the Kent Downs AONB and understanding of its biodiversity value is emerging and will change over time. Knepp represents wilding at a large scale, the concept of wilding can however be adopted at many different scales across urban and rural landscapes. It is expected that wilding will be an important part of a suite of tools deployed in nature recovery and climate mitigation, including in lowland Britain and in Designated Landscapes such as the Kent Downs AONB, where large scale wilding projects would create a new more natural landscape character.

Intended Biodiversity Net Gain

Biodiversity net gain is an approach which, in the context of new development, aims to leave the natural environment in a measurably better state than beforehand. It is expected that the Environment Act will mandate a net gain of 10% for all new developments when granting planning permission.

This change could substantially increase the investment made available for nature in Kent and the Kent Downs. Given the significant pressures on Kent's natural environment, land lost to, and fragmented by, development and urban creep, alongside the evidence that there has been major losses in Kent's wildlife over the past century, the Kent Nature Partnership is proposing a county wide 20% net gain standard (as measured by the Natural England metric). This increased target for net gain may also enable some of the net gain investment to be targeted off site, to areas of strategic opportunity for nature recovery and low threat of future development – this places the Kent Downs as a potential strategic area for net gain



investments. The proposed approach of the Nature Partnership is supported in principle for the Kent Downs AONB however it is recognised that this is subject to further evidence and testing and any requirement will ultimately be decided and set out individual local authorities local plans.

Nature Recovery in the Kent Downs AONB

The Environment Bill 2020 (subject to amendment after this plan is published) made commitments to recover nature through Local Nature Recovery Strategies (LNRS) and a wider Nature Recovery Network. The Protected Landscape network of National Parks and AONBs has been described by Natural England as the 'backbone' of the Nature Recovery Network.

In the Colchester Declaration, each AONB has committed to developing a nature recovery plan.

LNRSs are described as forming spatial strategies for nature covering the whole of England. They will support delivery of mandatory intended biodiversity net gain and provide a focus for a strengthened duty on all public authorities to conserve and enhance biodiversity which are expected to be introduced by the Environment Act they will also underpin the Nature Recovery Network.

In Kent the Kent Downs AONB Unit is part of a wider partnership established to agree priorities for nature's recovery which will map the most valuable existing habitat for nature and specific proposals for creating or improving habitat for nature and wider environmental goals. Unless the Environment Act directs a different approach, it is the intent of the AONB Unit and partnership that a Nature Recovery Plan for the AONB will be developed collaboratively and coherently with the county level strategy and as part of a wider national Nature Recovery Network, for which the AONBs and National Parks will be a key component.

5.2 Biodiversity - special characteristics and qualities

5.2.1 The wildlife of the Kent Downs

The wildlife of the Kent Downs is particularly rich and distinctive, it is also varied, reflecting historic land management approaches, changes in the local climate, geology, soils and topography and its close proximity to the European continent.

In planning to recover nature in the Kent Downs AONB there is a clear need to increase the scale and pace of nature conservation activity to restore and recover habitats and species at a landscape scale.

Key species of the Downs

In Britain, there are several very rare and charismatic species largely or wholly confined to the Kent Downs. This is true of several beautiful rarities, such as the lady, monkey and late spider orchids, black veined and straw belle moths as well as rare arable field wildflowers. Other rare and threatened species occur in good numbers; for example the dormouse, the edible or Roman snail, the adder and rare arable field wild flowers along with several



butterflies associated with downland. Many of these are recognised in Section 41 of the Natural Environment and Rural Communities Act as species of principle importance in England. Semi-natural habitats of particular importance in the Kent Downs are also recognised in the UK list of priority habitats and in the Kent Biodiversity Strategy and the Kent Downs is recognised as containing nationally 'Important Plant Areas' by the charity Plantlife and large parts of the Downs are included in Buglife's 'Important Invertebrate Areas'.

As part of the Colchester Declaration key species conservation will be an important priority of the nature recovery efforts in the Kent Downs, which has been identified by Natural England as an area with potential 'Species Big Wins'. *Insert map*

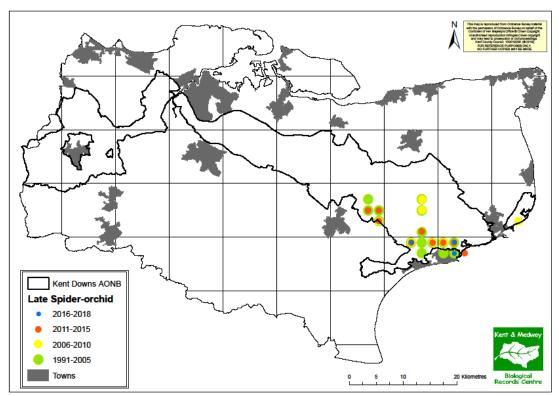


Figure 5.1 White Helleborine distribution in the Kent Downs AONB



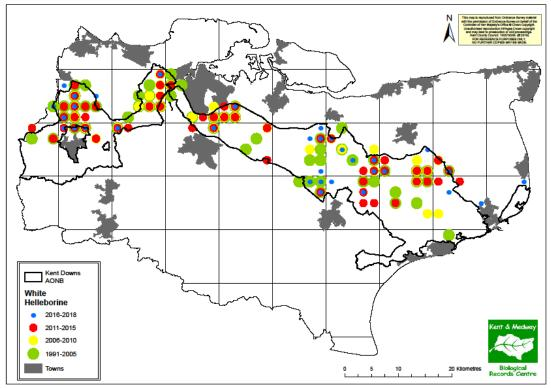


Figure 5.2 White Helleborine distribution in the Kent Downs AONB

Key habitats of the Downs

Grassland

Unimproved chalk downland is for many the essence of natural beauty in the Kent Downs landscape with its flower-rich, scented springy turf and profusion of insect life. Orchids and butterflies of chalk downland are symbolic of this habitat and the AONB supports populations of some of the country's rarest chalk species. Chalk grassland is an internationally important habitat, with over half the world's resource found in England. Although this habitat is one of the most valued features of the Kent Downs, the remaining extent of unimproved chalk grassland is less than 2% of the AONB land area (about 1500 ha or 80% of the Kent and 6% of the UK resource). For many rare species in the Kent Downs it is the warm, sunny southfacing chalk slopes which are most important.

The Kent Downs is home to other grassland habitats often overlooked and less designated; neutral grassland can be found in valley bottoms and often forms part of Local Wildlife Sites, road verges and church yards, providing flower rich areas supporting a variety of pollinators, reptiles, amphibians and insects. Where grassland is managed primarily for production or equine uses there is a tendency to overgrazing which means that potentially diverse habitats are depleted.

Ancient woodland, chalk cliffs, foreshore and seabed platform

These are important, special and characteristic habitats of the Kent Downs AONB which are covered in detail in separate sections of the plan.



Chalk streams and wetlands

Chalk streams, river corridors, winterbournes, flood plains and spring lines, together with ponds, dew ponds and small wetland areas, are the principal wetland types in the Kent Downs. Winterbournes and ponds are frequently seasonal in nature and often host characteristic species. Chalk streams are very special and highly valued with only around 200 in the world, most of which are found in the southern half of England. In the Kent Downs the Darent, Little Stour, Stour and Dour are defined as chalk streams.

Acid grassland and heaths

Acid grassland and heaths on the greensand and clay plateau typically survive in parkland, common land and Chart Woods. Acid grassland can occur on clay caps near downland adding an interesting diversity to the landscape.

Species-rich hedgerows and road verges

Species-rich hedgerows, headlands, ditches and road verges and the sunken lanes of the Downs are a special, diverse and distinctive feature. Often the road verges and hedges are rich in plant and animal diversity, providing important and very beautiful habitats and connectivity. Hedgerow trees are particularly striking in the landscape and, in combination with the hedge, provide important ecological connectivity.

Farmland habitats

Farmland habitats and species adapted to traditional mixed farming practices; in particular the Kent Downs supports a nationally important site for arable weed communities – supporting some of the UK's most threatened native plant species and farmland birds. More generally farmed parts of the landscape are capable of supporting a much wider diversity of nature and intensive farming practices have been responsible for the loss of significant amounts of biodiversity

Wood pasture and parkland

There is a strong legacy of parkland and wood pasture in the AONB where there are often large, open-grown and veteran trees which are special features in their own right. Trees outside woodlands are particularly threatened and important part of the beauty and ecology of the landscape of the Downs.

Traditional orchards

The Kent Downs landscape is strongly associated with fruit growing, with orchards making a significant contribution to the local distinctiveness of parts of the Downs. The terms 'traditional' or 'old' orchard, usually refer to orchards of apples, pears, plums and, in the Downs, cherries with large, widely spaced fruit trees, traditionally with grazed grassland below; traditional Kentish Cobnut platts are important and distinctive, particularly in the western portion of the AONB.

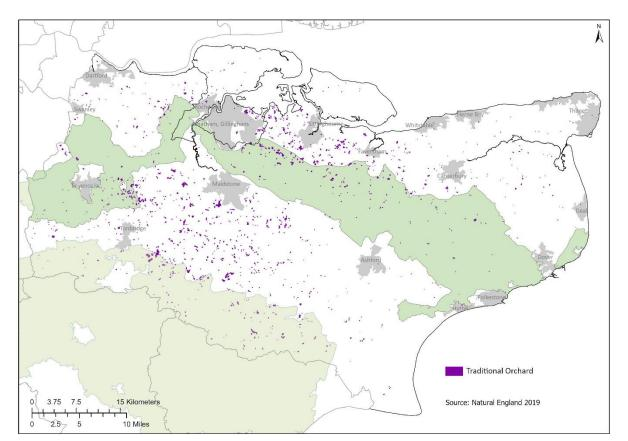


Figure 5.3 Traditional Orchards in Kent

5.2.2. Designated nature conservation sites

A number of the most important nature conservation sites in the Kent Downs are legally protected and managed primarily for their biodiversity value. There are 38 Sites of Special Scientific Interest (SSSIs) in the Kent Downs AONB covering some 4420 Ha, of these the following sites are of international importance and were protected under the European Union's Habitats Directive as Special Areas of Conservation (SAC) and now form part of the UK legal framework following the UK's exit from the EU:

- Folkestone to Etchinghill Escarpment
- Wye and Crundale Downs, National Nature Reserve
- Queendown Warren, Local Nature Reserve
- Lydden and Temple Ewell, National Nature Reserve (on the AONB boundary)
- Park Gate Down
- Dover to Kingsdown Cliffs (the only SAC for the maritime chalk cliff features in the country)
- North Downs woodlands. The scarp slopes of the Medway Valley are designated for internationally important beech-yew woodland communities.

Management of these important sites rests largely with Government and public bodies, and specialist conservation organisations. However a number of key sites are in private ownership, such as parts of the Folkestone and Etchinghill escarpment owned by Eurotunnel, and the Medway Valley escarpment by Lafarge or Trenport Holdings.

Kent

Downs



Of recognised county level importance the Local Wildlife Site network is also critical in conservation of the landscape and wildlife and is felt to be at increasing risk; research by the Kent Nature Partnership showed limited reference to Local Wildlife Sites and Biodiversity Opportunity Areas in Local Plans despite the importance of these sites is recognised in the Natural Environment White Paper and Lawton review. In total Special Areas of Conservation (SACs), Sites of Special Scientific Interest (SSSIs) and Local Wildlife Sites (LWSs) cover some 16% of the AONB.

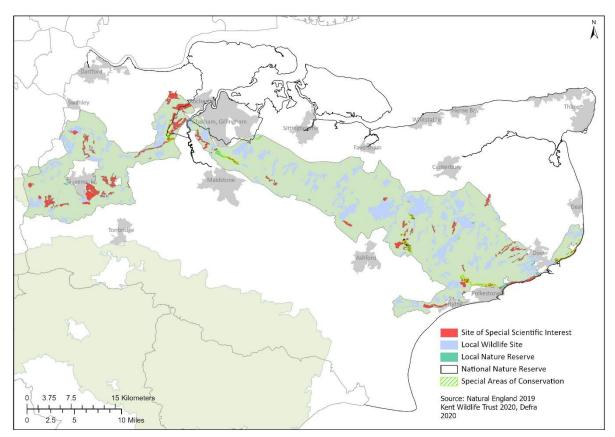


Figure 5.4 Nature Conservation Sites in the Kent Downs AONB

5.3 Biodiversity - main issues, opportunities and threats

Despite the extent of recognised and recorded nature conservation sites in the AONB some are losing species and condition, elsewhere habitat loss and change, alien species, pests and disease and the impact of climate change are damaging and degrading the biodiversity of the Kent Downs. Many important plant and animal species depend on suitable long-term management of appropriate habitats in the wider countryside.

In the context of continued biodiversity loss and while a wide range of national and local policy development is live there is an opportunity for the Kent Downs AONB partnership to influence policy development so as to benefit the characteristics and qualities of the Kent Downs.



a. Growth and an increasing population along with increased public access to sensitive sites have been identified by site managers as a key issue in maintaining the quality of special habitats. This is in part a 'problem' of the successful promotion of access to nature and creates the opportunity to create new, less sensitive places for people and nature and to reduce pressure on the most sensitive sites and species. Such an approach can be an important part of achieving intended biodiversity net gain.

b. Habitat fragmentation, damage from intensive agriculture, introduction of invasive species, decline, damage, and loss are recognised as issues across Kent Downs habitats. In response there is the opportunity to manage, extend and connect existing priority protected and designated sites and habitats as well as promote sustainable farming, create new habitat and areas of wilding as a critical step to conserve and enhance biodiversity and generating high quality Green Infrastructure for Kent in which the Kent Downs could play a focal role. Examples of new habitat creation, for instance from green hay from chalk grassland, show how positive changes can be achieved over time and with consistent intervention. The Kent Downs has been identified as a key area for enhancement for pollinators and is mapped as a 'B line' by Buglife, the Downs can also make an important contribution to Kent's Plan Bee.

c. Great uncertainty prevails over the livestock industry. A lack of grazing livestock or poor returns from managing remaining areas of semi-natural grassland, and other traditionally grazed habitats important in the Kent Downs (particularly small, inaccessible or unprotected sites) means that often the most effective and landscape appropriate way of securing the established wildlife interest as well as landscape quality (by grazing) is increasingly uncertain.

d. There is a general lack of awareness and understanding of the biodiversity resource and its designations; trends in biodiversity; the value of the nature of the Kent Downs and how it contributes to landscape condition, carbon sequestration, the quality of life, health and wellbeing and the economy is combined with an associated lack of funding and support for management. The Colchester Declaration promotes the restoration of nature if sufficient resources are made available.

e. Need to provide accessible and well-managed sites with easy access from urban areas to provide contact with nature, health and wellbeing benefits, as well as to reduce pressure on existing particularly sensitive sites is seen as an important opportunity particularly for the new Environmental Land Management Systems.

f. Need to respond to the repeated failure to meet UK Biodiversity targets (2010/ 2020*) and the opportunity for the Kent Downs AONB to make a significant local contribution to meet future targets.

JNCC report

g. Kent Downs landscape is sensitive to changes in climate, pollution and to more abrupt changes caused by extreme weather events; both are predicted. The UK and Kent Climate Change Risk Assessments identify key risks to Kent Downs biodiversity. At the same time the ability of each habitat to sequester carbon has been identified and could be an opportunity to link habitat creation to climate change mitigation; the so called 'nature based' solutions which will achieve multiple benefits for the public good.



h. The opportunity to develop significant collaborative partnerships and large-scale investment areas to secure intended net gain funding and to help meet biodiversity objectives of the plan.

i. In the light of new approaches to nature conservation such as wilding and intended net gain; there is an opportunity to create new and valued habitats and landscape character at a large scale, reflecting what exists and is valued but also resilient for the future increasing the abundance of nature in the Kent Downs. At the same time a significant risk exists for the loss of sites where previous environment schemes have achieved significant gains.

j. New crops (such as vines) and cropping patterns (such as zero tillage, agro-forestry and regenerative agriculture) create both challenges and opportunities for biodiversity landscapes of the Kent Downs.

k. In the context of the recent departure of the UK from the EU there remains considerable uncertainty covering wildlife regulations and payments for the enhancement of nature.

5.4 Biodiversity - aims

A landscape in which:

- 1. The rich diversity of natural features, wild animals, plants and habitats are recognised, conserved, enhanced and positively managed so that the extent and condition of key habitats is enhanced and the pace and scale of nature conservation is accelerated in a way that allows both rare and characteristic species to flourish and to be resilient to future change.
- 2. A functionally connected nature recovery network of well-managed, functioning, wilder and connected sites of biodiversity importance covers the Kent Downs. These provide habitats for locally typical and rare species and communities, places for people to connect with nature and the essential building block to achieve functional, resilient ecological networks.
- 3. Rare species confined to the Kent Downs are conserved and increased and distinctive and characteristic species of the Kent Downs which are more common and widespread flourish due to careful and sensitive management.
- 4. Comprehensive and easily accessible data informs and influences land management and development decisions and monitors changes to biodiversity.
- 5. The natural heritage and wildlife is recognised for its inherent value for contributing to the landscape character, nature based solutions to climate impacts, quality of life and the economic value of the Kent Downs.
- 6. Collaborative management at a landscape scale secures significant enhancement to the habitats and species, of the Kent Downs, improves resilience as a local response to the national and international challenges to biodiversity.
- 7. At least 75% if the 38 Sites of Special Scientific Interest (SSSIs) and Local Wildlife Sites in public or protective ownership in the Kent Downs are restored to favourable



condition by 2030.

5.5 Biodiversity – principles

- BD1 Creation of new habitats, wilding and connecting habitat corridors will be pursued, informed by the Lawton principles, landscape character, the needs for new recreation, the needs for resilience and the threats to existing habitats and species. Delivery will be through collaboration to establish resilient, functional ecological nature recovery networks and high-quality green infrastructure.
- BD2 Local, regional and national biodiversity targets and spatial priorities for habitats and species distinctive to the Kent Downs will be supported; a role for Kent Downs AONB landscape and partnership in delivering a wider Nature Recovery Network, the Kent Biodiversity Strategy and Colchester Declaration will be defined and delivered.
- BD3 Targeting of advice, grants and agreements to reduce fragmentation and enhance the biodiversity of the Kent Downs AONB will be pursued.
- BD4 The collection, promotion and sharing of information on land cover, designated wildlife sites, habitats and species to assist in effective biodiversity and landscape character management and monitoring will be supported.
- BD5 The protection, conservation, enhancement and extension of Kent Downs AONB priority and distinctive habitats and species will be pursued; the Biodiversity Duty of Regard will be actively promoted.
- BD6 The generation of sustainable markets for the products of sensitively managed UK Priority Habitats characteristic to the Kent Downs AONB will be supported.
- BD7 The Kent Downs AONB Partnership will be active in seeking to secure the best outcome for the biodiversity of the Kent Downs from the changing national policy framework.
- BD8 Generating a greater connection between people and nature will be pursued at the same time as dispersal of visitor pressure from sensitive wildlife sites where the biodiversity interest is at threat.
- BD9 The opportunities presented by intended Biodiversity Net Gain and other legislative changes are secured in the Kent Downs AONB in a way that support the vision, aims and principles of the Management Plan. Development permitted in the Kent Downs will secure 20% biodiversity net gain subject to further evidence and testing; any requirement will ultimately be decided and set out individual local authorities' local plans.



6. Farmed landscape

Contents

Summary record of changes	56
Our vision	
6.1 Overview and context	57
Farm tenure and farming type in the Kent Downs	57
Changing financial signals to farmers.	
Livestock farming in the Kent Downs	59
Arable agriculture	60
6.2 Farmed landscape - special characteristics and qualities	65
A mixed farm landscape	66
6.3 Farmed landscape - main issues, opportunities and threats	66
<u>6.4 Farmed landscape – aims</u>	
6.5 Farmed landscape - principles	

Summary record of changes

Note of changes following final comments from the Kent Downs AONB Joint Advisory Committee/ Jan/ Feb 2021

The viticulture studies are better referenced

Reference is made to the rare and threatened arable plants found in the Kent Downs

Our vision for the farmed landscape of the Kent Downs AONB

In 2031... the Kent Downs AONB is a place where agriculture takes and is appreciated for a pivotal role in the conservation of natural beauty and landscape qualities and character of the Kent Downs. Sustainable farming is the predominant land-use of the AONB and the heritage of mixed farming is retained in a contemporary context, supporting and enhancing landscape character, soils health, nature and is an important part of the Kent Downs contribution to achieving net zero carbon emissions. There is a greater public understanding of the roles of farming and more opportunities to gain carefully managed access to farmed landscape and to understand farming systems. Despite the changing context a broad range of crops are sustainably produced and are suited to the increasing extremes of climate, local conditions and market forces as well as the landscape. Naturally diverse permanent grasslands are well managed and orchards, plats and hop gardens retain an important place in the landscape. The flourishing number of vineyards are managed in a way that conserves



the characteristics and qualities of the AONB. The high-quality products of the Kent Downs are commercially successful and high environmental quality is a market advantage.

6.1 Overview and context

The Kent Downs AONB is principally a farmed landscape, with around 64% of its land classed as agricultural. Centuries of changing farming practices have shaped the landscape to create an important part of the natural beauty which is celebrated today. Historically the range of soil types of the Kent Downs has supported mixed farming practices where arable crop production has co-existed with livestock grazing and horticulture. The patchwork of land-use created by mixed farming is also vital for many valued plant and animal species associated with farmland. The farmed landscape is much valued for the access afforded along public rights of way, permissive paths and open access land.

Departure from the European Union is expected to be the most significant change to the context for farmers and land managers in the Kent Downs, since the UK joined the European Community in 1972. This management plan will operate during a period of substantial change in the farming economy. The intended direction of travel has been signalled in the Government's 25 Year Environment Plan the Agriculture Act (2020) and Environment Bill but agriculture is operating in an increasingly uncertain and volatile environment.

Farm tenure and farming type in the Kent Downs

Figure 6.1 indicates that the Kent Downs AONB continues to be a landscape of mixed agricultural use. There has been a reduction in overall farmland area as well as a rationalisation of farming practice. This data originates from Defra, Geographical breakdowns are only available in the years that correspond to the EU Farm Structure Survey, next updates expected early 2021 which will be inserted if available.

% of Farmed Land cover	1961	1972	1990	1999	2007	2008	2009	2010	2013	2016
Arable	53	64	58	55	50	54	55	54	52	54
Grassland	37	27	35	30	34	35	34	34	35	32
Grassland with scrub	0	0	1	9	Data not available					
Orchards and hops	7	6	4	4	2	3	2	2	2	2
Parkland	3	3	2	3	Data not available					
Area of Farmed Land (ha)	64,227	64,925	64,141	64,546	60,836	57,833	57,213	55,797	55,477	58,132

Figure 6.1 Farm Cover in the Kent Downs AONB



Figure 6.2 shows an increase in the changing nature of farm holdings in the Kent Downs, this picture is expected to change still further in the plan period. There has been a move to larger 'contract' farming and cooperative farming ventures, especially on the most productive land in order to achieve economies of scale, this can lead to larger fields to accommodate larger machinery and to crop rotations on a whole farm rather than field scale. The move to larger scale farming shown in Figure 6.2, can also lead to monocultures over large areas which

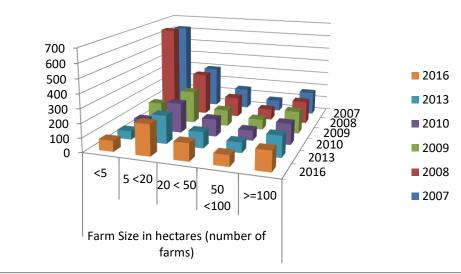


Figure 6.2 Farm Size in the Kent Downs AONB

consequently leads to lack of mosaic and therefore reduced opportunity for natural biodiversity, and increasing fragmentation of natural biodiverse pathways.

When medium sized farms are absorbed into larger holdings, farmhouses and buildings can be sold off with small holdings or to 'amenity' farmers and landowners who are not reliant on agriculture as a main income. The general setting and relationship between buildings in farmsteads and immediate landscape around farm buildings is becoming more 'suburbanised'. The separation of farm holdings and farm cottages and the increasing price of housing effectively prices agricultural workers out of the rural housing market.

An increasing focus for farm business is to enhance the skill base or human resource so that farm enterprises can remain viable, resilient and effective; operating sustainably with a strong knowledge base that encompasses the wide context that farming now operates within. At the same time the automation of elements farming means that low skilled work is less likely to be available.

Changing financial signals to farmers.

Since WWII early government policy and incentives encouraged increased food production. Farm businesses responded by adopting new crops, technologies and practices, which have seen a marked increase in crop production and efficiency of scale. In some cases, the cost has been the loss of landscape quality, biodiversity and historic features that have been part of the mixed farming landscape for centuries; elsewhere farmers have chosen to conserve and enhance the landscape at the same time as increasing productivity.

Where there has been removal of hedgerows, woodlands and field margins, deep ploughing



of grassland and drainage of wetlands, as well as the intensive use of pesticides and inorganic fertilisers the result is sometimes sterile farmscapes with little wildlife or reduced landscape interest, and damaged soils, albeit this form of agriculture is highly productive.

More recently the agricultural economy has been subject both to the removal of productionbased subsidy and to increasing volatility driven by global markets and climatic fluctuations affecting both produce value and production costs. These pressures require farmers to make increasingly market led decisions and to use up to date methods to retain competitive advantage, reduce risk and add financial and environmental resilience. At the same time public opinion and Government policy has strengthened in favour of environmentally sensitive farming that produces high-quality food with less cost on the public purse.

The departure of the UK from the EU brings with it potentially significant changes and challenges and substantial amounts of uncertainty. The signals from Government through the Agriculture Act and Environment Bill indicate that future public financial support for agriculture will be focused on 'the public good'; this will include new access opportunities; enhancement of water, soil and air, investments in nature recovery and in landscape beauty, so called ecosystems services. The details of the new Environmental Land Management systems will be piloted and implemented during the plan period and the Kent Downs AONB Unit will be delivering a 'Farming in Protected Landscapes' programme.

Livestock farming in the Kent Downs

Sheep and beef cattle play an important part in the AONB land-based economy and form an important part of the mixed farming landscape. There has been a continued decline in livestock numbers (particularly sheep which have nearly halved in number since 1990). Grazing is important to retain the special character of the AONB particularly in permanent semi natural grasslands. Grazing animals are linked to greenhouse gas emissions and there is a focus on reducing meat consumption as part of the response to climate change; in this context it is important to note that low intensity grazing on natural sites has a much lower greenhouse gas footprint than many other sources of beef and lamb. The decline in livestock numbers is expected to continue following the UK exit from the EU the High Weald AONB has researched opportunities to redress the change (Restocking the High Weald report) – many of the proposals are applicable to the Kent Downs.

There are multiple pressures faced by livestock enterprises. The loss of grazing livestock and skilled graziers due to the poor economics of grazing, has led to areas of grassland that were previously grazed, falling out of use only to be ploughed up for crops, planted with trees, converted to leisure use or scrubbed over through abandonment, indeed research by the <u>University of Sheffield (2020)</u> shows that tree planting may become more financially viable than sheep farming. At the same time the role of sustainably managed livestock in improving soil quality is increasingly understood and there is a potential that rotational agriculture may increase in response to soil degradation.



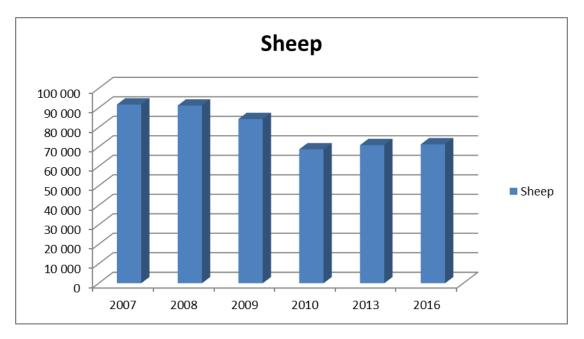


Figure 6.3 Sheep numbers in the Kent Downs AONB

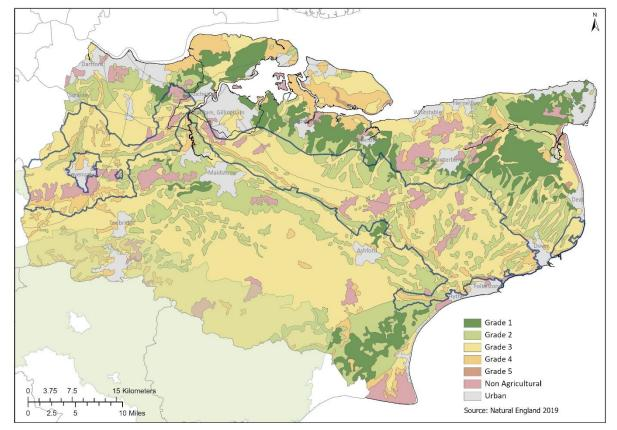
Horses are an increasingly common grazing animal in the AONB; equine management is classed as leisure rather than and agricultural use. Equine activities play an important role in the AONB land-based economy and can provide a market for local farm produce for feed and bedding for instance. If managed in a sustainable and sympathetic manner, horse grazing can make a positive contribution to the management of the pastoral quality of the AONB's natural beauty. However examples of good practice can be difficult to find and the impacts of growth in equine enterprises have tended to detract from the Kent Downs landscape character, creating subdivided paddocks, new structures, overgrazing, lighting and ménages. Good practice guidance has been published for the management of land for horses in the Kent Downs AONB.

Arable agriculture

Part of the mixed farm picture of the Kent Downs landscape arable agriculture is an important economic component of the Kent Downs. Key crops include wheat, oil seed rape and barley. There is an unusually high amount of grade 2 and 3 agricultural soils in the AONB, when compared with other Protected Landscapes, making arable agriculture viable with parts of the AONB being a focus for production based agriculture. Arable crops are undifferentiated commodities with generally little opportunity to add value in the farm enterprise and local economy. Like many types of agriculture, arable farming is increasingly driven by technological innovation which can lead to the simplification of crop rotations and field patterns but can also drive greater precision and efficiency. At the same time the role of minimal or no tillage farming in improving soil quality is increasingly understood and there is a potential that this form of cultivation as well as other regenerative agricultural practice may increase in response to soil degradation and climate change mitigation and resilience.

Arable field wild-flowers are amongst the most threatened groups of plants in the UK. Some of the arable farmland of the Kent Downs include some of the most valuable sites for these





plants in Britain, notably Ranscombe Farm nature reserve. The Kent Downs offers the potential to enhance the abundance of these most threatened plants

Figure 6.1 Agricultural land classification in Kent

Orchards and Fruit

Traditional orchards of large trees with understorey grazing are much valued in the landscape and rich in wildlife however they are difficult and uneconomic to manage and many have been grubbed or replaced by more productive and labour-efficient, safer, smaller fruit trees grown in closely spaced rows. Their greater uniformity and more intensive management have reduced the associated wildlife and landscape value of these orchards. They do, however, provide a modern and important link to a valued historic landscape; orchards can be important for biodiversity, carbon storage and the local economy.

Other horticultural activities add variety and interest to the AONB landscape. For example, lavender, as a crop for essential oils has replaced a number of hop gardens, and a rapidly increasing number of vineyards have been planted adding a new hue to the AONB scenery. A further locally distinct landscape feature is the production of cobnuts in the south east corner of the Greensand Ridge, centred around Platt and Plaxtol (a cobnut orchard being called a plat)

The area of orchards and hop gardens in the AONB has decreased by nearly 50% since 1961 (70% nationally). There has however been a recent upturn in orchard planting including walnuts and new fruit varieties such as apricots which could increase significantly if the predicted climate changes take place. Additionally, the use of polytunnels has increased slightly.



Vineyards are a rapidly increasing component of fruit growing in the Kent Downs Vineyards are often located in prominent positions in the landscape and by their nature tend to be highly visible. Viticulture is a high value, high profile activity, generating relatively high levels of employment when compared with other agricultural uses. Careful vineyard management can present opportunities to create new areas of flower-rich grasslands and species rich hedgerows, however there are often development pressures associated with viticulture, including the establishment of wineries, visitor centres, wire works and provision for workers which can be landscape detractors. The Kent Downs AONB Unit has led a Test and Trial researching best practice in vineyards for Defra's Environmental Land Management scheme; the recommendations will be promoted in the AONB and amongst other National Landscapes.

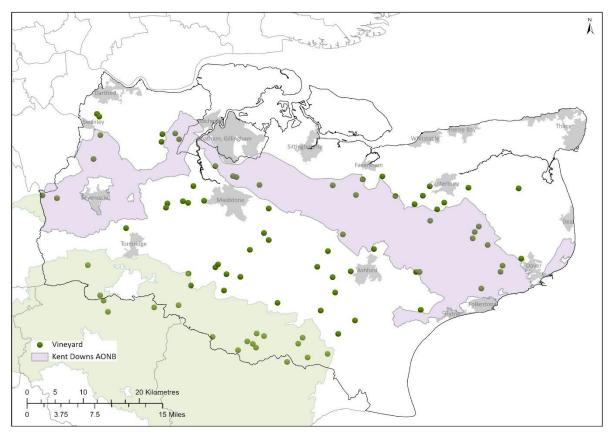


Figure 6.2 Vineyards in the Kent Downs AONB (will be updated in final plan)

While currently covering a small area of the AONB the use of polytunnels and glass houses is anticipated to continue increasing (together with the associated transport and storage infrastructure) in order to meet the needs of post EU exit fresh food supply, quality standards and a longer season as required by customers. Polytunnels can be significant detractors from landscape character and qualities in the Kent Downs and in its setting, poly tunnels and glass houses can create high demands for water and create drainage problems. Poly tunnels are temporary developments and often now use hydroponics meaning that their location is no longer connected to soil type, meaning that less sensitive locations can be chosen. As temporary developments decommissioning strategies should be established and enforced. The horticultural sector is a small but often prominent feature in the AONB landscape and significant to the rural economy. Link to guidance



Agriculture and Climate Change

Climate change adds a further powerful influence with agriculture having an important role both in adapting to the changes already in train and mitigating further impacts. The IPCC Special report on Climate Change and Land (2019) brings a special focus on the place land management and agriculture has in responding to climate change. Agriculture has been a significant net contributor to carbon, methane and nitrous oxide emissions globally, at the same time agriculture is extremely sensitive to climate change impacts, in particular changing weather patterns and increasing extremes in weather events.

The IPCC report emphasises that most land-related responses that contribute to climate change adaptation and mitigation also combat land degradation and enhance food security, as well as contributing to sustainable development and other societal goals, so called 'co-benefits'. The Committee on Climate Change report on land use (2020) promotes low carbon farming techniques, a reduction in the most carbon intensive products, more tree planting and increasing agro-forestry and further increases in bioenergy crops.

The National Farmer's Union (NFU) and Country Land and Business Association (CLA) have both recognised the important risks of climate change and role that farming has in response. The NFU have published a plan to meet net zero carbon from agriculture by 2040 which includes increasing efficiency, enhancing carbon storage in soils and woodlands and coupling bioenergy with carbon capture. Other approaches where agriculture can have an important mitigating effect as well as engendering adaptation include evolving agricultural systems including supporting nature-based solutions to climate change and carbon management, regenerative agriculture and agro-forestry.

There is an important role for agriculture in Kent Downs to adapt to and mitigate the urgent climate impacts.

Farmsteads and Historic farm buildings

Historic farm buildings are an important cultural part of the landscape and are the category of historic building most at risk; farmstead guidance prepared by the Kent Downs AONB Unit in partnership with English Heritage and Kent County Council seeks to secure this important special characteristic in the Kent Downs.

Agri-environment schemes and Environmental Land Management

The public farm payment arrangements are critical to the management of the Kent Downs landscape with agri-environment and cross compliance schemes having made an important contribution to landscape conservation.

Since its inception in 1991, the Countryside Stewardship Scheme (CSS) which was followed by the Environmental Stewardship Scheme (ESS) and subsequently the current Countryside Stewardship (CS) have brought positive changes to the landscape, wildlife and historic features of the AONB and continue to do so. Such schemes have achieved significant enhancements to the landscapes of the Kent Downs, 39,699ha (45%) of the AONB (this equates to 74% of the utilisable agricultural area) is managed under agri-environment schemes, 262 agreements are in place. This includes 5,538ha of managed grassland with 487ha with public access payments. 734ha of unimproved chalk grassland and 250ha of semi improved chalk grassland.

The eastern part of the Kent Downs AONB has been the focus of a 20-year programme



which has applied Countryside Stewardship payments to deliver landscape scale conservation in the farmed environment. A consistent 1:1 approach of advice and support in five focused areas of 50-80km2 and to groups of 12 to 20 farmers has created large areas of restored and recreated grassland. The figures and outcomes are impressive with over 900Ha of arable and species poor grassland now converted to wild-flower rich meadows 300Ha of which have been sown with native, local wildflower mixes.

The exit of the UK from the EU brings with it an opportunity to look again at how public funding supports farming and land management to enhance landscapes, improve access and respond to the climate emergency and take part in nature recovery. The Environmental Land Management systems are being tested and co-designed with farmers and land managers and pilots of a new scheme which will use public money for public good will run in the mid-term of the plan period and the Farming in Protected Landscapes Scheme will be established. Much remains to be defined but the 'public goods' have been clearly signalled by the 25 Year Environment Plan and the AONB Unit has run three tests and trials for Defra.

Collaborative approaches to farming and the landscape

Research and pilots in various Nature Improvement Areas, such as the Marlborough and South Downs add to the east Kent work led by Natural England and show the greater potential for landscape and biodiversity gain from wide collaborative management across farm holdings (clusters) rather than at a single farm holding level. This approach can address the issues of managing ecosystem services and seeking payment for them. Given future natural resource management issues and the importance of the farmed landscape to the natural beauty of the Kent Downs, a wide collaborative approach to farming and landscape could form an innovative future approach to landscape management in the Kent Downs. Farmer cooperation is an important theme in the developing Environmental Land Management approach.

Nitrate Vulnerable Zones and catchment sensitive farming

An important part of the AONB is covered by Nitrate Vulnerable Zone s(NVZ). The NVZ programme aims to reduce nitrate pollution in water through regulation of how and when nitrogen is applied to land, the management and storage of manure and the use of cover crops. Farmers in a Nitrate Vulnerable Zone are required to follow mandatory rules to tackle nitrate loss from agriculture, Countryside Stewardship schemes target areas of the Kent Downs AONB to assist with the management of the water environment.

Catchment Sensitive farming advice (provided by Natural England and Commercial Water Companies) looks to address the diffuse water pollution from agriculture at source, pathway and receptor sites. It provides both 1-2-1 advice and farm cluster workshop and training events for farmers and looks to collaborate, negotiate and influence in a well-informed way to achieve pragmatic outcomes. Relevant to this is the ban on Metaldehyde for outdoor use in agriculture and the recent Farming Rules for Water legislation which protects water from runoff (soil, fertiliser and manures); this has 8 rules based around assessing risk and taking the appropriate steps to avoid or mitigate.

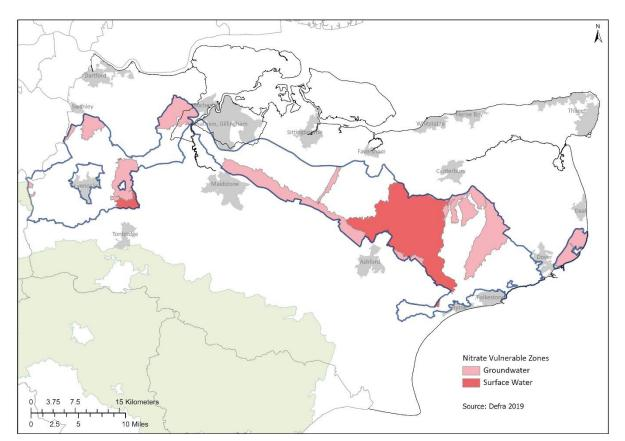


Figure 6.3 Nitrate Vulnerable Zones

Farm Diversification Activity

Farms have been diversifying their businesses for many years; this provides a way to increase returns for the enterprise, stabilise incomes and utilise farm resources effectively. Farm diversification can be carried out in a way which supports the wide objectives of the Kent Downs AONB Management Plan. Equally diversification, for instance to some renewable energy technologies or intrusive leisure activities can run counter to the characteristics and qualities which are valued. The Kent Downs AONB partnership promotes an integrated approach to farm diversification, balancing business, planning and environmental issues when considering diversification proposals.

Access and Understanding

Access to the farmed landscape is much valued and important for health and well-being; at the same time the negative impact of access on farm enterprises is an increasing concern of farmers and farm managers. In the context of new arrangements for farm payments carefully managed access could form a diversification opportunity at the same time as providing public good and managing and mitigating impacts on the farm enterprise. The findings of the Kent Downs access Test and Trial clearly set out exciting opportunities to overcome the barriers to access for more and more diverse people in a way that can benefit farmers and land managers.

6.2 Farmed landscape - special characteristics and qualities

Kent

Downs



A mixed farm landscape

Kent Downs farmland is characterised by a tradition of mixed farming, with arable crops and grasslands, occasional orchards and platts set among a lattice of ancient woodland, hedgerows, copses and individual in field and hedgerow trees.

A key part of this mixed farm landscape, arable agriculture has always been an important part of the character of this landscape. The area of arable land has fluctuated only slightly over the 50 years since designation. The seasonally changing colours and hues of arable agriculture and grassland typify the rich heritage of mixed farming. The Kent Downs are particularly notable for rare species associated with arable agriculture particularly the rare wildflowers found on reserves such as Ranscombe Farm and farmland birds.

Pastoral landscapes are a particularly valued component of the Kent Downs; permanent, flower rich grassland, including neutral grassland in some valley bottoms, grazed flood meadows but most notably chalk grassland found often on the dramatic chalk scarps and on 'shaves' in the dry valleys. In many cases the chalk grassland is of International importance for its wildlife. More productive grasslands, sometimes form part of farm rotations.

Orchards and horticulture play an important part in the special character of the AONB landscape, the regular striate form enhancing the rise and fall of the land. Teynham (just north of the AONB) became the site of the first 'mother' nursery for commercial fruit orchards in England in the days of Henry VIII, and there is still a concentration of top and stone fruit (tree fruit) and hop growing along the northern fringes of the Mid Kent Downs. In the Kent Downs it is the traditional cherry orchards which are particularly distinctive.

The Kent Downs AONB has, along with the South Downs National Park and Surrey Hills AONB, has become the target for increasingly confident and capable English wine growing and production. There has been a rapid expansion of vineyard areas in the AONB have been planted with vineyards since the publication of the last AONB Management Plan; subject to market conditions this is expected to continue to grow at a rapid rate and is creating a new character. Studies (2020, 2021) prepared by the Kent Downs AONB Unit and South Downs National Park Authority into the impacts and opportunities arising from viticulture conducted in the Kent Downs, Surrey Hills AONBs and the South Downs National Park clearly demonstrate both the potential impacts of viticulture on the landscape and how to draw public good benefits from viticulture as well as other row fruit growing.

6.3 Farmed landscape - main issues, opportunities and threats

- a. Need to balance viable, resilient and competitive farming enterprises with the need for sensitive environmental management in a landscape of national importance.
- b. Decline in farmland area of the Kent Downs, grazing livestock enterprises and loss of skilled graziers.
- c. Substantial uncertainty about the farming and land management economy and its wider context driven by volatility in agricultural commodity prices (both scale and speed), the impact of trade negotiations and future public payment arrangements post EU exit.
- d. Uncertainty and limited funding for agri-environment (Environmental Land



Management) schemes and the incentives they offer, particularly in the face of rising farm gate prices, along with the ending of long run Stewardship schemes. This issue is counter balanced by the considerable opportunities to enhance farming's role in responding to climate change, delivering nature recovery and new access opportunities as well as other 'public goods' identified by ELMs.

- e. Ploughing of permanent grassland and previous stewardship land as a response to uncertainty about the future farm payment environment is an identified risk.
- f. Changes in landholdings and land management practice. Loss or amalgamation of medium-sized mixed farms and growth of large units with 'share' or 'contract' farming often with an associated loss of crop diversity and establishment of small farming units/residential or leisure owners, where farming is not the main source of income and experience and continuity of land management are not guaranteed.
- g. Rationalisation of the farming system and loss of the mixed farming landscape, diversity and distinctiveness and selling off of farmhouse and buildings/cottages from the farmland estate; separating land and accommodation changing the character and landscape setting of former farmhouses; estate cottages and farm buildings.
- h. Given the relatively high proportion of grade 2 and 3 land there is a need to encourage investment in landscape character management in areas of 'productive' agriculture.
- i. Farm diversification and development activities such as increased equine facilities, permitted rights afforded to farm building conversions, shooting and field sports, alternative crops (e.g. lavender, biomass energy crops, vineyards) and non-agricultural enterprises (e.g. self-catering cottages, glamping and new uses for traditional farm buildings) can have important detracting impacts as well as benefits to the characteristics, qualities, and rural economy of the Kent Downs.
- j. Increasing use of polytunnels to provide high quality, low 'food mile' soft and stone fruit and other high value produce but can be important detractors from the landscape.
- k. The need to manage adaptation and mitigation strategies for climate change in a way that supports landscape character and qualities; for instance promote low carbon farming, soil restoration, regenerative agriculture, agro-forestry, natural flood management, sensitive water storage sensitive design in new agricultural buildings.
- I. The opportunity to develop a wide collaborative approach to farmland management in the Kent Downs and build on the long-term strategic approaches and to create a nature recovery network in the Kent Downs.
- m. Lack of public awareness of the links between food and farming and land-based activities, environmental issues, landscape conservation and management is combined with an increasing wish for access to land and the opportunity presented by the development of the ELMs to radically change this position and manage the impacts of access in a positive way.
- n. Historic farm buildings are the category of historic building identified as being most at risk and the historic character of farmsteads is being lost.



o. Rural crime and antisocial behaviour are an important cost to farm economies making it harder for farmers and land managers to accept further access or manage land sensitively and can make the landscape feel unmanaged and unwelcoming to the public.

6.4 Farmed landscape – aims

The Kent Downs remains principally a farmed landscape where the character and qualities of the landscape are supported by strong, viable, resilient and sustainable farming enterprises and where:

- 1. Public payments support the objectives of the AONB management plan which forms the strategic framework for Environmental Land Management. The conservation of landscape character and diversity, the restoration and enhancement of wildlife habitats, the conservation of historic and cultural features, responses to climate change and the welcoming of people to enjoy the landscape, are all integrated and complementary activities to contemporary, competitive, sustainable and resilient farming.
- 2. The mixed farming landscape is promoted in a modern collaborative context and at a landscape scale; the benefits of previous public investment in agri-environment and former set aside schemes are retained and good and innovative land management practice which supports and enhances the ecosystem services of the AONB is encouraged to all agricultural enterprises, farm owners and managers.
- 3. Farm diversification and development activities conserve and strengthen landscape character, qualities and local distinctiveness.
- 4. Locally produced, high-quality and sustainably produced food is available and environmental quality is a market advantage.
- 5. There is heightened awareness and understanding by residents and AONB visitors of the importance and fundamental role played by farming, and the connection between landscape conservation, environmentally responsible farming and high-quality food are appreciated by all people.

6.5 Farmed landscape - principles

- FL1 The Kent Downs AONB will retain the mixed farming character for which it is valued.
- FL2 The targeting of public agricultural payments to make a positive, landscape scale contribution to conserving and enhancing the special characteristics, qualities and landscape character of the Kent Downs AONB and supporting ecosystems services and public wellbeing will be pursued using the AONB Management Plan as the strategic framework.
- FL3 Farming practices that improve the Kent Downs AONB landscape character and qualities, or mitigate damaging impacts, will be supported and pursued through guidance.



- FL4 The use of integrated whole farm and farm cluster planning which includes a business planning, landscape, heritage, biodiversity and habitat assessments and supports ecosystems services will be pursued.
- FL5 Farm diversification activities will be supported if they help achieve the vision, aims and principles of the Kent Downs AONB Management Plan.
- FL6 The production, supply and marketing of Kent Downs AONB produce derived from environmentally sensitive management will be encouraged and supported.
- FL7 Proposals for conversion from agricultural land to leisure use and the creation of both agricultural and non-agricultural structures must demonstrate that there will be no individual or cumulative negative impact on the landscape character and qualities of the Kent Downs AONB.
- FL8 A collaborative, long term 'cluster farm' approach to achieving the farmed landscape objectives of the Kent Downs AONB will be pursued.
- FL9 To meet the green house gas targets for the Kent Downs AONB the adoption of new and modified farming approaches to climate mitigation and adaptation and soil enhancement that produce co-benefits for landscape and biodiversity will be supported where they support the character and qualities of the Kent Downs.
- FL10 Activities will be supported that increase wider public understanding of farming and the benefits that the farmed landscape can bring for high quality food production, recreation, well-being, nature conservation, the historic environment, landscape and a buoyant rural economy will be supported.



7. Woodland and trees

Contents

Summary record of changes	71
Our vision	71
7 Overview	72
7.1 Ancient woodland	73
7.2 Tree pests and diseases	73
7.3 Coppice woodlands	74
7.4 Shooting in woodlands	
7.5 Climate change, trees and woodlands	75
7.6 Forestry and woodland in public ownership	
7.7 Health and wellbeing from trees and woodlands	
7.8 The canopy approach	
7.9 A Tree Champion and Tree Strategy	
8 Woodland and trees - special characteristics and qualities	
7.2 Woodland and trees - main issues, opportunities and threats	
7.3 Woodland and trees – aims which support the sustainable management of woo	
and trees	79
7.4 Woodland and trees - principles that support the sustainable management of	
woodlands and trees	79

Summary record of changes

Note of changes following final comments from the Kent Downs AONB Joint Advisory Committee/ Jan/ Feb 2021

Minor clarification of wording regarding sustainable timber

Removal of reference to a 'policy' – replaced with 'principle'

WT 10 wording slightly amended from 'master planning approach' to 'strategic, coordinated approach'

Our vision for woodland and trees in the Kent Downs AONB

In 2031... the characteristic Kent Downs network of woodland and trees is greater in extent and is conserved and enhanced for its landscape, wildlife and historic value as well as its



vital role in mitigating climate change and supporting nature recovery. Sustainably managed woodlands and trees are resilient to stressors such as pests, disease, visitor pressure and climate change, they provide inherent mitigation and adaption to that change. Buoyant markets for woodland products support the productive, sustainable management of trees and woodlands; new woodland and tree establishment; high quality multi-functional management provides well-used places for leisure and recreation, health and wellbeing and are rich in characteristic wildlife.

7. Overview

The Kent Downs AONB is one of Britain's most wooded landscapes and it contains a nationally significant amount of ancient woodland. The woodland component of the landscape has its roots in the often poor clay with flints soils on valley sides or steep slopes which are difficult to farm, woodlands have been retained in some of the sporting estates. Woodland covers around 23% of the AONB and is the second largest land-use after farming, tree canopy cover which includes trees outside woodlands in the Kent Downs.

Difference between England National Forest Inventory Map 2012 & England NFI Map 2018

	Gained 2012-		
Interpreted Forest Types	2018 (ha)	Lost 2012-2018 (ha)	Net (ha)
Assumed woodland	4.40	1.69	2.71
Broadleaved	82.48	40.02	42.46
Conifer	10.58	2.22	8.36
Coppice	3.40	0.00	3.40
Felled	0.64	0.00	0.64
Ground prep	1.11	1.59	-0.48
Low density	3.13	0.00	3.13
Mixed mainly broadleaved	1.07	0.00	1.07
Mixed mainly conifer	1.13	0.81	0.32
Young trees	19.91	11.76	8.15
Woodland	127.86	58.09	69.76

(source: Forestry Commission 2020)

The highest woodland concentrations in the AONB are found on the Greensand Ridge between Sevenoaks and Tonbridge; along the chalk escarpment in West Kent; in large blocks in the mid Kent Downs; above the Stour Valley and in areas of the East Kent Downs plateaux. Much of the AONB's woodland comprises, fragmented sites in disparate ownership, a situation exacerbated by the increase of wood lotting (breaking up woods into multiple small ownerships). Wood lotting research in Kent has found some negative impacts; often woodland management is absent and the ability to manage woodlands as a whole can be compromised. However, new owners are often motivated to improve and understand woodland wildlife and heritage.

The declarations of climate and environmental emergencies has placed a new focus on woodlands and trees and in particular woodland and tree establishment – the Kent Downs AONB landscape can support more woodlands and in particular trees outside woodlands.



Trees and woodlands provide significant amenity and economic value, iTree surveys can assist in quantifying this benefit and in Kent a Natural Capital account is being prepared which will provide more information on the ecosystems services and value of trees and woodlands as well as other natural assets in Kent and the Kent Downs.

7.1 Ancient woodland

Whilst all woodland is important to the character and qualities of the AONB almost 70% of the Kent Downs woodland is ancient woodland, around 30% of this is plantation on ancient woodland sites (PAWS) (3,585ha); areas of ancient woodland where non-native species have been planted, generally in the 20th century. The careful, gradual restoration of PAWS sites to native species composition is a current priority for woodland management. The Forestry Commission strategy for ancient woodland is described in the

https://www.gov.uk/government/publications/managing-ancient-and-native-woodland-inengland.

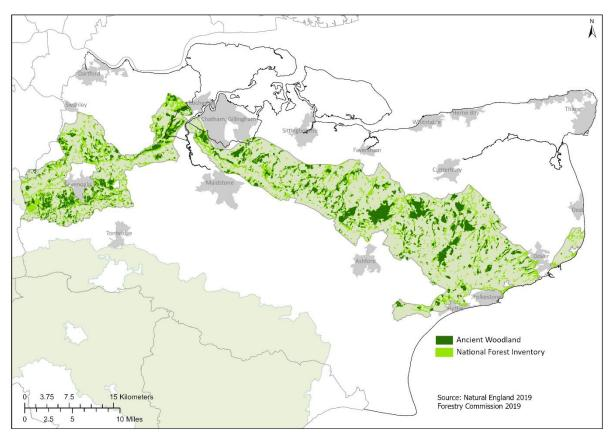


Figure 7.2 Woodland cover in the Kent Downs AONB

7.2 Tree pests and diseases

Ash is a particularly prominent tree in the Kent Downs AONB, both in the woodlands and hedgerows ash forms an important component of the landscape and was a major component of regeneration following the 1987 storm. The Kent Downs woodlands were one of the first areas in Britain to experience widespread infection from Ash Dieback (*Hymenoscyphus fraxineus*); the landscape implications are already serious with whole woodlands filled with dead and dying ash trees, trees outside woodlands dying and being felled and clear evidence that the impact is intensifying and spreading across the Downs. There is an



increasingly serious risk to the ecosystems services provided woodlands and the health and safety of the public and woodland workers in particular. The Kent Downs has been identified as an Important Ash Area by the Joint Nature Conservation Committee (JNCC), reflecting the prominence of Ash in the landscape and the associated nature conservation interest.

Ash Dieback is only one of many tree diseases and pests which are affecting or expected to affect the Kent Downs landscape; in the period of the last plan sweet chestnut blight and Oriental chestnut gall wasp have been recorded in Kent; Phytophthora spp have potential serious tree health implications; oak processionary moth has been extending from London into the Downs and in 2019 infected imported oak trees were intercepted in or near the Kent Downs. An important issue for the commercial woodlands is the eight-toothed spruce bark beetle (Ips typographus) which has been recorded in Kent; it is a serious pest of spruce with a potentially significant impact on the British forestry industry. Grey Squirrel have an important impact on the ability to produce high quality timber and various species of deer are reported to be increasing and spreading in the Downs affecting planted and regenerating trees and the woodland ground flora. The Government has published a Tree Health Resilience Strategy (2018) and Research Strategy for Ash Dieback (2019) along with an Ash Dieback tool kit which was developed by the Tree Council that have informed the drafting of the revised plan and provide a helpful strategic context but do not create a landscape recovery plan. It is important that woodland management to mitigate the impacts of pests and diseases is as carefully conducted as in other circumstances.

Tree planting and woodland establishment is an increasingly important priority nationally, there is a target to establish 30,00Ha of new woodland in England by 2025 and 30,000Ha across the UK every year until 2050. Ensuring the biosecurity of nursery trees is vitally important to ensure that more tree diseases are not established which are likely to vastly outweigh any benefit that new planting might bring; a bio-secure standard for nursery stock (Plant Healthy) was established in 2020. Trees can be very good at establishing themselves, especially where there are nearby appropriate seed sources; new planting is not always the best or most effective way to establish new woods or even trees outside woodlands, tree planting should be used where natural regeneration is not a viable option or the outcome would be detrimental, for instance where unsuitable seed trees are common.

7.3 Coppice woodlands

Throughout the AONB coppiced sweet chestnut is common, often planted into ancient woodland over the last two centuries. Historically sweet chestnut coppice was used for pit props in the east Kent coalfields and for fencing and hop poles. Latterly, as these industries declined, chestnut coppice went for hardwood pulp at the nearby paper mills which have now closed. Chestnut is still coppiced for high value fencing and more recently for the supply of wood chip for heat and fuel for Sandwich combined heat and power. Like ash, sweet chestnut is facing several diseases which may seriously affect its productivity and viability in the Kent Downs and there is concern about the future resilience of single species woodlands.

The continuation of coppicing is important for landscape and biodiversity conservation. Much of the AONB's woodland landscape was once characterised by blocks (cants) of coppice stools cut on regular cycles. Many ancient woodland animal and plant species require coppice management which cyclically opens up the woodland floor to light. Coppice with standards creates edges and mosaics of high canopy with taller and shorter coppice stands, providing a diversity of ecosystems within the woodland habitat. Establishing and managing



coppicing is difficult where deer populations are high because re-growth can be browsed off. It has been noted that deer populations in Kent woodlands are growing (The Deer Initiative); it is important to maintain deer numbers at a level that does not prejudice the reestablishment of coppicing the regeneration of trees and woodlands and the quality of the woodland ground flora..

The relatively new practice of 'wilding' taken forward to enhance biodiversity may be a way to emulated some of the beneficial effects of coppice for woodland diversity and create open areas in woodland, but is likely to detract from the potential for woodland products to be harvested.

In Kent, Sussex and Surrey there remains a coppice industry which, although small and threatened, is showing signs of resurgence and could provide a basis from which to return the coppice woodland of the Kent Downs to rotational management and thus continue a management tradition with origins in the Neolithic period.

7.4 Shooting in woodlands

The Kent Downs landform and landscape character makes its woodlands suitable for shooting, particularly pheasant shooting which is thought to be one of the most important economic drivers for woodland management. Where game bird management is poor the quality of woodland biodiversity is damaged and grey squirrel numbers can increase, at the same time game management can align with conservation aims where not intensive and doesn't restrict woodland management.

7.5 Climate change, trees and woodlands

Climate change puts a special focus on the woodlands of the Kent Downs. The Forestry Commission has identified a series of key impacts which include declining tree health and limited mortality in some native species but increasing productivity for others, particularly where water and soil nutrients are available, changes to ground flora, loss of drought sensitive species particularly on shallow soils, damage from extreme events and the expectation that forests and woodland will become increasingly seen as a cool shady refuge for healthy exercise, whilst public access to forests may be interrupted by closures due to storm damage, and roads and paths being washed away. Trees and woodlands are acknowledged to be important carbon sinks through the biomass of trees and in the associated soils. The use of timber in building and for other permanent uses is an effective way of 'locking' carbon dioxide and removing it from the atmosphere; using timber from coppice for heat and heat and power is a low carbon emissions source of energy (compared with fossil fuels), it encourages woodland management which is effective at accelerating carbon sequestration and is a sustainable supply of energy but does not 'lock' carbon. The wood fuelled combined heat and power plant at Sandwich has provided a major new demand point for timber grown in Kent (160K tonnes each year).

The Woodland Trust report 'Adapt or Die' suggests that beech, a feature in parts of the Downs, may no longer be viable in the Kent Downs by as soon as 2050, anecdotal evidence suggests that mature trees are most vulnerable to the climatic changes. Forestry Commission research indicates that the Kent Downs will be a refuge for lowland woodland types as climatic conditions change. Additionally sweet chestnut, being a species of Southern Europe, is likely to be well adapted to the predicted conditions and coppicing is thought to be a way to make the woodland ecosystem more resilient. The relatively single species nature of many chestnut woodlands makes them potentially less resilient to the predicted impacts of climate change as well as disease.



As part of the strategy to reach net carbon zero by 2050 the Committee on Climate change has recommended bringing 80% of woodland into active management by 2030, it has also promoted significant new tree planting across Britain. The Kent Downs AONB can accommodate new woodland, woodland expansion and in particular trees outside wood while, at the same time enhancing landscape character and providing other 'co-benefits' such as flood amelioration, wildlife enhancement, new economic forestry and new access opportunities. During the plan period a tree establishment strategy will be published for the Kent Downs AONB.

7.6 Forestry and woodland in public ownership

The Kent Downs AONB contains large areas of Forestry England owned land (1,560ha); much of this is plantation on ancient woodland sites (conifer and broadleaf); the policy position for which is to return to broadleaved woodland over time. Forestry England owned woodlands are popular with visitors and public usage can be high near urban areas. Kings Wood is home to the Stour Valley Creative Partnership collection of artist's interventions; several notable pieces appear on a sculpture trail albeit there has been limited commissions in recent years. There are several examples of community owned and managed woodlands in the Kent Downs and this enthusiasm is an important opportunity for the future sustainable management of the woodlands and trees of the AONB.

7.7 Health and wellbeing from trees and woodlands

Trees and woodlands have been demonstrated as providing many health and well-being benefits, Forest Research, for instance has identified key beneficial characteristics in its publication 'Trees and woodlands: Nature's health service', new approaches to woodland recreation for health and well-being, such as 'forest bathing', are increasingly popular and also have demonstrable benefits for participants. New research identifies the critical function of the vegetation of the Kent Downs, in particular trees and woodlands, in mitigating air pollution.

7.8 The canopy approach

The recognition of the importance of the whole tree canopy, not just woodland cover is growing. Woodlands and trees outside woodlands together provide an ecological and landscape network which is much valued for its scenic beauty but also for the functions, or ecosystems services it provides; supporting wildlife diversity, climate mitigation and adaptation, water management and clean air. There are significant challenges to the health and extent of the tree canopy of the Kent Downs in particular from tree disease and pests at the same time farming systems which integrate trees with other farm crops can be a way to extend and connect the canopy.

7.9 A Tree Champion and Tree Strategy

The Government has appointed Sir William Worsley as the Tree Champion with an agenda of setting a direction for the country's trees and woodlands over a 25 year period. More tree planting has been an important priority and it is expected that a draft England Tree Strategy will be published early in the plan period.

8 Woodland and trees - special characteristics and qualities



Woodlands and trees are a vital part of the Kent Downs' natural beauty, providing a green, tranquil mantle to the upper slopes of the escarpments and valleys. The woodlands emphasise the undulating nature of the dip slopes and scarp and frame the agricultural lower slopes and settlements. Individual, fine and ancient trees along with in field and hedgerow trees are an important, characteristic and sometimes dramatic element of the landscape. The woodlands and trees of the Kent Downs are much valued for the sights, sounds, wildlife, cultural meaning and narrative as well as for recreation, to improve health and well-being they provide.

Almost 70% (12,114 ha) of the Kent Downs woodland resource is ancient woodland (continuously present since at least 1600). The Kent Downs' ancient woodland is nationally significant representing (3.3%) of the total in England and Wales (Natural England, Ancient Woodland (England) Inventory).

Ancient woodland is irreplaceable and valued for its cultural, landscape and biodiversity importance and the products it supplies. Some ancient woodland may represent our only link with the original post glacial 'wildwood' and is more likely to contain vulnerable animal and plant species than any other habitat. Ancient woodlands can also include physical evidence of former landscape management practices. The rich but sensitive ground flora of ancient woodlands – bluebells, wood anemones, ramsons and yellow archangel – and the bird song of warblers, nightingale and nightjar and the rare and beautiful butterflies, even the dank scents of rotting leaves in the winter are part of the natural beauty of the AONB. Much of the valued woodland wildlife, invertebrates, lichens and fungi, are associated with old trees, deadwood or open ground and are restricted to ancient woods and wood pasture. The ancient woodlands of the Kent Downs also preserve the evidence of thousands of years of human activity in earthworks, monuments and place names.

The diversity of woodland types broadly follows the different soil types within the AONB, including clay (with ash, hornbeam and oak); chalk (with ash, beech and yew) and free draining sands (with oak, birch and beech). Lowland beech yew woodland is particularly distinctive in the Kent Downs and is of European importance.

Trees outside woodlands; in field trees, hedgerow trees and individual notable trees are a particularly important and vulnerable part of the landscape of the Kent Downs and are generally unlikely to regenerate under current land management systems; each tree is an ecology and has a story. Often prominent in land and streetscapes, trees outside woodlands are an important quality of the landscape.

8.2 Woodland and trees - main issues, opportunities and threats

- a. There has been an increase and intensification of the impact of pests and diseases on woodlands and trees and this is expected to continue; the approach to woodland and trees in the landscape should be responsive and secure sustainable management as well as achieve resilience to this significant threat.
- b. There is a need to ensure that markets for woodland products secure sustainable woodland management which support landscape character, wildlife and the local economy.
- c. There is a need to build an appropriately trained and equipped work force with the



capacity to both generate and take advantage of new markets.

- d. Restocking on woodland sites, woodland creation and tree planting needs to be resilient to future climates mixing natural regeneration and planting schemes use a diverse range of appropriate species which are certified as bio secure and ideally of local provenance. (NB the use of species found previously in the area, such as lime and elm, and appropriate non-native stock are being considered as a response to the impacts of climate change, pests and disease but this is not conclusive and there is a need to be open to new approaches).
- e. The implications of climate change put a special focus on Kent Downs woodlands for both adaptation and mitigation responses; the resilience of woodlands and trees and a strategic approach to woodland and tree cover expansion are a key consideration.
- f. The diversity of type and motivation of wood owners and the rapidly changing woodland context means there is a need for consistent intervention and advice to support sustainable woodland management.
- g. The emphasis on multi-purpose woodland use is supported but can bring challenges for owners and managers and it can be the case that recreation, biodiversity and landscape management are do not bring commercial returns. Woodland recreation provides many benefits but increasing pressure is sometimes considered an increasing issue for woodland management, affecting commercial options, biodiversity and visitor experience.
- h. Intensive agriculture, infrastructure and building developments and pre-development felling can lead to the loss and fragmentation of woodland and transitional habitats around woods; there has been a reported increase in advance felling on sites where development is being sought.
- i. Pheasant and other game bird rearing can cause a loss of biodiversity and landscape value but where managed well can support sustainable woodland management.
- j. There is a need to take a strategic approach and propose long term management solutions to minimise biodiversity loss, to promote woodland regeneration and reduce fragmentation of woodlands and to limit the long term impact of disease and pest species in Kent Downs woodlands.
- k. There is a need to support the use of the UK Forestry Standard and Grown in Britain certification for woodland products.
- I. There is a need for the restoration and management of open space in woodlands, particularly woodland rides and glades and to carefully consider the opportunity for a wilding approach and the reintroduction of woodland species in certain circumstances.
- m. Insufficient understanding of the value, condition and location of 'veteran' trees, specimen trees outside woodlands and standing /lying deadwood in woodlands and parkland for landscape, biodiversity, cultural and historic reasons.
- n. The need to harness the popular value of woodlands to improve understanding, engage new management arrangements and wider community and individual



involvement, health and well-being.

- o. The historic features contained in woodlands can often be overlooked, there is a need to ensure that they are better understood conserved and protected during woodland management operations and through the application of the UK Forestry Standard.
- p. The need to continue to promote and secure the restoration of PAWS sites through guidance and management support.

8.3 Woodland and trees – aims that support the sustainable management of woodlands and trees

A landscape in which:

- 1. The irreplaceable fine tree and ancient woodland characteristics and qualities, cultural heritage and landscape character is restored, conserved and enhanced.
- 2. The retention and sustainable management of woodlands and trees provides beautiful landscapes, recreation and education, carbon sequestration, timber, a sustainable source of renewable energy, an important wildlife habitat and assists with adaptation to the impacts of climate change.
- 3. Existing woodland is retained and expanded areas of woodlands and trees form functional ecological networks alongside other key habitats of the AONB in order to encourage resilience to the impacts of climate change and enhance landscape character and quality; the canopy cover of the Kent Downs is increased. A tree establishment strategy is agreed for the AONB
- 4. Woodland ecology and archaeology is well understood, conserved, enhanced and recognised for its value.
- 5. There are sustainable levels of access to woodlands for, health, well-being, recreation and leisure with wider, more inclusive opportunities for people to benefit. Careful management ensures the conservation and enhancement of the special characteristics and qualities of woodlands and trees.
- 6. The sustainable production of high-quality timber and valuable underwood is stimulated through sustainable market demand.
- 7. A collaborative approach is taken to the management, enhancement and establishment of trees and woodlands of the Kent Downs is taken.

8.4 Woodland and trees - principles that support the sustainable management of woodlands and trees

WT1 The extent of woodland, transitional habitats around woodland and trees outside woodland in the Kent Downs AONB will be retained, connected and extended.



- WT2 A strategic, collaborative approach will be pursued to secure sustainable multipurpose woodland and tree restoration, management and establishment that reduces fragmentation, responds carefully to the impact of pests and diseases and does not risk further pests and diseases, conserves and enhances the special qualities and character of the landscape, the resilience of woodlands and trees and benefits people's enjoyment, health and well-being.
- WT3 The managed, gradual conversion of plantations on ancient woodland to deciduous woodland will be supported where locally distinct woodland types, tree species and bio-secure principally local provenance tree stock or natural regeneration are used.*
- WT4 Training, accreditation and wider understanding of woodland management to woodland owners and workers, local people and visitors will be encouraged and supported.
- WT5 The restoration and management of woodland open habitats and spaces, such as rides, glades, and wood pasture, for landscape, biodiversity and archaeology conservation purposes will be supported.
- WT6 The identification, protection, management, planned replacement and reintroduction of trees outside woodlands including fine specimen and 'veteran' trees will be pursued. This will include developing a Kent Downs based ash dieback recovery plan as part of wider woodland and tree establishment plan for the AONB.
- WT7 Positive and strategic management interventions to overcome damage to woodlands, such as from disease, illegal and harmful recreation, an expanding deer population, poorly managed use for game rearing, livestock and development associated with wood lotting, will be pursued.
- WT8 In response to pressures on woodlands and the positive motivations of many new woodland owners, co-ordinated actions and the development and promotion of guidance and support which integrates sound landscape, heritage and biodiversity management will be supported.
- WT9 New markets for sustainably produced, appropriately certified woodland products and marketing initiatives will be supported.
- WT10 Research to understand the ownership patterns and motivations of woodland owners will be encouraged to support a coordinated, strategic approach to the conservation and enhancement of the woodlands and trees of the Kent Downs.
- WT11 The identification and review the extent of ancient woodlands using up to date methodology will be supported.

* Principle WT3 may be amended only on the basis of sound evidence to reflect the possibility that non-native tree stock of native species could be more resilient to climate change impacts, a position statement will be prepared as part of the delivery of the AONB Management Plan.





8. Historic, Cultural and Scientific Heritage

Contents	
Summary of changes	82
<u>Our vision</u>	82
<u>8.1 Overview</u>	83
8.2 Historic and cultural heritage - special characteristics	83
8.3 Historic Landscape Characterisation	85
8.4 Artistic, cultural and scientific importance	87
8.3 Historic and cultural heritage - main issues, opportunities and threats identified	89
8.4 Historic and cultural heritage - aims	90
8.5 Historic and cultural heritage - principles	90

Summary of changes

Note of changes following final comments from the Kent Downs AONB Joint Advisory Committee/ Jan/ Feb 2021

References to scheduled and unscheduled historic environment changed to designated and non-designated heritage assets.

HCH 3 now includes support for revision of the Historic Landscape Characterisation of the Kent Downs AONB

Our vision for the historic, cultural and scientific heritage of the Kent Downs AONB

In 2031... the rich heritage of historic landscape, buildings, settlements, sites and their settings that characterise the Kent Downs' historic and cultural fabric are maintained in favourable condition and are enhanced to reflect their local character and significance. The environmental performance of historic buildings is enhanced in a way that is sensitive to their character. They are understood and cherished by local people and visitors alike for their intrinsic value and for their important contribution to quality of life and rural economy. Vibrant and exciting artistic and cultural interpretation and celebration of the Kent Downs is supported and strong partnerships for the arts and cultural development in the Downs is in place and delivering extraordinary, contemporary work enjoyed, created by and inspiring



wide and diverse publics.

8.1 Overview

The Kent Downs is a significant cultural landscape; the UN definition of cultural heritage encompasses natural heritage which is the understandable focus of much of the plan for an Area of Outstanding Natural Beauty however the concept of landscape encompasses much more than nature and landform and if we are conserve and enhance this cultural landscape the plan must encompass wider components of landscape, including tangible and intangible cultural heritage. By affording adequate focus to the historic and cultural heritage of the landscape the fundamental objective of the AONB; being recognised and valued, is more likely to be achieved as is its conservation and enhancement. This approach supports the IUCN objective to provide a framework to underpin active involvement by the community in the management of valued landscapes or seascapes and the natural and cultural heritage that they contain

Virtually every facet of the Kent Downs has been shaped by thousands of years of human activity – in the fields and woods, tracks and lanes and villages and hamlets, an indelible memory of past times has been left to us. At the same time the extraordinary landscapes Kent Downs are particularly closely linked to the lives and inspirations of many of our greatest artists, scientists and leaders. While the landform and geology underlies its beauty, the Kent Downs AONB is very much a cultural landscape.

8.2 Historic and cultural heritage - special characteristics

There is a strong 'time depth' to the Kent Downs landscape and in its setting which adds to its distinctive, ancient feel. Glimpses of prehistory can be caught at various places across the AONB. Numerous Palaeolithic flints have been discovered in the AONB taking human activity back to the lower Palaeolithic period. Artefacts found on the higher land of the Kent Downs indicate the, probably occasional, presence of Mesolithic people. Notable traces of Neolithic culture are present in the lower Medway Valley in the form of megalithic burial monuments and structures which include Kit's Coty, Little Kit's Coty and the Coldrum Stones. There are also earthen long barrows, particularly in the Medway and Stour Valleys. Bronze Age round barrows are dotted across the landscape and the Iron Age saw the development of massive hill-forts like that at Oldbury Hill near Ightham as well as widespread farmsteads and rural settlements.

Kent was probably the scene of the Roman invasion of Britain in AD43 and almost 400 years of Roman occupation have left their mark. The Roman road network, stretching in straight lines across the landscape is still represented by, for example, Stone Street which connected Canterbury with the port at Lympne and sections of Watling Street linking Dover, Canterbury, Rochester and London. Indeed throughout history Kent has been in the front line of exchange and conflict; this role has left an indelible prints on the landscape expressed in routeways and castles, trenches and docks.

The increasing sophistication and landscape impact of agriculture is recorded in the lynchets found throughout the Kent Downs. There is evidence that Roman and Iron Age field and settlement patterns have strongly influenced the landscape we see today.

Estate centres like Wye and Charing were established in the Anglo-Saxon period. From this time on the carving out of fields from woodland, known as assarting, and unenclosed wood pasture commons appeared in the Kent Downs landscape. Churches were also erected which formed the beginnings of the parochial structure that has continued to the present day.



Droveways, connecting estate centres with summer pastures in the Weald have left their mark in the particularly distinctive north-east to south-west orientation of the road network across much of the Downs which provides a 'grain' to the landscape.

The commons or 'minnises' of the high clay caps of the Kent Downs are believed to have been established by the Anglo-Saxon or early medieval period and form distinctive open areas of rough grass, bracken, heather and gorse. Many have now been enclosed but open minnises most notably Ewell Minnis near Dover and Stelling Minnis remain as important remnants of previously more widespread landscape features.

The Norman invasion saw the coming of the castle, varying in scale from that at Dover, the 'key' to England, to smaller structures of local lords, such as the ring-work and bailey at Thurnham. Villages grew into towns and churches were rebuilt in stone, ecclesiastical interest in the countryside is witnessed by monastic houses and the palaces of the Archbishop of Canterbury for example at Otford and Charing, both of which are located on the 'Pilgrims Way' or old road, itself an ancient route linking England to the continent. Local man John Kempe established the medieval college at Wye, in 1447 when he was Archbishop of York.

The character of the Kent Downs landscape was well established by the Tudor period. There were many nucleated villages or hamlets clustered around flint and brick churches and greens, as well as settlements along river valleys and routeways and spring line settlements at the base of the escarpment. Land was cultivated and grazed throughout the AONB and the many isolated farmsteads bear testimony to this agricultural history. It is believed that complex patterns of enclosure, particularly in the more fertile areas, have been created in part by the influence of the Kentish custom of 'Gavelkind' inheritance where property was divided equally rather than being allotted to the oldest heir, producing a multiplicity of holdings.

The selling off of church lands following the Reformation led to the growth of country estates with their parks and gardens which cover an important part of the AONB. Designed landscapes in the Kent Downs include Godmersham and Chilham in the Stour Valley, Doddington and Belmont Parks in the mid Kent Downs and Bourne Park and Higham Park on the River Nailbourne.

Along the White Cliffs Heritage Coast, facing as it did potential attack from mainland Europe, there is a rich heritage of defence structures, including Dover Castle and the Western Heights, 19th century Martello towers and the concrete and brick remains of anti-invasion structures and colossal gun emplacements of the two World Wars. Valuable but non-designated 20th century defensive heritage exist across the Downs but away from the coast, examples include the numerous structures and features at Detling airfield. Other, more contemporary heritage features include the remains of, brick fields, railway arches, lime kilns, chalk pits ranging from small village pits to large sites associated with the Medway cement industry remind us of the various scales of industry found in but mostly around the landscape of the Kent Downs.

Aside from these grand and dominant historic sites and structures, the multitude of smaller cultural and historic features also help characterise the landscape of the AONB. These are the traces of ordinary people who have worked the land for centuries and have shaped its special character. Networks of ancient, often 'laid' hedgerows which still provide enclosure for livestock; wood and field banks which marked boundaries between different manors or estates, picked out with pollarded or 'stubbed' ancient trees; field patterns and lynchets



revealing ploughing patterns from centuries ago; hollow ways and sunken lanes, now often byways, carved into the land by millennia of passing feet and hooves; and dene holes (deep excavations into the chalk) and borrow pits where rock and minerals were excavated by hand.

The Kent Downs has a rich tradition of half-timbered and weather-boarded buildings. There is also a legacy of locally distinctive architecture in locally derived building materials such as Ragstone, Flint and Chalk. Soft red bricks and peg-tiles lend colour and here and there long-straw thatching can be seen. The conservation and enhancement of these diverse buildings requires local sources of building materials, as well as skilled crafts workers who understand and respect the building traditions of the past and the architectural vernacular.

There is still much to discover, for example, the Kent Downs continually reveals archaeological surprises, often of national importance; the significance of the unknown historic heritage, as well as that which is undesignated is felt to be underplayed and more focus should be afforded to it.

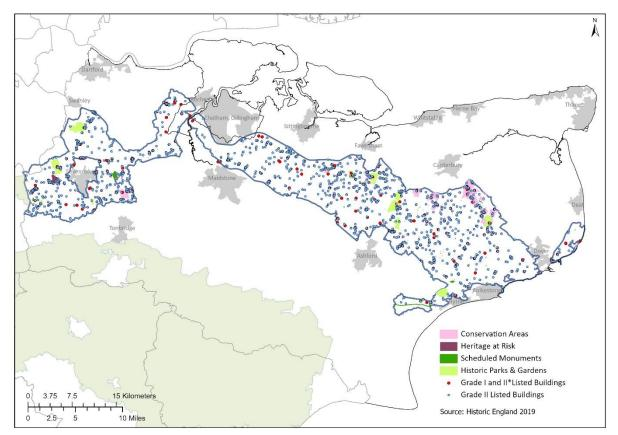


Figure 8.1 Heritage Features in the Kent Downs AONB

8.3 Historic Landscape Characterisation and Heritage Strategies

'Every place, like every person, has its distinctive character, in large measure determined by its inherited features such as streets, hedges, archaeological sites, buildings or place names. Understanding this character is one of the starting points for deciding a place's future, the first step in working out how places can be made better in the future' (Historic England).



Historic Landscape Characterisation describes landscape character based on historical attributes surviving in the present landscape. Kent was one of the first counties to prepare a historic landscape character map on a county wide basis. The mapping is intended to provide broad scale and overall assessment of historic character.

The Kent Downs AONB is made up mainly of a 'field pattern' historic landscape type, covering approximately 63% of the area. Whilst this historic landscape type is further defined into subcategories, there is no predominant field type. Woodland landscape types also feature heavily with some large tracts being present in the east of the AONB. Also notable are the presence of a large number of areas of parkland, indicating the importance of the managed estates within the landscape.

As part of this review of the Kent Downs AONB Management Plan the Landscape Character Assessment has been revised and updated; closer attention to historic landscape character has been incorporated.

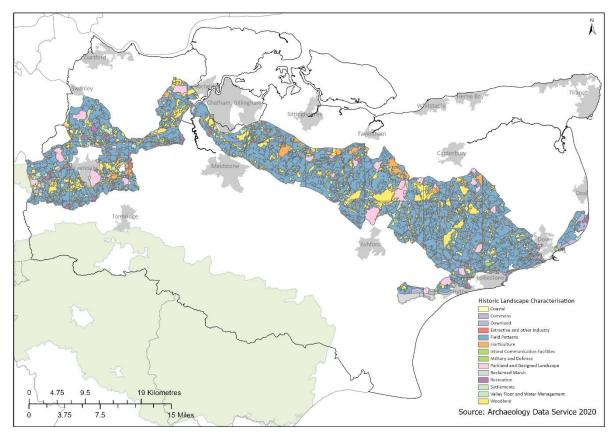


Figure 8.2 Historic Landscape Characterisation of the Kent Downs AONB

Several Local Authorities with land in the Kent Downs AONB have taken forward Heritage Strategies which contain comprehensive assessment of the heritage of the area and recommendations for its conservation and enhancement, such strategies cover the AONB and its wider setting. The NPPF states that plans should set out a positive strategy for the conservation and enjoyment of the historic environment, including heritage assets most at risk through neglect and decay. Heritage Strategies are an important source of evidence in support of the vision aims and principles of the AONB Management Plan.



It is recognised that there may be archaeological sites within the AONB that do not relate to the existing landscape. An example is Palaeolithic sites whose landscape of origin was very different from the landscape today. There will be times when the management of the modern landscape conflicts with the needs of such sites and it is important that they are not negatively impacted by modern landscape management needs.

8.4 Artistic, cultural and scientific importance

The extraordinary landscapes Kent Downs Area of Outstanding Natural Beauty are particularly closely linked to the lives and inspirations of many of our greatest artists, scientists and leaders.

When the nation voted in a BBC poll for our 'greatest Britons' the top vote was, perhaps unsurprisingly, for Sir Winston Churchill and 4th was Charles Darwin, both lived in and were inspired by the landscapes of the Kent Downs.

Churchill's early life is described as 'itinerant' but when he did decide to put down roots it was at Chartwell in the western part of the Kent Downs. It is said that the tranquillity of the place captivated him along with the views which stretch far across the Weald. Churchill apparently said that "I bought Chartwell for that view." It was, however, also only 25 miles from the House of Commons, despite this convenience, his view was that "a day away from Chartwell was a day wasted".

The characteristics of Chartwell which so inspired Churchill are also some of those which remain highly valued by people today; the views from the Downs were one of the most important 'targets' when the Kent Downs was designated an Area of Outstanding Natural Beauty and when we ask people what they most value about the Kent Downs today, it is the scenery and views which always come top. Along with this the tranquillity that the Downs afford in an increasingly busy county is much cherished.

Darwin lived and worked at Downe House just beyond the western edge of the Kent Downs, the chalk landscapes of the Downs were a crucial part of his studies. Dubbed 'Darwin's landscape laboratory' the downland landscape is of critical scientific importance and unique cultural significance as the place in which the theory of evolution by natural selection was developed. When Downe House and the surrounding landscape was placed on the tentative list for World Heritage Status it was the Chalk landscapes that 'provided unique insights into the scientific understanding of natural life and biodiversity. The ideas that were developed from daily observations and experiments at Downe have had a profound influence on the life sciences, medicine, agriculture, philosophy, the creative arts and general views of humankind's relation to other living creatures in the natural world.'

In the Canterbury Tales, Chaucer assembles a motley band of 29 pilgrims at the Tabbard Inn in Southwalk. Together, they travel the old pilgrimage route to Canterbury Cathedral to visit the shrine of St Thomas. Famously Chaucer describes: *From every shire's end/Of England, to Canterbury they wend/The holy blissful martyr for to seek/That him hath helped when that they were sick*" There is no certain route that pilgrims followed but certainly the modern day North Downs Way and Pilgrims Way along with old routeways and churches which still punctuate the landscape of the Downs were features of pilgrimage.



Fine houses with their parks and gardens can be found across the Kent Downs, of these Godmersham frequently hosted Jane Austen 'who would spend weeks at a time with her brother Edward, his wife Elizabeth and their children, for whom she was a much loved aunt. Godmersham is believed by many to be the inspiration for her novel Mansfield Park (1814).

Charles Dickens had many connections with the Downs, including the village of Cobham where the Leather Bottle pub is known to many as Charles Dickens' favourite Ale House. According to the pub, 'the great man not only used the inn and often stayed; he also featured it in The Pickwick Papers, for it was here that the lovelorn Mr Tracy Tupman fled after being jilted by his sweetheart Rachel Wardle, where he drowned his sorrows in Mr Pickwick's company.'

Bishopsbourne was sometime home to novelist Joseph Conrad, Ian Fleming referenced the extraordinary views from the White Cliffs in Moonraker and much more recently Riddley Walker by Russell Hoban, a post-apocalyptic science fiction novel set in Kent where the Devil's Kneading Trough at Wye features as 'Mr Clevver's Roaling Place'.

Perhaps it is visual artists that draw most from landscape; in the Kent Downs the Darent Valley is especially notable as being 'indelibly associated with one of the greatest of English Romantic artists, Samuel Palmer. For a brief period, the landscape inspired some of the most intense paintings in the history of British art, so original that Palmer's contemporaries laughed; but they are now recognised as uniquely personal expressions of a vision of England much closer to that of William Blake than the more traditional views of J.M.W. Turner and John Constable.

'Few landscapes in England are so closely associated with a single artist. The only comparable example is the Stour Valley in East Anglia, where Constable, who was born at East Bergholt, captured the rivers and farmhouses, the gentle hills and varied vegetation, in a succession of naturalistic paintings from the beginning of his career to the late 1820s.... Palmer ..worked in a wholly individual manner, inspired by Blake's technique, by Old Master prints, and above all, by the possibility of experiencing in the Darent Valley the visions of ideal landscape, of paradise, that he had been seeking. For Palmer, like Blake, believed that the second coming of Christ would take place in England, not in the 'dark Satanic mills' of the north, but in the land of 'mountains green, 'pleasant pastures, and 'clouded hills'. In a sense, Palmer found in the Darent Valley the epitome of 'England's green and pleasant land' as described by Blake.' Colin Harrison Senior Curator of European Art Ashmolean Museum

More recently Thomas Sidney Cooper's painted in the Stour Valley and Henry Moore lived and worked in the Kent Downs at Kingston near Canterbury where again the landscapes of the Kent Downs were seminal in his work; 'It was this landscape that had a profound influence on Moore's work. His time there allowed him the space to carve in the open air and to indulge his life-long preference for a natural setting for his sculptures.'

Moore began filling this rural landscape with wood obtained from a Canterbury timber yard and blocks of Hopton Wood stone that came from Derbyshire. These were erected in the garden and surrounding countryside. He later wrote, "Living at Burcroft was what probably clinched my interest in trying to make sculpture and nature enhance each other."

Ideas for his sculptures were taken directly from natural forms such as stone, pebbles and pieces of wood. Sketchbooks from the 1930s show the artist's constant obsession with nature and the progression from natural forms to sculptural ideas; some of them providing



source material for much later sculptures. "Space, distance, landscape, plants, pebbles, rocks, bones, all excite me and give me ideas" explained Moore.

There is strong contemporary interpretation and artistic celebration of the Kent Downs AONB landscapes. In Kings Wood near Ashford a collection of sculptures within the forest respond to the place and the Stour Valley Creative Partnership commissions new and young artists to respond to the beauty of the woods. Along the National Cycle Route 2, a series of commissions forms the Chalk and Channel Way; from sculpture to poetry, artists have been inspired by the dramatic coastline between Folkestone and Dover. Most recently a commission taken forward by the AONB Unit's Ash Project titled 'Ash to Ash' by Ackroyd and Harvey creates a dramatic and fitting artistic response to the urgent issue of Ash dieback.

The Kent Downs landscape continues to be influential and inspirational to contemporary artists and cultural life, and this quality needs to be celebrated, engagement widened and made more diverse linked to culturally led regeneration activities and promoted more widely.

8.3 Historic and cultural heritage - main issues, opportunities and threats identified

- a. The need to increase understanding, engagement, awareness of, and inspiration from, the historic, artistic, built and cultural heritage of the Kent Downs; and to encourage greater opportunities for the historic and cultural heritage to inform contemporary decisions, landscape management, regeneration and place making.
- b. The need to conserve and protect the historic environment, both above and below ground, designated and non-designated. Issues include the effect of deep ploughing, the introduction of (deep rooting) energy crops and arable conversion on sites containing buried archaeological remains, heritage crime, and development affecting or in the setting of historic buildings.
- c. The gradual degradation of the landscape and its historic features caused by localised actions of land managers, permitted developments. infrastructure development, utilities, roads and railways. These might include new or widened accesses, hedgerow damage and vehicle movements.
- d. Climate change also offers an increasing threat to heritage assets through the drying and waterlogging of archaeological sites and the impact of more severe weather events on both archaeological sites and historic buildings.
- e. Recognition and reinforcement of special historic landscape character and the local distinctiveness of settlements, settlement patterns, farmsteads, ancient routeways, buildings and design in the Kent Downs landscape through the planning process as well as in, detailed historic characterisation, Heritage Strategies, Neighbourhood Plans, Village Design Statements and Conservation Area Appraisals.
- f. Dearth and loss of skills and local sustainably sourced materials for historic building conservation, informing new developments and sustaining traditional management approaches important to landscape character and qualities.
- g. The recognition of the importance of 20th Century heritage in the landscape.



h. The opportunity to work collaboratively with the Arts Council, Heritage Fund and cultural regeneration programmes such as the Medway City of Culture bid to secure new artistic and cultural activity and an intelligent, innovative curatorial approach to celebrate, understand and interpret the complex landscape components of the Kent Downs, research the dynamics of human experience in the landscape and support rural and urban regeneration.

8.4 Historic and cultural heritage - aims

A landscape in which:

- 1 The principal special characteristics and qualities of the historic character of the Kent Downs landscape, the sites and features, field and settlement patterns, villages, hedgerows, routeways, woodlands and parklands are recognised, valued, conserved and enhanced.
- 2. The historic environment helps shape new development in the AONB and its setting and contributes to a distinctive sense of place. This will be achieved by ensuring that the heritage is considered from the earliest stages of project development.
- 3. The economic and 'quality of life' benefits of living, working in and visiting an historically-rich, artistically and culturally inspiring environment is recognised and actively supported.
- 4. New developments respect and reinforce the traditions of the past, whilst integrating sustainable technologies and sensitive design.
- 5. The landscape context and setting of historic buildings, features and settlements is protected, conserved and enhanced.
- 6. Restoration and conversion of the built heritage and new developments reflect local character and will meet high environmental standards, using sustainably sourced, locally derived materials and skilled workers.
- 7. Communities are engaged and involved in the historic and cultural environment of the Kent Downs through methods such as conservation area management planning, village design, neighbourhood planning, place making and interpretation.
- 8. Vibrant and contemporary artistic and cultural celebration of the Kent Downs supports the conservation, interpretation, enjoyment, understanding and enhancement of the landscape and engages diverse publics.

8.5 Historic and cultural heritage - principles

- HCH1 The conservation and enhancement of the historic character and features of the Kent Downs AONB landscape will be pursued and heritage-led sustainable economic activity and tourism encouraged.
- HCH2 A wider understanding of the historic, cultural, scientific and artistic importance of the Kent Downs landscape and its historic character, including a review of the Historic Landscape Characterisation of the AONB, will be supported in part to inform the



interpretation and management of the AONB.

- HCH3 In recognition of the emerging national relationship with the Arts Council and arts and cultural regeneration efforts in Kent an arts and cultural strategy for the Kent Downs will be pursued.
- HCH4 The preparation and use of best practice guidance, promotion of skill acquisition and sourcing suitable sustainable materials for conserving, enhancing and adapting the historic and cultural environment to climate change will be supported.
- HCH5 Opportunities to develop contemporary and innovative artistic, historic, cultural and scientific interpretation and celebration of the landscape and people of the Kent Downs will be pursued.
- HCH6 The application of high standards of design sympathetic to cultural heritage within the AONB, identified in guidance including the AONB Landscape Design Handbook, Kent Downs Farmstead Guidance and any relevant local policy or management plans will be pursued.
- HCH7 The protection, conservation, and enhancement of heritage features under threat will be pursued through policies, projects, training and partnerships.



9. The Heritage Coasts

Contents

Summary of changes	
Our vision	
<u>9.1 Overview</u>	
The Heritage Coasts	
Seascape assessment of the Strait of Dover	
Marine Management Plans and Marine Conservation Zones.	
9.2 The Heritage Coasts - special characteristics and qualities	
9.3 The Heritage Coasts - main issues, opportunities and threats	
9.4 The Heritage Coasts - aims	
9.5 The Heritage Coasts - principles	

Summary of changes

Note of changes following final comments from the Kent Downs AONB Joint Advisory Committee/ Jan/ Feb 2021

No changes were requested

Our vision for the Heritage Coasts of the Kent Downs AONB

In 2031... the special place that the White Cliffs of Dover have in the hearts and minds of millions of people is justified by the reality experienced on the ground. Collaborative effort continues to transform the management of the coasts which meets the needs of the landscape, natural and historic environment and communities, while supporting the Covid recovery and sustainable regeneration of the coastal economy including of the coastal towns.

9.1 Overview

The magnificent chalk cliffs between Folkestone and Kingsdown form one of Britain's most evocative and best-known landmarks. For many they are the first sight of Britain while views to France hold a special appeal, where chalk and clay cliffs, also held in great national regard, mirror the landscape drama. The Dover Strait is one of the world's most important, recognised and busiest seascapes.

The Kent Downs has a special place in some of our most renowned literature, the White Cliffs, forever in the hearts and minds of our nation, appear in many well-known songs, stories and poems sometimes as a metaphor for the whole country; they are never so well



described as in King Lear as Gloucester entreats Edgar (Tom) to take him to the Dover Cliffs – he describes that;

'There is a cliff, whose high and bending head, Looks fearfully in the confinèd deep. Bring me but to the very brim of it, And I'll repair the misery thou dost bear With something rich about me. From that place I shall no leading need.'

Edgar describes the cliff;

'Come on, sir; here's the place: stand still. How fearful And dizzy 'tis, to cast one's eyes so low! The crows and choughs that wing the midway air Show scarce so gross as beetles: half way down Hangs one that gathers samphire, dreadful trade! Methinks he seems no bigger than his head: The fishermen, that walk upon the beach, Appear like mice; and yond tall anchoring bark, Diminish'd to her cock; her cock, a buoy Almost too small for sight: the murmuring surge, That on the unnumber'd idle pebbles chafes, Cannot be heard so high. I'll look no more; Lest my brain turn, and the deficient sight Topple down headlong.'

Globally coastal Chalk is scarce, the UK holds 57% of Europe's resource, Kent holds 35% of the UK resource.

The impacts of global climate change, including sea level rise and the greater frequency and intensity of storms, is projected to have a significant effect on the Heritage Coast, making adaptation strategies an important priority for the future management of the coast.

This extraordinary natural and cultural resource can strongly assist the regeneration and recovery of Dover and Folkestone and has been identified as the basis to secure World Heritage Site status for the Dover Strait. Recreation pressure has increased significantly in the plan period with the National Trust reporting over 10% year on year increases in visitor numbers and visitor car parks are regularly closed on account of capacity constraints. Visitor pressure is unevenly spread with Langdon Cliffs recording over 500,000 visitors each year and areas of Lydden Spout (also in National Trust ownership) only 4000 visitor movements.

Defence and invasion is one of the themes of the Heritage Coast and forms an important reference in the landscape. Features in the Kent Downs include the magnificent Dover Castle described as 'the key to England', Napoleonic Martello towers, the 'listening ears' built between the wars and superseded by radar installations some of which are now listed. World War II frontline fortifications, defences, gun emplacements and anti-tank devices are peppered along the coast.

Communication and cultural exchange are important themes. In 1899 the first international wireless transmission was sent from Wimereux to the South Foreland lighthouse. Cross channel trade and cultural exchange continues apace – the Strait of Dover being one of the



world's busiest shipping lanes. The close proximity of Dover Harbour and views of the Strait's central shipping channel means ferries and large cargo vessels are frequent features.

Arising both from conflict and seagoing exchange and transport there is an extraordinary and outstanding collection of wrecks comprising both air and water-craft, including the Dover Boat, the oldest sea-going boat in the world. Another example is the protected wreck of the Langdon Bay, located on the edge of Dover Harbour. It is thought to be the remains of a Middle Bronze Age vessel carrying a scrap metal cargo from France to Britain, indicating early cross-channel trade.

Navigation marks are often conspicuous in the landscape for example the National Trustmanaged South Foreland lighthouse, which stands 21 metres high on the headland, and a white windmill (near to the lighthouse).

The Heritage Coasts

England's 32 Heritage Coasts have been established in the best areas of undeveloped coast to:

- conserve, protect and enhance:
- the natural beauty of the coastline
- their terrestrial, coastal and marine flora and fauna
- their heritage features
- encourage and help the public to enjoy, understand and appreciate these areas
- maintain and improve the health of inshore waters affecting heritage coasts and their beaches through appropriate environmental management measures
- take account of the needs of agriculture, forestry and fishing and the economic and social needs of the small communities on these coasts

Natural England's Designation Strategy promotes AONB Management Plans incorporating policies for the management of Heritage Coasts at a strategic level. The National Planning Policy Framework (NPPF) recognises the importance of the special character of Heritage Coasts and advises that development should be consistent with that character.

The White Cliffs Countryside Partnership (WCCP) has a Heritage Coast management function as part of its purpose. In the previous management plan period, the Kent Downs AONB Unit worked in partnership to secure and then chaired the 'Up on the Downs' Landscape Partnership Scheme funded by the (then) Heritage Lottery Fund, the Scheme made significant and lasting investments in improving the condition of and partnership arrangements affecting the Heritage Coast and a wider inland area.

In the plan period of the last AONB Management Plan the National Trust has made important land purchases in the two Heritage Coasts and invested further in their conservation and enhancement, this new ownership arrangement, along with local partnership working has greatly increased the delivery of the Heritage Coast purposes. As a testament to the value placed by people on this area of coast, a National Trust appeal to purchase land reached its target of £1.2 m in just 19 days.



Seascape assessment of the Strait of Dover

The description of seascape character, like landscape character describes what is distinctive, special and characteristic in an area of sea (and land in coastal areas). Seascape character assessment is a tool and spatial framework to help integrate management decisions. Completed in July 2015 a full seascape character assessment of the Strait of Dover represents an important management resource. The study provides and evidence base to support marine planning and management as well as that of the coastal zone. The seascape character assessment has been used in support of the preparation of this Plan.

The assessment helped confirm the special characteristics and qualities of the Heritage Coasts and the priorities for management. The Strait is described as a cohesive seascape unified by geology, socio-economic functions, biodiversity, history, culture and intervisibility. The Strait is an area of multiple interests and values and the Assessment confirms the need for sensitive and integrated management which is clear in the vision, aims and principles of the plan.

The seascape character assessment has fed into the joint UK/ France Dover Strait Action Plan which while focusing on energy and climate change issues promotes several actions and activities which are coherent with the objectives of this Plan.

Marine Management Plans and Marine Conservation Zones.

Marine plans guide those who use and regulate the marine area to encourage sustainable development while considering the environment, economy and society. As a result marine plan policy topics across environmental sectors, economic sectors and social sectors are relevant to Kent Downs. Such policy topics can include Seascape, Biodiversity and Landbased infrastructure. AONBs are referenced in many numerous policies.

Heritage Coasts are included in Policy S-HER-1 (Heritage Assets) and Policy S-SCP-1 (Seascape) in the South Marine Plan. It is expected to be in similar policies in the South East Marine Plan.

The Heritage Coast east of Samphire Hoe will be covered by policies within the South East Inshore Marine Plan prepared by the Marine Management Organisation. The south east marine plan area includes tidal waters and extends to the mean high water springs mark. The Kent coast west of Samphire Hoe is covered by policies within the 2018 statutory South Marine Plan.

Described as 'blue belt' around the English Coast Marine Conservation Zones are areas designated by the Government to protect a range of nationally important, rare or threatened habitats and species. There are three designated MCZs close to or within the Kent Downs Heritage Coasts: Dover to Folkestone; Dover to Deal and the Folkestone Pomerania.



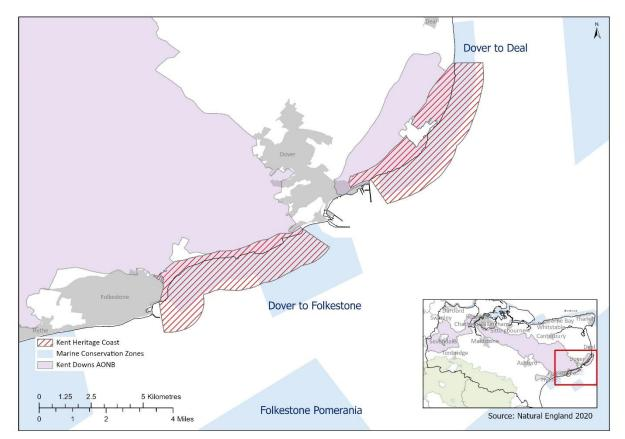


Figure 9.1 Kent Heritage Coast

9.2 The Heritage Coasts - special characteristics and qualities

The Heritage Coasts either side of Dover have been defined as some of the best undeveloped coast in England, they include the shoreline, cliffs and adjacent downland. The White Cliffs form part of the UK's national identity; forming a soaring landscape with a seascape of vast horizons of sea and sky extending westwards to the subtle crumbling Greensand and Clay cliffs of Folkestone.

Behind the rearing cliffs is a landscape of windswept coastal chalk downs, with further undeveloped areas of salt-wind sculpted scrub, open downland, and farmland punctuated by the remnants of thousands of years of exchange and conflict. The Heritage Coasts are one of the few places in south east England which offer a true feeling of 'wildness'. The ever-changing chalk cliffs, foreshore and seabed platform are home to distinctive wildlife influenced by the sea, climate, geology and exposure.

The wildlife of the Heritage Coasts is internationally important, the clifftops consisting of nationally important chalk grassland and scrub, the cliff-faces supporting important breeding sea bird colonies including increasing numbers Fulmars, Rock Pipits, Lesser-black backed Gulls and Peregrines. Seabirds wheeling high in the sky connect the sea and sky.

The cliffs and grassland contain rare plants such as Hoary and Sea Stock, Rock Sea-Lavender, Sea Heath and Wild Cabbage. Most of the area is protected as SSSI, not just for



the rich communities of birds, wildflowers but also seaweeds and particularly for the invertebrates. The Heritage Coasts are a vital landing point for migrating birds and insects and are home to many rare species. The proximity to mainland Europe places the Heritage Coasts in a key position as species migrate in response to climate change.

Marine habitats are a key part of the character and qualities of the two Heritage Coasts as is demonstrated by the two Marine Conservation Zones (MCZs) which cover broadly the same areas of the seaward extent.

Dover to Folkestone MCZ is an inshore site which includes the wave-cut intertidal chalk platforms that form an almost continuous reef between Kingsdown, Deal in the north east and Folkestone Warren in the south west.

This MCZ is a highly diverse area with a number of habitats and features of interest. The chalk communities on the seashore are one of the best examples in the region, supporting a range of seaweeds and the animals that associate with them. Rocky outcrops, ledges and boulders support intertidal under boulder communities, an important habitat, of which this example is considered to be one of the best examples in the region. Boulders create shaded areas that provide a refuge to sea squirts, sea mats, and sponges. The undersides of the boulder provide a habitat for animals like sea slugs, long-clawed porcelain crabs and brittlestars, which shelter and feed in the damp shaded conditions. Crabs, fish and young lobsters also scavenge for food and seek shelter amongst the boulders. On the seabed, mixed sediment is rich in mobile animals including brittlestars, squat lobsters, crabs, fish and molluscs, and wild native oysters are found scattered across the site.

Dover to Deal MCZ protects a number of habitats and species. The site helps to protect intertidal under boulder communities, where large boulders provide shaded, cave-like conditions for unusual algae to thrive, and mobile animals such as long-clawed porcelain crabs, sea slugs and brittlestars shelter amteong sponges. Crabs, fish and young lobsters also scavenge for food and seek shelter amongst the boulders. This site includes excellent examples of littoral chalk communities which are unique communities of seaweeds and the animals that associate with them. Areas of littoral chalk are small in range and such areas are limited within Britain. The area also includes the best example in the region of wave-cut platforms, flat areas at the base of a cliff formed by wave erosion. Below these platforms lie gullies and rock pools, which support several types of seaweed. The chalk foreshore at St Margaret's Bay has one of the richest communities of algae in the south east. As well as Ross worm reefs subtidal off Kingsdown, there is a well-developed Ross worm reef between Dover and South Foreland, in the lower shore where sand fringes the edge of a chalk reef. The presence of Ross worm reefs on chalk reefs is extremely rare, and this reef is also thought to seed more vulnerable reefs offshore.

The geological exposures of the cliffs form an internationally important stratigraphic reference site for extensive and near-continuous exposures of Lower, Middle and Upper Chalk, historically important for their contribution to the sciences of geology and coastal geomorphology and are all designated as SSSI. The Chalk cliffs and to the west Gault Clay are rich in fossils. On the seashore at Copt Point the exposed Greensand forms a series of rock pools with important seaweed colonies. The Greensand was also the home of an active quern stone (corn grinding) industry dating to the first century BC.

Like the natural heritage, the historic and cultural heritage of the Heritage Coasts is of national and international significance, there are frequent cultural references in music, drama, literature, poetry and painting and the built heritage ranges from the magnificent



Dover Castle to the underground scratches of graffiti in the chalk by a bored, or scared soldier from the Second World War.

The Heritage Coasts are a popular area for quiet countryside recreation; the cliff tops are crossed by the Saxon Shore Way Long Distance Path and the North Downs Way National Trail. The England Coast Path has been created along these sections of coast and there are several areas of open access land. Several areas offer extraordinary, panoramic views across to France. While access to the base of the cliffs can be difficult, it provides a feeling of remote wildness and relative tranquillity with exposure to the elements being a key feature.

9.3 The Heritage Coasts - main issues, opportunities and threats

- a. Cultivation and coastal erosion have reduced the botanically-rich chalk grassland and associated historic heritage on the cliff tops to a narrow strip, making management difficult and placing the habitat at risk, this has been addressed in several areas and there remains the opportunity to continue this important effort.
- b. High and rapidly increasing visitor pressure, particularly at the Dover to Kingsdown Heritage Coast and parts of the Folkestone Warren is degrading important habitats and placing the historic heritage at risk and reducing the valued sense of tranquillity as well as the visitor experience – key sites such as the National Trust Visitor Centre exceed their capacity for visitor parking on regular occasions.
- c. Arable agriculture can sit uncomfortably with the natural beauty and wild scenery of the cliff tops and can damage the historic heritage, a significant opportunity remains further to expand the valued coastal grassland, it is also thought to be causing diffuse pollution affecting the quality of the marine environment.
- d. Discordant development, for instance caravan parks, visitor resources, and unsympathetic screening attempts occur in the Heritage Coasts.
- e. The enthusiasm for the area brings an opportunity build on the collaborative management activity and improve coordination and impact.
- f. Development pressure and traffic growth continues in and in the setting of the Heritage Coast.
- g. The need to increase understanding of the dynamic nature of the coast, accelerating coastal processes and the impacts of climate change.
- h. Despite improvements achieved through partnership management but there are remaining areas of inappropriate, antisocial and illegal activities, such as off-roading vehicles, disrespectful wild camping, fly-tipping and vandalism in parts of the Heritage Coasts.
- i. The safety, interpretation, conservation and potential sensitive re-purposing of remaining military and historic structures, many of which are un-designated is a new heritage priority.
- j. The very high quality, iconic natural and historic environment can be an important



component of a programme to regenerate the coastal towns of Dover and Folkestone, but the Heritage Coasts are in themselves extremely sensitive to development and visitor pressure.

- k. Marine litter and air pollution are significant detractors from the character and qualities of the Heritage Coast.
- I. The opportunity identified and supported by Kent County Council and the Pas-de-Calais Department to secure World Heritage Site status for the Strait of Dover has yet to be realised. The UNESCO Sites Across the Channel (USAC) project offers an opportunity to help realise the ambition.
- m. Marine Conservation Zones identify nationally important areas of the marine environment and afford the opportunity to generate agreed management plans for each Zone.
- n. The Heritage Coasts are much loved, genuinely iconic national landscapes with partnerships in place to support their management.
- o. A new partnership has developed to promote the reintroduction of the chough to the Heritage Coasts; this distinctive and charismatic bird could be a trigger for further collaboration amongst land managers and wider improvements in the habitat of the Heritage Coasts. At the same time the once substantial Kittiwake Colony has disappeared, there is a general lack of trend data of the important wildlife features of the Heritage Coast.

9.4 The Heritage Coasts - aims

A landscape in which:

- 1. A wide, collaborative approach achieves careful, appropriate management of as well as respect and international recognition for the Heritage Coasts which reflects the extremely high national esteem in which they are held.
- 2. The extreme importance and sensitivity of the Heritage Coasts are recognised publicly, through appropriate international status and in policy, projects and programmes.
- 3. The importance and value placed on these iconic landscapes delivers resources and partnerships to ensure their future management and which supports the regeneration of the nearby coastal towns.
- 4. Lost or damaged marine and coastal habitats and species are recovered and the wildness of our Heritage Coasts is protected and restored.

9.5 The Heritage Coasts - principles

HC1 Coastal defence policies and approaches will respect the special character and qualities of the Heritage Coasts, allowing, where practicable, a naturally functioning



coastline.

- HC2 The opportunity to support economic regeneration and recovery through the sustainable and integrated management of the Heritage Coasts in accordance with their defined purposes and those of the AONB will be pursued.
- HC3 Threats to the qualities and character of the Heritage Coasts will be resisted and managed.
- HC4 A collaborative approach, such as that employed by the WCCP and the Up on the Downs Landscape Partnership, will continue to be pursued to secure the objectives for Heritage Coast strategy and management and address the specific threats and opportunities identified.
- HC5 Achieving World Heritage Site status or other appropriate international recognition for the Strait of Dover will be supported.
- HC6 The conservation and enhancement of the special characteristics of the Heritage Coasts and Strait of Dover will be pursued through the Marine Plan making process, the development of new Heritage Coast Management Plans and the preparation of Marine Conservation Zone Management Plans.
- HC7 The England Coast Path National Trail will be managed in a manner that is sensitive to the landscape character and qualities and in partnership to meet and retain National Trail standards. The conservation and enhancement of the landscape of the corridor of the National Coastal Trail in the Heritage Coasts will be pursued.
- HC8 A collaborative strategic approach to manage visitor pressure to benefit the visitor experience, reduce impact, conserve the character and qualities of the area and support sustainable regeneration will be supported.
- HC9 New opportunities to secure 'protective ownership' of areas of the Heritage Coasts and partnerships to enhance management with existing private and public owners will be supported.
- HC10 The extension of the definition of Heritage Coast/ AONB into the marine environment and inclusion of areas currently defined as Heritage Coast within the AONB will be supported.



10. Geology and natural resources

Contents	
Summary of changes	101
<u>Our vision</u>	102
<u>10.1 Overview</u>	102
Natural Capital and the provision of ecosystem services	102
10.2 Geology and natural resources - special characteristics	105
Geology	105
<u>Soil</u>	106
Water	106
<u>Air</u>	106
10.3 Geology and natural resources - main issues, opportunities and threats.	107
Geology	107
Soils	107
<u>Water</u>	107
<u>Air</u>	108
Ecosystems services and green infrastructure	108
10.4 Geology and natural resources - aims	108
10.5 Geology and natural resources - principles	108

Summary of changes

Note of changes following final comments from the Kent Downs AONB Joint Advisory Committee/ Jan/ Feb 2021

KCC minerals and waste team further minor adjustments to improve/clarify the narrative have been included.

Principle GNR 3has been tightened and now reads:

GNR3 In the light of potential planning for future mineral supplies a careful approach will be taken to reduce the likely pressure for new minerals sites in or affecting the Kent Downs AONB including including promoting re-use and recycling and ensuring the support for the further provision and safeguarding of existing mineral importation wharfs and rail depots to enable alternative sources, from less sensitive areas, to be provided to meet identified needs in Kent.



Reference made to preliminary findings of the PROWATER project emphasising the cobenefits of conservation-based landscape management for aquifer recharge.

Our vision for the geology and natural resources of the Kent Downs AONB

In 2031... great care is taken to conserve and manage the natural resources of the Kent Downs particularly soil, air, ground and river water. New and innovative ways to both reduce resource use and enhance the existing natural capital have been adopted which support landscape character and qualities, the economy and communities. The need to conserve and enhance natural beauty means mineral resource winning occurs away from the AONB, except in exceptional circumstances, and worked out quarry sites have been restored to enhance local landscape character.

10.1 Overview

The natural and cultural features that create the Kent Downs' sense of place and special character have in large part been governed by the physical environment. Kent Downs natural resources provide vital ecosystem services to the population of Kent and beyond and underpin the quality of the landscape. With significant changes predicted in the natural environment along with substantial new demands placed on our natural resources, positive action and management is an important priority for the conservation and enhancement of the Kent Downs.

Natural Capital and the provision of ecosystem services

This plan is strongly informed by a 'natural capital' approach; natural capital includes the air, water, soil and ecosystems that support all forms of life, as this approach is overarching for the plan more details are included in section 3.

Geology

The AONB encompasses several geological layers each following the broad east-west sweep of Kent. The folded and undulating Chalk, Greensand, Gault Clay and Ragstone have intricate overlying layers of Clay with Flint, sand, river gravels and alluvium together these determine the nature and pattern of the land and soil, and the plants and animals they support.

The geology of the Kent Downs means that mineral winning has been a long run activity, from historic dene holes used to source chalk used to dress acid soils to sand and gravel extraction particularly on the northern edge of the Greensand. Some previous workings have revealed exposures which have been left uncovered and reveal strata of important rocks, minerals and fossils. The Kent Downs AONB and its setting contain important remaining resources of sharp sand, gravels and building sands, many of the less constrained sites across Kent containing these resources have been exploited in the past, are currently being worked or have been allocated in the Kent Mineral Sites Plan, meaning that pressure to exploit the resources in or in the setting of the Kent Downs is expected to potentially increase, where justified by policy, in the future.

The approach of the National Planning Policy Framework to mineral winning is reflected in the Kent Minerals and Waste Strategy Local Plan 2013-30 which in-turn recognises the



importance and sensitivity of the landscapes of the AONB and its setting in its narrative and policies.

Soil

Soil is an irreplaceable and often overlooked natural resource, a vital component of our natural capital and an ecology in its own right. The pattern and quality of soil is a key determinant of the AONB's natural vegetation and is fundamental to land uses choices. In semi-natural habitats, an undisturbed soil structure is a vital ecosystem component.

On cultivated land, careful soil management is a primary principle of good farming and carbon management but overall soil quality has been declining at a UK level. Soil erosion can occur on ploughed steeper slopes of the AONB and where crops are harvested in wet conditions, for instance maize, the soil eventually being washed into adjacent watercourses – adding to the flooding risk. Innovations in farming practice including minimal and zero tillage and regenerative farming provides opportunities to increase soil fertility, carbon storage and reduce emissions.

Pollution or contamination of soil can occur through pesticide and other chemical misuse, which can accumulate over time, and can leach into surface and groundwater supplies. Soil husbandry is increasingly understood to be important for carbon management. The UK Climate Risk Assessment has identified that drier summers leading to increased soil moisture deficits may result in the increased release of greenhouse gases such as carbon dioxide and methane. Heavy rainfall, especially following a dry period, may increase soil erosion. Improving and restoring soil health is a high priority in Governments 25 Year Environment Plan.

Water

The quality and quantity of the ground water aquifer, surface, river and coastal water is determined in no small part by landscape management and other activities. The quantity and quality of ground and surface water is becoming a more critical issue as Kent is set to accommodate very significant population growth (see sections 2 and 3). Abstraction already occurs throughout the AONB and has been linked to low summer river flows particularly of the Rivers Darent and Little Stour. This situation will be exacerbated by the effects of climate change. Not only will these factors have a profound effect on Kent's potable water supply, but also may impact on the AONB's physical and ecological character over time.

Nutrients are a continued risk to our important groundwater sources and also to our surface water systems. The Environment Agency estimates that only about 50% of applied Nitrate is used by crops, of the rest, half goes into our aquifers and half goes into our air as Nitrous Oxide – a significant contributor to greenhouse gases. Nitrate can take over 40 years to penetrate our aquifers so we have a long-term legacy to deal with. Phosphate is often a reason that surface waters in the Kent Downs do not meet Water Framework Directive standards. Poor soil management can also result in increased silt in our chalk streams.

Water supply is at the forefront of issues being addressed by water companies through Water Resource Management Planning. There is an increasing coherence of interests between the needs of sustainable landscape management and water resource management providing the opportunity for collaboration between landscape and water resource managers.

The prevalence of fruit farming in Kent and the Kent Downs AONB, along with increasingly uncertain climatic conditions creates a strong demand for irrigation; this creates an additional



significant pressure in an already stressed water environment. The creation of water storage reservoirs can be at odds to the character of the landscape of the Kent Downs AONB. Abstraction licence reforms are expected to help manage and mitigate the pressures on stressed water environments in the Kent Downs.

The Government is promoting locally focussed decision making and action at the heart of the debate about the future direction of improvements to the water environment. The Catchment Based Approach (CaBA) aims to generate more effective stakeholder engagement in order to tackle environmental problems at a more local scale. It is thought that this will particularly help tackle pollution from diffuse sources, by their diffuse nature, local. The collaborative ways of working to consider the needs of the water environment fit comfortably with the AONB management approach.

Within the Chalk and Greensand domes, percolated water forms the groundwater aquifer, which provides 75% of Kent's drinking water, there is an increasing concern about increased demand for ground-water, over-abstraction, levels of aquifer re-charge and the emergence of nitrates (applied historically) emerging in the aquifer-based water supply. Water quality and availability is one of the biggest issues facing the UK water sector with pressures on availability already evident, especially in southern and eastern England; there are particular pressures in Kent given the substantial growth trajectory and high levels of water usage.

The Kent Downs AONB partnership has led on developing new, landscape-based approaches to the management of flood and drought in a way that supports landscape character and qualities, particularly in the Darent Valley. At the same time, the PROWATER project will report during the plan period; this will provide new information covering the sustainable management of landscapes to support aquifer recharge and water quality in the AONB and elsewhere in Kent. Preliminary findings clearly show that climate changes are expected to decrease aquifer recharge in the coming years. At the same time the conservation-based landscape management highlighted in this plan (e.g. regenerative farming, creation of chalk grassland habitat, slowing overland flow, careful siting of woodland establishment sites and re-establishment of hedgerow patterns) not only increase landscape quality but can enhance aquifer recharge bringing positive co-benefits for the management of natural resources.

The Water Framework Directive and Catchment Abstraction Management Strategies

Currently the Management Plan operates within the context of the Water Framework Directive's (WFD), and it is expected that the provisions of the framework will remain in place for some time following the UK exit from the EU. The main objectives of the WFD are to protect and enhance the water environment and ensure sustainable water resource use for economic and social development.

The scope of the framework is wide, covering lakes, streams, rivers, groundwater, groundwater dependent ecosystems, estuaries and coastal waters out to one mile from the low-water mark. The Environment Agency is the lead authority for implementing the WFD. Whilst the Agency will focus on the appropriate application of regulations and using an evidence-based approach to ensure the most cost-effective actions are taken; improving the health of our natural water environment will require collaborative working across many sectors and making use of local knowledge.

Catchment Abstraction Management Strategies (CAMS) set out how catchment water resource management can contribute to WFD implementation. From the context of the



AONB landscape it is essential that investments in achieving the WFD and (CAMS) and their successors are taken forward in ways that supports the conservation and enhancement of the special characteristics and qualities of the AONB landscape.

The Kent Downs AONB is covered by two River Basin Management Plans (RBMPs): the Thames and the South East. The RMBPs set out how organisations, stakeholders and communities will work together to improve the water environment. RMBPs are reviewed and revised every 6 years with the next RBMPs expected in 2021.

Air

Clean air is one of the top priorities of the 25 Year Environment Plan and important to the health and well-being of us all as well as the ecosystems around us. It has become increasingly apparent that agriculture, transport and industry are important contributors to air pollution, agriculture being responsible for ammonia and nitrogen emissions as well as carbon dioxide. The Kent Downs is close geographically to several highly trafficked motorways, some pass through the AONB. The Office for National Statistics working with the Centre for Ecology and Hydrology researched the extent of removal of harmful pollutants; the findings show that the vegetation of Mid Kent is the 4th highest area in Britain in removing pollution; this particularly significant given the proximity of nearby urban (beneficiary) populations.

10.2 Geology and natural resources - special characteristics

Geology

The Kent Downs are valued as a place of spectacular views, dramatic scenery and landscape character and quality. The underlying geology is quite literally the foundation of this natural beauty; the, quality pattern and hues of the landscape. The Chalk in particular is an ever-present component of much of the Kent Downs.

The AONB contains a number of special nationally and regionally important geological or physiographical features, eight of which have been designated as geological Sites of Special Scientific Interest (SSSIs) – including the full extent of the Chalk cliffs of the Heritage Coasts, where the exposures are of international significance. Where they are not statutorily designated, some sites have been selected as Regionally Important Geological Sites (RIGS) which are sometimes referred to as Local Geological Sites.



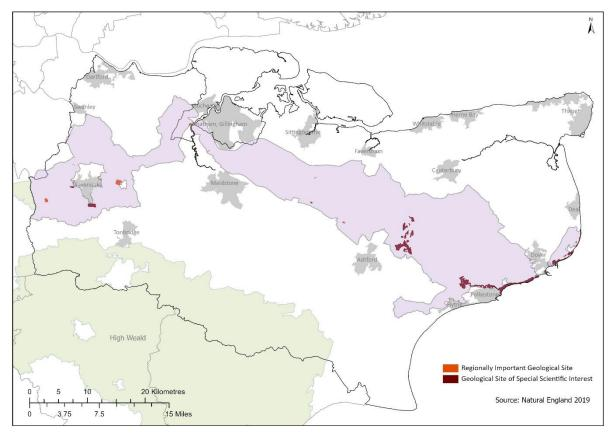


Figure 10.1 Important geological sites in the Kent Downs AONB

Soil

The irreplaceable nature of soils, their colour, scents and texture as well as their connection with the pattern of natural vegetation, settlement and land use is a fundamental determinant of the character and qualities of the AONB. An undisturbed soil structure is a vital ecosystem component in woodlands and other semi-natural habitats and soil function is crucial in the Kent Downs AONB landscape contribution to biodiversity loss climate mitigation and adaptation.

Water

Water helps define the landscape we see today, the pattern of settlement, landform, agriculture and wildlife are in part determined by the water environment. The Kent Downs AONB is a comparatively dry landscape; rainwater permeates easily through the porous Chalk and Greensand bedrock with generally few areas of standing water, except where Clay-lined dew ponds are present. Where the permeable Chalk and Greensand layers meet impermeable Gault Clay, water seeps out in spring lines. The lower scarp slopes are characterised by historic settlements that have developed around these water sources (e.g. Postling, Hollingbourne and Underriver). These springs flow into the main river catchments, flowing out of and sometimes through the AONB including in the three main river valleys of the Darent, Medway and Stour. Our chalk streams and rivers are of international importance because of their nature, beauty and rarity.

Air

The Kent Downs offers the opportunity to experience the 'open air' clean, fresh air is an



important natural and perceptual quality of the Downs; it adds to the health and wellbeing that the AONB provides to residents and visitors. The landscape and vegetation pattern of the Kent Downs is particularly important in the air pollution reduction it achieves close to beneficiary populations.

10.3 Geology and natural resources - main issues, opportunities and threats

Geology

- a. Lack of awareness about the importance of AONB geology and landform.
- b. There are important mineral resources in the Kent Downs and its setting which are expected to come under further pressure for development as less constrained sites are worked out and as a result of the UK leaving the EU. Future development will be decided within the framework of the NPPF and Kent Minerals and Waste Plan. Mineral workings can have a serious impact on landscape quality. Restoration plans may be affected by the deficit of inert materials which were once more easily obtainable.
- c. The importance of geological sites and features tends to be overlooked due to lack of information, interpretation, poor management, development, landfill and dumping.

Soils

- d. Soil erosion, especially on the steeper slopes and under 'open' arable crops, such as maize and potentially some biomass crops; climate change enhances this risk.
- e. Maintaining and improving soil quality is an important priority, for instance through minimal and zero tillage and regenerative agricultural methods, cover and spring crops (with winter stubble) and promoting the relationship between good soil management and climate change mitigation.

Water

- f. Pollution of rivers and springs from point sources, including public and private sewerage systems, agriculture and fish farms.
- g. Diffuse pollution from agricultural sources leading to nutrient enrichment, reduced water and elevated levels of silt and pesticides.
- h. The expected increase in water demand for public use and irrigation in already over abstracted catchments presents major challenges for water resource management and potentially the installation of significant new water infrastructure in or affecting the landscape.
- i. Predicted increase and volume of flooding and drought events. River flooding in the Kent Downs affects localised areas, there is an opportunity to adopt natural flood and drought management approaches which support landscape character and reduce risk.



- j. Need to understand the relationship between landscape management, aquifer recharge and water quality.
- k. The water companies' Water Resources Management Plans process provides an opportunity for collaborative working to secure a more resilient water supply at the same time as landscape management which supports landscape character.
- I. The opportunity to collaborate with the Catchment Based Approach to secure the conservation and enhancement of landscape character as well as delivery of Water Framework Directive (or its successors) objectives and also ensuring that AONB principles and projects support the WFD.

Air

- m. The important benefits of clean air are increasingly understood whereas the role of the Kent Downs landscape in providing these services is not well understood and at risk, for instance from tree disease.
- n. There is a need to reduce air pollution from transport and agriculture in the Kent Downs.

Ecosystems services and green infrastructure

- o. The significant benefits of Kent Downs ecosystem services are insufficiently recognised and valued and the opportunities to secure payment for them is not yet developed.
- p. The need to establish and secure the Kent Downs as a vital component of Kent's green infrastructure provision.

10.4 Geology and natural resources - aims

A landscape in which:

- 1. A safe, clean environment is protected, conserved and enhanced, where residents, visitors and nearby populations benefit from essential ecosystem services and increased well-being and quality of life.
- 2. Important geological sites and exposures of the Kent Downs are recognised, conserved and enhanced.
- 3. The natural capital resources of soil, water and air will be conserved, enhanced and managed in a way which enhances landscape character and quality as well as delivering co-benefits for carbon and nature management.
- 4. Local sources of pollution indigenous to the AONB are minimised, reduced or controlled.
- 5. The Kent Downs AONB landscape provides vital ecosystems services, functioning ecosystems and green infrastructure for Kent and the south east.

10.5 Geology and natural resources - principles

GNR1 Activities designed to protect, conserve and enhance the important geological exposures of the Kent Downs will be encouraged. To recognise the importance of the



geology of the Kent Downs the opportunity to secure Geopark status for the Kent Downs will be explored.

GNR2 Careful management and sensitive restoration of existing minerals and waste sites in or affecting the Kent Downs will be pursued.

GNR3 In the light of potential planning for future mineral supplies a careful approach will be taken to reduce the likely pressure for new minerals sites in or affecting the Kent Downs AONB including promoting re-use and recycling and ensuring the support for the further provision and safeguarding of existing mineral importation wharfs and rail depots to enable alternative sources, from less sensitive areas, to be provided to meet identified needs in Kent.

GNR4 Advice to farmers and land managers which seeks integrated environmental land and natural resource management in the Kent Downs will be encouraged.

GNR5 A strategic collaborative Catchment Based Approach will be taken to the management of the water environment in the Kent Downs AONB to secure a more resilient water supply, achieve good ecological status in the water bodies, use natural solutions to mitigate flooding and secure the conservation and enhancement of the landscape.

GNR6 Additional water abstraction particularly in the Darent and Great Stour river catchments will be resisted unless it can be demonstrated that there will not be any harmful impacts upon the special character and qualities of the Kent Downs. Support for Water Resource Management Planning which seeks to secure the conservation and enhancement of the Kent Downs AONB landscape will be pursued through collaboration with water companies, authorities and regulators.

GNR7 A collaborative approach will be pursued to secure the provision of appropriate ecosystems services and green infrastructure, which supports the special character and qualities of the Kent Downs, for the benefit of the community and economy, effort will be pursued to secure new Payments for Ecosystems Services (PES) that might benefit the conservation and enhancement of the Kent Downs AONB.

GNR 8 Ensure that projects, proposals and plans as well as future public agricultural payments recognise and seek to protect, conserve enhance the extent, quality and functions of the soil.

GNR 9 Ensure that landscape management practice, plans and policies seek to enhance the clean air benefits that the Kent Downs AONB offers recipient populations.



11. Quality of Life and Vibrant Communities

Contents	
Summary record of changes	110
Quality of life	110
11. Vibrant communities	111
Our vision	111
11.1 Overview	111
11.2 Vibrant communities	112
Community, parish planning and neighbourhood plans	114
Community services and enterprises	114
Volunteering	114
Our neighbours	114
Sustainable rural leisure and tourism	115
Community health and well-being	115
11.3 Vibrant communities - main issues, opportunities and threats identified	116
Social exclusion, deprivation and access to services	116
The availability of affordable housing	116
Maintaining and diversifying the employment base	
Sense of community and belonging	117
Sustainable leisure and tourism	117
<u>11.4 Vibrant communities - aims</u>	117
11.5 Vibrant communities - principles	118

Summary record of changes

Note of changes following final comments from the Kent Downs AONB Joint Advisory Committee/ Jan/ Feb 2021

It has been made clear that Neighbourhood Plans have to be in conformity with relevant development plans.

Quality of life



Secondary purposes of AONB designation

The landscape comes first. The primary purpose of AONB designation is to 'conserve and enhance the natural beauty of the landscape'; this is the focus of the Management Plan.

The secondary purposes of AONB designation are to take account of the needs of landbased and rural industries and of the economic and social needs of local communities. The demand for recreation should be met in a way that is consistent with the conservation of natural beauty and the needs of agriculture, forestry and other uses. These needs came into clear focus during the Covid pandemic are expected to come into ever greater focus in the lifetime of this management plan.

The following sections set out how the secondary purposes of AONB designation will be addressed, it recognises that, without the support of a wide range of people the conservation and enhancement of the natural beauty of the landscape will not be achievable. A principal consideration is how secondary purposes relate back to the primary purpose of designation. The challenge for this Management Plan is to find ways in which social and economic well-being, inclusion, public understanding and enjoyment, can be complementary to, and can further support, the primary purpose of conserving and enhancing natural beauty.

11. Vibrant communities

'Any attempt to create a division between what visitors need and what locals want will always be arbitrary: lots of people who live in national landscapes love their natural beauty, and lots of people who visit want to be in places which are real communities. It is a shared interest.' Government's Landscape Review 2019

Our vision for quality of life and community benefit afforded by the Kent Downs AONB

In 2031... a wide diversity of people and communities are central to the conservation, enhancement and enjoyment of the Kent Downs; they value this special place and feel welcome and are able to enjoy, experience and benefit from the AONB. People and communities have a strong, positive influence over change through being engaged and active participants. Communities' work and voluntary activity marries social and economic well-being with landscape conservation and enhancement. Individuals and organisations choose to buy goods and services that in themselves benefit the Kent Downs landscape and economy.

The health and well-being benefits of contact with nature and beauty for all have become central to the purposes and management of the landscape and the Kent Downs partnership.

11.1 Overview

The Kent Downs AONB is a 'living part of modern England, not isolated from the forces which shape the rest of society' the beautiful Downs are located close to millions of people. One aim of this Management Plan must be to find ways of achieving thriving, vibrant communities and a sustainable and prosperous local economy that conserves and enhances this nationally important area. This is why the IUCN Category V definition (see section 2) is



so important and why combining both people and nature is a particular challenge for this plan.

While an AONB Management Plan is not the primary means for tackling social and economic needs, without the right social and economic conditions, it is difficult to conserve and enhance the valued landscape. In recognition of the importance of vibrant communities to supporting the purposes of the AONBs the Landscape Review has recommended a new purpose for AONBs and National Parks which would be to 'Foster the economic and community vitality of their area in support of the first two purposes'.

11.2 Vibrant communities

"Rural communities and the economies in them have been ignored and underrated for too long. We must act now to reverse this trend, but we can no longer allow the clear inequalities between the urban and rural to continue unchecked. A rural strategy would address challenges and realise potential in struggling and under-performing areas and allow vibrant and thriving areas to develop further. Doing nothing is not an option." Lord Foster of Bath – Chair of the House of Lords Select Committee for the Rural Economy.

The findings of the House of Lords Select Committee (April 2019) for the rural economy and the context, issues and opportunities identified in this plan are largely coherent, but the plan also looks to the important communities beyond the boundary of the AONB seeking a welcoming and inclusive approach.

The population of the Kent Downs AONB in 2011 (most recent census information) is estimated to be approx. 96,000 or around 5.5% of Kent's population.

Social and economic information is difficult to establish at an AONB level but the most recent information available shows an AONB population which is generally older, with fewer minority ethnic groups than the rest of the county. This is supported by information provided to the independent Landscape Review. The population of the Kent Downs has more white-collar and professional workers than the county as a whole, with higher owner-occupancy and car ownership per household. A higher percentage of people are self-employed, probably resulting in more home-working and indicative of an increasing knowledge-based economy within the AONB, a trend that is thought likely to be accelerated by the Covid-19 pandemic.

The ease of access to main urban areas, including Greater London, and the attractiveness of the villages and countryside places great demand on most parts of the AONB as a place to live and work and from which to commute. House prices are high and the percentage increase has been higher than the regional average.

There is a lack of affordable and/or rented housing within or adjacent to the AONB particularly for young people and families, and people on lower incomes (including public sector workers and those employed in the land-based industries). This creates 'hidden households' where young adults continue to live with parents rather than establishing themselves independently.

Incomes are higher than the regional average and are around the average for people living in a protected landscape.

Not surprisingly, the percentage of people employed in land-based economic activities is



double that for the county as a whole, although this figure is a small part of the overall AONB workforce (3.8%). However AONB residents from other industry sectors are in similar proportion to the county as a whole; hotels and restaurants have been important employers in the Kent Downs AONB but the hospitality industry has been very severely affected by the Covid-19 pandemic.

The Kent Rural Delivery Framework evidence base described Kent's rural communities as active and entrepreneurial; they are a considerable asset which can be harnessed to secure the future of the AONB. Rural poverty and exclusion is regarded as a hidden but real issue in a number of communities particularly for isolated elderly people, people with disabilities, migrant workers and some young families. While lower than the regional average the Index of Multiple Deprivation is higher than for other South East National Landscapes. Added to this, there are five wards on or immediately adjacent to the AONB boundary with high social and economic needs.

The importance of traditional land-based economic activities to the AONB's rural income is small and declining. However, a number of other employment sectors and industries (such as transportation, distribution, tourism and retail) depend on land-based activities and landscape to some extent. The diversification of the employment base in a way which supports the landscape character and special characteristics of the AONB needs to be encouraged and developed. The community heritage knowledge which resides with older generations of residents is a valuable resource for the celebration of the landscape and community vibrancy.

Some of the challenges for communities of the Kent Downs are to maintain balance and diversity given limited housing availability and high house prices, an aging population and sometimes difficult access to services. The provision of affordable local needs housing which is of sensitive design and location is a high priority identified by Action with Communities in Rural Kent (ACRK) through their community engagement, and this has been supported by the Landscapes Review evidence.

Evidence from the Kent Downs partnership and other Protected Landscapes shows that to be 'thriving and vibrant' communities need good access to services, social and community links, places to meet and interact, places for recreation and work, links beyond the immediate community, access to jobs, good digital connectivity and community activities and engagement. Rural deprivation issues also require close attention and support. In the context of a protected landscape these community needs should be met in ways which support the qualities and characteristics of the landscape; indeed landscape and environmental conservation and design can be a good focus for community development.

The Kent Downs AONB has benefitted from substantial investment supporting sustainable rural development through various EU programmes including Interreg and LEADER. The exit from the EU places these at risk and there is concern that the Shared Prosperity Fund may not provide a comparable or improved replacement.

⁶One thing stood out, talking to people in the course of this review and examining the responses to our call for evidence. They worry that longstanding communities feel under great pressure, and point in particular to house prices and jobs.⁷ Government's Landscape Review 2019



Community, parish planning and neighbourhood plans

There has been long running support for community and parish planning in the Kent Downs AONB. Community engagement in understanding the built and cultural heritage can be important to community identity and activity. There are a variety of community planning approaches including Village Design Statements, Parish Plans; neighbourhood planning and Conservation Plans.

The Localism Act introduced the neighbourhood planning system, Neighbourhood planning gives communities the opportunity to develop a shared vision for their neighbourhood and help shape the development and growth of their local area. Neighbourhood plans can influence where communities propose new homes, shops and offices are built, have their say on what those new buildings should look like and what infrastructure should be provided. Neighbourhood Plans have to be in conformity with relevant development plans.

Community services and enterprises

There has been long run concern about the decline in community and village services such as village shops, post offices, churches and pubs and a fear that the Covid Pandemic will accelerate this. Consequently the loss of such assets can trigger the creation of community run enterprises which in themselves are a community development catalyst and can be a vehicle to support a sustainable local economy which supports landscape character there are several examples across the AONB of successful community run facilities working alongside more 'traditional' businesses.

Volunteering

There is already a strong voluntary ethic in and around the Kent Downs; Parish Councils, conservation volunteers, charities, tree and river wardens, footpath volunteers, walks leaders, religious groups, village and community enterprises and the Countryside Partnerships all rely on voluntary efforts and often this supports landscape conservation and the enhancement of communities. Participating in volunteering can provide healthy exercise and social interaction and is known to benefit health and well-being; even life expectancy is greater for those who participate in volunteering. Given the wide and established volunteer groups the AONB Partnership has deliberately sought not to 'compete' with existing volunteer organisations but to support them.

The Government's Landscape Review strongly promotes expanding volunteering in our national landscapes through the support of a National Landscape Service, as this emerges the Kent Downs AONB response should be positive but should not undermine but strengthen existing volunteer groups.

Much of the volunteer 'force' benefiting the Kent Downs AONB is made up of actively retired individuals; there is a concern that as work and life patterns change this resource may reduce substantively.

Our neighbours

The Kent Downs AONB is in a unique position of being so close to major urban and growth areas and London. There are well over 1 million people living within one kilometre of the Kent Downs AONB boundary, many are areas of high social and economic need and the growth trajectory for Kent is unprecedented (see sections 2). The AONB offers a place for recreation, health and well-being to these communities, but the relationship needs to be



carefully developed so that all benefit and landscape qualities and community life are not compromised. We know from the Landscape Review and Kent Downs AONB led research that there are considerable barriers to many people and communities to accessing and enjoying the Kent Downs landscape, these are covered in more detail in section 12.

Sustainable rural leisure and tourism

Sustainable rural leisure and tourism has been identified as a key way to support the socioeconomic well-being of rural areas. Providing jobs and supporting community services, sustainable rural tourism of itself can be a catalyst for community development. Sustainable tourism has been defined as "Tourism that takes full account of its current and future economic, social and environmental impacts, addressing the needs of visitors, the industry, and the environment and host communities." Making Tourism More Sustainable – A Guide for Policy Makers, UNEP World Tourism Organization.

Perception research taken forward by Visit Kent in 2017 show that the main perceptions of Kent are to do with the coast, scenic countryside, the culture, gardens and historic buildings, food and festivals. The countryside is referred to frequently. In particular there are mentions of a variety of scenery, 'quiet countryside', the garden of England, orchards, hops, oast houses. Kent sustains a leadership position when it comes to tourist perceptions. Even amongst those who have never visited Kent, the region is seen more positively than its neighbours on the most motivating imagery dimensions including, Coastal, Rural, Historic, Nature, Food & Drink and Seaside.' Visit Kent 2018 Many of these features are provided 'in spades' by the landscapes of the Kent Downs

As part of the evidence gathering for this Management Plan review it became clear that 'over visiting' has rapidly become an issue across the AONB particularly on countryside with heritage sites. Visitor site car parks are often full by mid-morning on a sunny weekend and the visitor experience at risk of declining, along with erosion to paths, damage to the historic, natural and cultural heritage as well as loss of tranquillity. Making tourism and recreation more sustainable is not just about controlling and managing the negative impacts, tourism and recreation are in a special position to benefit local communities economically and socially, and to raise awareness and support for environmental conservation.

In recognising the importance of sustainable rural tourism, the Kent Downs AONB Unit has taken a lead, the EXPERIENCE project a £3m E.U. funded project which seeks to improve facilities to promote off season visiting, encourage sustainable tourism and promote new sites and visitor resources so reducing pressure on 'honey pots'. In support the Kent Downs AONB, Visit Kent and Produced in Kent have agreed a Joint Statement and Action Plan.

'There are lots of benefits to communities from designation – pubs and village shops are kept busy, and more visitors means more people who might support bus services. Studies, which are largely based on surveys of businesses in national landscapes, provide strong evidence that environmental quality in general, and in national landscapes in particular, help to support a significant proportion of local economic activity.' Government Landscape Review

Community health and well-being

The evidence is clear that there are multiple physical and mental health benefits from access and contact with beautiful places; these range from just feeling enlivened after a walk in the open air to significant therapeutic interventions with those with dementia, have experienced trauma or, for instance, suffer from cardio-vascular disease. The desire to visit the countryside was made incredibly apparent after the first national 'Lock Down' during the



Covid-19 pandemic. The NHS recruitment of link workers along with local authority and primary care social prescribers to boost social prescribing demonstrates that the evidence has effected change in practice. The AONB landscape and partnership has a significant opportunity to collaborate with local authorities, charities, Public Health and the NHS to support social prescribing and to develop partnership projects and strategic programmes that can change lives including for seriously affected families and individuals.

The Government's Landscape Review promotes a new statutory duty for AONBs and National Parks; one of the 27 proposals specifically supports the landscapes catering for and improving the nation's health and wellbeing and promotes a new statutory purpose, to: 'actively connect all parts of society with these special places to support understanding, enjoyment and the nation's health and wellbeing'. The Kent Downs AONB partnership strongly supports this ambition.

11.3 Vibrant communities - main issues, opportunities and threats identified

Social exclusion, deprivation and access to services

- a. A number of areas and wards around and within the AONB have high levels of social deprivation, health inequality and communities experience substantial barriers to experiencing and benefiting from the AONB. Within the AONB community diversity is low, rural poverty, social exclusion and isolation can be 'hidden' and is an issue for some elderly people, minority ethnic groups, migrant workers, people with disabilities and those on low incomes.
- b. Retaining and improving access to, and provision of, local services and facilities including super-fast and gigabit capable broadband, post offices, village shops, public houses and community infrastructure.
- c. Community facilities and services, such as schools, libraries, public transport, social care and doctors' surgeries, are unevenly available and accessible.
- d. There is limited up-to-date specific data on the social and economic profile of the Kent Downs.

The availability of affordable housing

- e. Housing prices have continued to rise, in some parts, well above and faster than the national average.
- f. Considerable demand for affordable and local needs housing in many parishes in the AONB

Maintaining and diversifying the employment base

- g. Decline in farming and forestry employment, although both industries are still important economically in terms of maintaining Kent Downs character.
- h. Skills gap for some local employers, such as locally based skilled forestry and farm



workers as well as heritage skills.

i There are opportunities to widen the employment base in ways that can support the purposes of the AONB which should be pursued as part of the 'green recovery'.

Sense of community and belonging

- j The need to attach people to place and landscape heritage where an increasing proportion of the population are not directly involved in landscape management.
- k The need to overcome barriers to accessing and enjoying the landscape for a more diverse range of people
- I. The need to improve community recognition and value of the special characteristics of the AONB to secure its future conservation and enhancement.
- m. The need for support to achieve greater and a more diverse community capacity and involvement in decisions affecting the AONB.

Sustainable leisure and tourism

- n. There is an opportunity and demonstrable need to sustainably manage the numbers, impact and income from visitors to benefit local people, local services and support the conservation and enhancement of the AONB landscape.
- o. Some areas within the AONB suffer either from over capacity or overuse, leading to a detrimental impact on both the landscape character and qualities, visitor experience and host communities, the advent of E.L.M. funding provides an opportunity to invest in better provision
- p. The departure of the UK from the EU raises concerns about how sustainable rural development will be supported.

11.4 Vibrant communities - aims

A landscape in which:

- 1. Thriving, diverse, vibrant, welcoming communities understand, recognise and value the special qualities of the AONB and play an active role in its conservation and enhancement while reducing their environmental impact.
- 2. A strong and sustainable rural economy supports the special characteristics and qualities of the AONB and is supported by residents and visitors, who value and use sustainable local produce and services.
- 3. There is well designed, sustainable and affordable housing, particularly for workers employed in the land-based economy and conservation of the AONB's landscape, social and economic vitality.
- 4. Accessible, affordable local services and facilities are available to all and are wellused throughout the AONB.



- 5. The high quality environment and landscape of the AONB is seen as an asset to local businesses, which in turn contribute to the conservation of the landscape through the use of local sustainable goods and labour and through active conservation and enhancement.
- 6. The area is recognised by both local communities and visitors as a premier sustainable tourism destination.
- 7. The environmental impact of AONB communities is stabilised and reduced.
- 8. The health and wellbeing benefits offered to communities and individuals are actively pursued.
- 9. Barriers to more and more diverse communities benefitting from the inspiration and beauty afforded by the landscapes of the AONB are overcome.

11.5 Vibrant communities - principles

- VC1 Community and business initiatives that improve the recognition, engagement in and conservation of the Kent Downs AONB and encourage community life will be pursued.
- VC2 Positive and sustainable links between the Kent Downs AONB (landscape, communities and partnership) and nearby communities, particularly from excluded groups and from neighbouring deprived areas will be pursued.
- VC3 Initiatives which are in line with existing policies of the Local Planning Authority that increase and improve the supply of affordable housing for (i) those with proven local needs, and (ii) workers whose activities directly contribute to the purposes of the AONB designation, will be supported where it is demonstrated that the proposals are suitably located, of high-quality design, limited quantity and scale and are built to the best current environmental standards.
- VC4 The retention and development of local services, facilities and employment opportunities in order to conserve and enhance the natural beauty of the Kent Downs AONB and reduce the need to travel by car and maintain viable rural communities will be supported.
- VC5 Skills training and business development assistance will be encouraged where they contribute to the viability of communities and meet the purposes and principles of the AONB designation and partnership.
- VC6 The development of sustainable visitor and tourism facilities will be pursued where they enhance people's enjoyment and understanding of the AONB without detracting from its special characteristics and qualities. The Kent Downs AONB partnership will pursue sustainable tourism zone status.
- VC7 Tourism and leisure businesses in the Kent Downs AONB will be encouraged to adopt the principles of sustainable tourism and to demonstrate their commitment to



sustainability.

- VC8 Local communities will be encouraged to prepare and promote Village Design Statements, Parish Plans and Neighbourhood Plans (in conformity with relevant development plans) as appropriate to assist in the conservation and enhancement of local distinctiveness as settlements evolve.
- VC9 Opportunities to better understand the social and economic profile of the Kent Downs AONB will be pursued.
- VC10 Support will be given to groups that encourage volunteering in the Kent Downs. In the event of the recommendations of the Landscapes Review regarding AONBs roles in volunteering being supported by Government an approach with continues to support local groups will be established.
- VC 11 Opportunities to enhance the health and wellbeing of communities and individuals both within and around the Kent Downs AONB will be actively pursued to increase provision and better bring together and coordinate provision of health and wellbeing 'assets' in local settings within the AONB.



12. Access, enjoyment and understanding

Contents	
Summary of changes	120
<u>Our vision</u>	
12.1 Overview and context	
Managing access in the Kent Downs	
The Kent and Medway Rights of Way Improvement Plans	
Open access land	
Coastal access	
Visitors to the Kent Downs	
Walking	
Cycling	
Horse riding and driving	
Organised events	
Access for Artistic and Cultural expression	
Field sports	
Country motor sports	
Road users	
Access for people with restricted mobility and socially excluded groups	
Health and well-being	
Education and children	
Information and interpretation	
12.2 Access, enjoyment and understanding - main issues, opportunities and	<u>threats</u> 129
12.3 Access, enjoyment and understanding - aims	130
12.5 Access, enjoyment and understanding - principles	130

Summary of changes

Note of changes following final comments from the Kent Downs AONB Joint Advisory Committee/ Jan/ Feb 2021



The likely increase of traffic generated in the AONB by the Lower Thames Crossing, Garden Towns and the London Resort is referenced

Reference is made to the pressure caused by off road cyclists

Our vision for access, enjoyment and understanding in the Kent Downs AONB

In 2031... the Kent Downs AONB is a place of natural beauty with opportunity and access for all people; they feel welcome to participate in quiet recreation for health, relaxation, enjoyment and for cultural and artistic expression.

Improved management ensures that the Public Rights of Way and much of the highway network is safe, quiet and convenient for walkers, cyclists and horse riders and public transport along with active travel is an attractive option to reach and enjoy the landscape. Maintenance and enhancement of the Public Rights of Way and highway network is sympathetic to biodiversity and landscape character.

The Kent Downs AONB is recognised, valued and celebrated by residents, visitors and by those who simply delight in the fact that it is there.

12.1 Overview and context

The Kent Downs AONB offers some of England's most captivating and accessible countryside. The AONB has a resident population of over 96,000 people, however a further in excess of one million live within one kilometre and over 2 million within 10km of the boundary.

The AONB has 1876km/1166miles of Public Rights of Way network which is four times the density of the national average. The Kent Downs accommodates 40% of Kent's bridleways and 50% of Kent's byways on 23% of the county land area. For this important resource to be used there is clear evidence from the Public Rights of Way improvement plan evidence base that its maintenance, connection and promotion are key.

The AONB is crossed by or adjacent to four motorways, many trunk and 'A' roads, and hundreds of smaller roads. It is served by five railway lines with 27 railway stations and numerous bus routes and services. The Port of Dover, the UK's busiest ferry terminal, as well as the Channel Tunnel terminal are both immediately adjacent to the AONB. Ashford and Ebbsfleet International stations are in easy reach.

While there is often concern about the impact of recreation, carefully managed access to attractive countryside, particularly walking, cycling and horse riding can bring physical and mental health benefits, enable people to enjoy a great landscape, reconnect with nature and provide support to the local economy. The review of payments for land management which will follow the UK's exit from the EU provides a major opportunity to invest in new, well managed access which enables and encourages a diversity of users to access the landscape as part of a package Environmental Land Management (E.L.M.)payments which will use 'public money for public good'.



Managing access in the Kent Downs

Under the Countryside and Rights of Way (CRoW) Act (2000), Countryside Access Forums for Kent as well as Medway have been established. The role of the Forums is to advise on the improvement of public access to land within Kent for the purpose of open-air recreation and enjoyment. The Countryside Access Forums also responds to Government consultations, contributes to the Kent Countryside Access Improvement Plan and steer and monitor access and recreation policy in Kent and Medway.

The Kent and Medway Rights of Way Improvement Plans

Under the Countryside and Rights of Way Act (2000), Highway Authorities have a duty to develop a Rights of Way Improvement Plan (ROWIP). Kent's ROWIP was adopted as county policy in 2018 its vision is *"To provide a high quality, well-maintained Public Rights of Way network, that is well used and enjoyed. The use of the network will support the Kent economy, encourage active lifestyles and sustainable travel choices that support health and wellbeing, and contribute to making Kent a great place to live, work and visit".*

The Kent ROWIP identified 6 key priorities for action; to encourage active lifestyles and utilisation of the Rights of Way for all of the many benefits these bring people, to evolve the network to meet future demand, to have good knowledge of use of the network and barriers to the use, to ensure a well maintained network of public Rights of Way, ensure that statutory responsibilities are taken forward and stator compliance is delivered and to work efficiently and enhanced our understanding of when and why people use the Rights of Way network and what the barriers are to use. In Medway a revised ROWIP was adopted in April 2020, the plan sets out priorities and actions to improve Medway's public rights of way over a 10 year period. The actions, focused around four themes, target the provision of a high quality, well maintained public rights of way network which is aimed to should then help everyone to have the chance to visit Medway's outstanding countryside, including the Kent Downs. The plan is also intended to help people make active lifestyles and sustainable travel choices.

Open access land

Under the Countryside and Rights of Way Act around 0.6% of Kent and Medway has been dedicated for open access; the majority of this is chalk downland, along with registered common land and parkland within the AONB. 46% of open access land in Kent is within the Kent Downs AONB (23% of the County). Open access land is managed by Kent County Council as the Access Authority, additionally the Forestry Commission and the Woodland Trust has dedicated their land for open access. In many cases access land was already available through time limited agreements. However where large tracts of land have been mapped, for instance around Dover, there are significant access opportunities.

Coastal access

The Marine and Coastal Access Act 2009 placed a duty on Natural England to improve access to the English coast through the creation of a continuous long-distance walking route, the 'England Coast Path National Trail'. The England Coast Path has been defined along the two Heritage Coasts of the Kent Downs AONB. The path provides a Coastal Access Margin on the seaward side of the new path, similar to open access land, providing significantly more access than the path itself. The North Downs Way National Trail and the new England Coast Path National Trail are increasingly building partnership working arrangements to share experience and enhance the potential benefits of the Coast Path.

Visitors to the Kent Downs



Limited visitor information is available for the AONB as a whole; Visit Kent's research (2019) shows 66.5 million visitors for Kent, generating a total tourism value of £4.1 billion (up 7.3% compared to 2017) and supporting more than 81,000 jobs. It is also clear from Visit Kent research that visits to the countryside and heritage sites are important motivators for many visits to Kent. The current estimates for Kent Downs AONB visitor numbers is approximately 20 million visits a year, which is similar to the Cotswolds AONB.

Evidence from the Landscapes Review shows that there are around 100m visits to National Parks each year; and around 170m visits to AONBs but the benefit is not shared amongst all sections of society.

The Landscape Review states that 'statistics show certain groups especially disconnected. Most visits are made by the same (better off, less diverse) people repeatedly, and those who miss out are the older, the young – especially adolescents – and those from lower socioeconomic groups and black, Asian and minority ethnic communities:

- 13% of children (under 16) and 5% of young people (aged 16-24) typically never visit the natural environment or even spend any of their leisure time outdoors.
- Children are spending less time unsupervised outside and children from black, Asian and minority ethnic, and low income, communities are even less likely to do so.
- 18% of children living in the most deprived areas never visit the natural environment at all.
- 20% fewer Visibly Minority Ethnic (VME) children go out into green spaces weekly compared to white, middleclass children.
- Children from deprived backgrounds visit 10% more than VME children.
- The numbers of children going on school visits to the countryside is shockingly low at just 6-7%.
- The groups which visit the countryside least are those aged 65 and over, members of the black, Asian and minority ethnic population and residents living in the most deprived areas of England.'

In 2020 the Kent Downs AONB Unit conducted research into the barriers to making access to the landscape more inclusive and diverse, with a particular focus on the opportunities presented by post EU agricultural support – Environmental Land Management. While detailed and considering all of the protected characteristics of the Equalities Act the findings presented some clear messages:

- There are many barriers to access including physical, economic, societal and perceptual barriers. Some of the barriers to greater diversity and inclusion are built into the language, systems and governance of National Landscapes and countryside management; they are institutional and this should be recognised in order to effect change.
- Investments in new access need to be intelligently targeted to where they will achieve real benefit
- There is an opportunity to think differently about paying to provide access, this will include improving the physical infrastructure of access but must also include non-typical investments such as paying for community engagement champions, facilitators, transport and training.
- Investment in enhancing access should not only be for areas of land or length of path but for the intensity of benefit to the recipients, for instance small areas of land can provide transformational benefit for very troubled or traumatised people. In other



areas simple changes (like short connections between public rights of way) can have a high level of benefit for low investment.

- Recipients or intended beneficiaries should be involved in the design of new access schemes.
- Investments need to be long term, it can be more damaging to have short run 'projects' that achieve some benefit then drop away; this is as true for farmers and land managers as it is for those experiencing new access.
- Providing new access should not be mandatory for farmers and land managers it should be taken up where it makes sense to do so and farmers and land managers are willing to engage. Advisors and convenors should encourage farmers and land managers to become involved in target areas.
- Improving access can be good for everyone –farmers and land managers might benefit at least equally to those enjoying the access this might be through new payments, diversification opportunities, overcoming problematic access and overcoming social exclusion are examples.
- Land management plans should include opportunities to divert access from ecologically sensitive sites. This could be either by providing alternative routes or improving the quality of surfacing to encourage footfall along certain less sensitive routes
- Better recognition, connection and management of the public rights of way network is an important priority which links to the findings of the ROWIPs

While it is clear that there are many people who are not benefiting from access to the beautiful landscapes of the Kent Downs, evidence from the engagement stage of this Management Plan review shows clearly that many visitor sites are now experiencing 'over visiting' such that parking facilities are often overwhelmed at weekends and the visitor experience can be harmed as well as the landscape character and qualities of the areas that people are seeking to visit.

While visitor numbers are already growing rapidly the population of Kent is destined to grow at an unprecedented pace; in the period to 2031 the population of Kent is expected to increase by about 1/4 placing increasing pressure on already pressurised sites.

Investing in new sustainable and inclusive access arrangements is an important, indeed vital priority.

Walking

There is strong policy support at a national and local level to promote walking and cycling, this ranges from the National Planning Policy Framework to the Kent Active Travel Plan. The density of Public Rights of Way in the Kent Downs is four times higher than the national average. This is an invaluable asset and enables access to and enjoyment of virtually all parts of the AONB and can provide good links between the Downs and local towns and villages. The use of footpaths in the AONB is unevenly distributed with greater usage in the west and around 'honey pot' attractions.

The evidence base for the Kent Rights of Way improvement Plan identifies key priorities for the improvement and enhancement of the network which would support better use, a common theme is the enhancement of the quality of paths and bridleways including better surfaces, fewer barriers, clear signing and more accessible information. The need for clear



signing is supported by research by Cycling UK as well as the Kent Downs Test and Trial.

Of national importance is the North Downs Way National Trail which starts at Farnham in Surrey and follows the North Downs through Surrey and Kent to Dover with a loop via Canterbury. Of the 153 mile trail, 70 miles lie within the AONB. Based on data from people counters on the Trail management estimates 550,000 users on the trail in 2016 based on a 5% year on year rise in use over the last 10 years which included a 14% increase in 2015.

National Trails are promoted as long-distance routes, although user surveys show that the majority of use on the North Downs Way tends to be for shorter walks. The opportunity to upgrade appropriate sections of the North Downs Way to include cyclists and horse riders is being considered and is supported. Two regional routes, the Saxon Shore Way and Greensand Way also pass through the Kent Downs, and there are a number of county recreational routes.

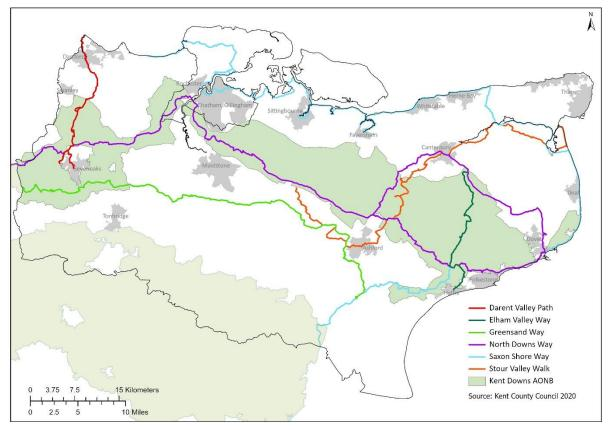


Figure 12.1 Promoted walking routes in Kent

Cycling

Cycling is increasingly popular and can be a sustainable means of transport and recreation and is generally a quiet activity with low impact on the countryside. The increased prevalence of e-cycles makes the sometimes very steep hills of the Kent Downs now much more accessible to a greater number of people on cycles. Opportunities for off-road cycling in the AONB have been developed by Sustrans and Cycle UK however in certain circumstances the increasing popularity of off road cycling is putting pressure on the Public



Rights of Way network, at the same time some cyclists and other users stray from permitted routes and cause damage to paths, farmland and sensitive habitats or historic sites. Sections of two National Cycle Routes and two regional routes pass though the AONB and the Pilgrims Cycle Trail, from Rochester to Canterbury, provides an arterial route through the Kent Downs. There are also a number of locally promoted on and off-road cycle routes. Dedicated cycling routes are proposed as an effective and low impact link between the Kent Downs and nearby urban and growth areas.

Following a significant increase in requests for cycling information along the North Downs Way, a partnership with Cycling UK and Sustrans has been established to create a linear multi user route to allow cyclists, horse riders and mobility vehicles to explore the Trail and AONB. A combination of proximity to large urban populations, the advance of cycle technology (mountain bikes/ e-bikes) and the rapid rise of cycling is driving the need to provide infrastructure and information for these purposes.

Horse riding and driving

Although the network is limited, 40% of Kent's bridleways are in the AONB, making the Kent Downs a significant area for horse riding in Kent. The latest information (provided for the previous AONB Management Plan) estimates 100,000 riders in Kent, 50,000 regular riders, and horse numbers between 30 and 40,000 (Land Use Consultants/KCC). Evidence from the British Horse Society (BHS) and the Public Rights of Way teams (from maintenance spend) indicates that the increasing use of bridleways is damaging the route fabric. The BHS in Kent estimates a population of 90 horses per kilometre of bridleway, creating significant pressure on the network. Horse riding, driving and equine events provide important opportunities for access, exercise, health and wellbeing and can provide access opportunities for those with disabilities and mental health therapeutic needs.

Horse riding, like cycling and walking is increasingly difficult and dangerous on rural roads because of the volume and speed of traffic and the bridleway network in Kent is limited.

Other opportunities for informal countryside recreation are generally provided on the many open access sites, picnic sites and facilities across the AONB. These include 12 Country Parks and picnic sites, 44 Village Greens (44.9ha) and 48 areas of Registered Common Land (442.7ha). Access for informal recreation is also available at a number of National Trust properties concentrated on the Greensand Ridge south of Sevenoaks, parts of the White Cliffs Heritage Coast, Forestry Commission-owned woodland and sites owned and managed by Kent Wildlife Trust and the Woodland Trust.

Organised events

The continued strong growth in organised events for a range of outdoor activities including cycling sportives on-road and trail (cross-country), running, duathlons, triathlons, sponsored walks, orienteering and geocaching has increased substantively. Events are led by a range of organisations including charitable bodies, sports clubs, and increasingly local events companies specialising in running and cycling events, such as Nice Work based in East Sussex which operate several events in and around Kent. Local running clubs are also active in this area, such as Istead and Ifield Harriers (North Downs Run) and Centurion Running (North Downs 50 and 100). In 2017 Pilgrims Hospice ran a walking challenge from Wye to Dover. In its second year of running in 2019 the event attracted 500 walkers with plans to develop this further. The North Downs Way alone sees over 10,000 people/ year take part in these events with new events appearing at around 4 new events each year. Inevitably this leads to an increase in users training for these events and training for other similar events in



other locations. Transport connections to large populations make the landscape and trail attractive assets for event organisers.

Access for Artistic and Cultural expression

The Kent Downs has long provided an important location for the creation and research of many creative projects. In recent years this activity has increased with artists and cultural practitioners focussed on outcomes that are more sustainable and connect to environmental concerns. There are several areas of the AONB where people can access and enjoy great art; there is an opportunity for the partnership to provide infrastructure and partnerships that can support this work. New opportunities arise from the National Association for AONBs Arts Strategy and the bid for a Medway City of Culture in 2025.

Field sports

The Kent Downs landscape lends itself to pheasant shooting and hunting with extensive areas of woodland and tree cover and arable and mixed farm use. It is estimated that game bird shooting generates at least £10 million per annum for the local economy and is one of the most economically important uses for Kent Downs woodlands. However, conflicts arise because of overstocking with pheasants; woodland management for game birds; the impact of the stocked bird populations on wild plant and animal communities and the landscape impact of game bird cover crops. A collaborative project with the Game Conservancy Trust has produced best practice guidance for game bird management in the Kent Downs.

Fishing is also popular although the Kent Downs offers limited scope for course and freshwater fishing, such as along the river and gravel pits of the Great Stour valley. Sea fishing is also popular off parts of the Heritage Coast, such as St Margaret's Bay and Samphire Hoe where national competitions are held.

Country motor sports

Country motor sports are growing in popularity and are of special relevance in the AONB as the Kent Downs (23% of Kent's land area) accommodates 53% of the byways. Activities include events on public roads such as car tours, treasure hunts and road rallies along with green-laneing and trail riding on byways. While responsible users promote good practice and respect for others, the use of byways and unmetalled roads by 4x4 vehicles and motorbikes, although legal, can lead to significant conflicts with other users because of disturbance, safety issues and damage to the Rights of Way surface. There remains illegal use of footpaths and bridleways by motorised vehicles, and the use of byways to access the wider landscape. These and other recreational activities can negatively affect the tranquillity of the AONB which is a much-valued component of natural beauty.

Road users

The rural road network of the Kent Downs is often of ancient origin and its pattern is an important part of the special character and qualities of the landscape. The Kent Growth and Infrastructure Framework identifies traffic growth and congestion as an important issue in Kent and the Kent Downs is not immune; the roads of the Kent Downs provide well used north south links through the county and are also used as an important way to access the landscape and the main UK Europe transport routes pass partly through or very close by the AONB. A series of major infrastructure and development proposals, such as the Lower Thames Crossing, London Resort and 'garden' towns outside the AONB have the potential of increasing traffic through the AONB. Greater reliance on the car is partly thought to be because people perceive roads to be dangerous to walk or cycle. The KCC road safety rural campaign states that rural roads account for 3/5 of road fatalities, which are focused on



roads to and from urban areas.

The historic and ancient routeways and paths are susceptible to damage by modern vehicular use, detracting from the enjoyment of the area by walkers and cyclists and damaging the fabric of the lane.

Access for people with restricted mobility

Greater recognition of the needs of socially excluded groups, and legislation including the Disability Discrimination Acts 1995 and 2005, and subsequently the Equalities Act are leading to enhanced efforts to meet the needs of all, including people with disabilities, on low incomes or without access to private transport.

Research from the Kent Countryside Access Improvement Plan has shown that 18% of people with a disability never visit the natural environment, compared with 8% of the nondisabled population. Research found that disabled people visited the countryside to enjoy views, the landscape and to relax and they perceived the countryside as inherently rewarding and beneficial to the same degree as the wider population, especially for the psychological benefits. In addition, accessing the natural environment gave people with disabilities a sense of continuity between their disabled and non-disabled selves, and a sense of achievement.

For people with mobility restrictions there are a growing number of promoted routes and sites and user groups are taking active and welcome steps to support wider access for all.

Health and well-being

There is compelling evidence for the health and well-being benefits of contact with nature and access to the countryside. With a rapidly increasing urban population in Kent and London along with the impacts of the Covid-19 pandemic, there is a special focus on the role of the Kent Downs landscape in providing these significant multiple benefits. The evidence base for the Rights of Way Improvement plan added to this saying 'Our research showed that the clear majority of PROW users experienced only positive feelings relating to vitality and happiness when using the network, showing how valuable the network is in improving people's quality of life through health and wellbeing benefits.' This evidence base is being recognised in the NHS and in the early years of the plan the NHS will be recruiting 'link workers' to connect prescribers with local agencies which can provide support for a wide range of people for instance with long-term conditions, need support with their mental health, are lonely or isolated or have complex social needs which affect their wellbeing.

Education and children

Over the next 20 years, today's children and young people will become tomorrow's decision makers. If we are to secure a future for this precious landscape, and our environment more generally, we should actively encourage understanding and education for young people. The close proximity of substantial urban areas to the Kent Downs AONB offers a special opportunity to promote exciting and engaging activities for schools and families. The disconnection between children and the natural environment has been described as 'Nature Deficit Disorder' and its consequences and the opportunities to address it have been documented in a National Trust report. One of the 'stand out' recommendations of the Government's Landscape Review was to offer all children a night under the stars.

There are many opportunities to reconnect children with nature (and dark night skies), link education activities to the national curriculum and to strengthen the understanding,



enjoyment and celebration of the AONB landscape.

Information and interpretation

At the heart of enjoyable countryside recreation is high quality accessible information that helps visitors plan their use of the Kent Downs and increases the understanding and satisfaction of their experience. Information is currently available in a variety of forms but tends not to be coordinated and may display unconscious bias. The Landscape Review as well as the Rights of Way Improvement Plan have identified the need for better information and clearer signing as a priority for the future management of National Landscapes to benefit visitors and local people alike.

No specific AONB visitor centres exist, although many of the existing centres do provide information about the Kent Downs.

12.2 Access, enjoyment and understanding - main issues, opportunities and threats

- a. There is a structural inequality in the access and enjoyment of the beauty of the Kent Downs, a variety of groups and individuals experience significant barriers to enjoying the landscape, research has shown many ways to help overcome these barriers.
- b. The very rapid growth trajectory for Kent will generate new opportunities for and pressures from access for enjoyment, health and well-being.
- c. There is a need to identify how the CRoW Act open access sites can bring wider benefits and links to education and information provision.
- d. Differences in requirements and uses between rightful PRoW users (horse riders, cyclists, motorbikes, 4x4s and walkers, those with dogs) can result in conflicts.
- e. Conflicts between rightful PRoW users and illegal users, fly-tipping, dumping and path obstruction.
- f. The increasing popularity of horse riding and off road cycling which is focused particularly on the AONB, putting pressure on the rights of way network farm land and wildlife sites. The need to enhance, extend, connect and improve fragmented Public Rights of Way network and secure higher rights on PRoW without harming the characteristics and qualities of the AONB.
- g. Estimated day visitor numbers are high and increasing and peaked during the Covid pandemic. Pressure on the special characteristics and qualities of the AONB as well as particular countryside routes, sites and areas can be very high but unevenly distributed, concern about 'over visiting' has been reported by farmers and land managers, managers of wildlife sites and managers of visitor attractions.
- h. Need to ensure that the PRoW network is accessible and welcoming, well signposted, way-marked, connected and maintained using materials and equipment appropriate in design and sustainably sourced.
- i. Improving the rural road network for its landscape quality, connectedness and safety in order to promote active travel and quiet countryside recreation is an important



opportunity.

- j. Need to increase and enhance people's understanding of and access opportunities to the AONB, its landscape and countryside practices and to provide coordinated support and information in a number of formats appropriate to their setting.
- k. Need to maximise coastal access opportunities through the newly defined England Coast Path National Trail and support the enhanced management of the coastal corridor.
- I. Need to promote exciting and engaging education and interpretation schemes for children and young people both in and out of the school context.
- m. The opportunity to promote the availability and use of safe non-car based countryside transport and recreation opportunities and seek integrated public transport initiatives.
- n. The opportunity to secure health and well-being benefits through diverse and inclusive social and green prescribing in the Kent Downs.

12.3 Access, enjoyment and understanding - aims

A landscape that provides:

- 1. Sustainable opportunities and facilities to enable everyone to safely and sustainably enjoy and understand the AONB countryside without detracting from it; where structural, perceptual and physical barriers to access are removed and minimised.
- 2. A legally defined, well maintained, connected and promoted Rights of Way and permissive path network that provides safe, welcoming, well designed connected and satisfying routes for walkers, cyclists and horse riders where conflicts between rightful uses are minimised.
- 3. New, safe and attractive routes and connections between public rights of way and a highway network which is increasingly available and safe for walkers, cyclists and horse riders.
- 4. Access where illegal or damaging recreational activities are actively controlled.
- 5. Special places, events, media and appropriate support available throughout the year for people of all ages and backgrounds to learn about their environment, enjoy and benefit from the AONB landscape, know they are there and celebrate its diversity and richness.
- 6. Innovative and stimulating opportunities for all people to be involved artistically and culturally and to exercise and improve their health and well-being, in tranquil and inspiring surroundings.

12.5 Access, enjoyment and understanding - principles

AEU1 Co-ordinated investment in making access more diverse and inclusive for recreation, access, education, and health and well-being across the Kent Downs AONB will be



pursued.

- AEU2 Investment to secure sustainable, high quality, low impact and easy access, multiuser routes, safer highways and high-quality public transport options from towns and growth areas to the Kent Downs AONB will be pursued.
- AEU3 Diversions and stopping up of PRoWs will be resisted unless it can be demonstrated that they will not have a detrimental impact on opportunities for access and quiet enjoyment of the Kent Downs AONB landscape and historic character.
- AEU4 The sustainable and enhanced management and promotion of Public Rights of Way, permissive paths and open access sites will be pursued.
- AEU5 Mechanisms will be supported to resolve conflicts between rightful users of Public Rights of Way. Where there are irreconcilable conflicts from legal but damaging activities, quiet recreation will be supported above other activities.
- AEU6 Robust mechanisms to resist and overcome illegal use and poor maintenance which harm the opportunity to explore and enjoy the Kent Downs AONB will be pursued where design is in accordance with the Landscape Design Handbook.
- AEU7 Improvements to the Rights of Way Network to overcome barriers provide and improve countryside access, health and well-being opportunities, including, connecting with NHS social prescribing, enhanced way-marking, signposting and maintenance, new routes and establishment of higher rights which conforms with Kent Downs AONB policies and design guidance, will be pursued. Support for investment in access from the new Environmental Land Management payments will be pursued.
- AEU8 High standards of landscape and recreational management including the management of 'over visiting', provision of accessible visitor facilities, new accessible access opportunities and increased opportunities for learning and health enhancement, artistic and cultural expression through a coordinated strategy and programme of training, community support, events, guided walks, cycle rides and gateway routes and sites will be pursued.
- AEU9 Initiatives for children, schools and youth groups which encourage interest in and learning about the AONB and reconnection with nature will be pursued.
- AEU10 Support will be given to the North Downs Way and England Coast Path National Trails as the main promoted routes in the Kent Downs, the establishment of a North Downs Way multiuser route will be supported.
- AEU11 A reduction in the need to travel by car will be supported through new and improved measures to provide integrated, attractive and affordable public transport and through promoting and supporting safe active travel to and withing the Kent Downs. New business, community and other initiatives in support of the vision, aims and policies of the Management Plan will seek to relate to existing public transport and active travel links.
- AEU12 Sustainable solutions to problems of rural traffic will be supported, particularly in rural settlements or where there is a conflict with landscape quality or walkers, cyclists and



horse riders.

- AEU13A strategic approach to the use of road signage, furniture, design and maintenance that conserves and enhances the local character and distinctiveness and encourages non-motorised access will be pursued through the adoption and implementation of the Kent Downs AONB Rural Streets and Lanes Design Handbook.
- AEU 14 Proposals which detract from the amenity and enjoyment of users of the Public Rights of Way network will be resisted.

Glossary

Access for All Provision of access opportunities for all people listed in the Equalities Act, 2010

Affordable Housing Social rented, affordable rented and intermediate housing, provided to eligible households whose needs are not met by the market. Eligibility is determined with regard to local incomes and local house prices. Affordable housing should include provisions to remain at an affordable price for future eligible households

Agri-environment A mechanism by which landowners and other individuals and bodies responsible for land management can be incentivised to manage their land in a manner sympathetic to the environment

Ancient Tree Ancient trees are those which have reached a great age in comparison with others of the same species. A birch tree could be considered as ancient at 150 years old, for example, but an oak tree would not be thought of as ancient until it's at least 400 years old.

Ancient Woodland Woodland that has been in existence continuously since 1600 or earlier, based on its indicator flora or mapping data

AONB – An Area of Outstanding Natural Beauty (AONB) is an area of internationally important landscape quality which has statutory protection in order to conserve and enhance the natural beauty of its landscape.

Anaerobic Digestion A collection of processes by which microorganisms break down biodegradable material in the absence of oxygen

Aquifer Underground layer of water-bearing permeable rock or unconsolidated materials (gravel, sand or silt) from which groundwater can be extracted

Balanced Communities A community with a range of people from different ages, social and economic backgrounds. Balanced communities are often a result of the provision of a good mix of housing types and tenures

Biodiversity – Degree of variation of life forms within a given species or ecosystem.

Biodiversity net gain An approach which, in the context of new development, aims to leave the natural environment in a measurably better state than beforehand. The Kent Downs AONB Management Plan refers to 'intended' biodiversity net gain because achieving a net gain is not yet proven.

Biodiversity 2020 – a biodiversity strategy for England.

Bridleway A Public Right of Way that may be used for horse riding, walking or cycling. Cyclists should give way to pedestrians and horses

Category V Protected Landscape/ Seascape A protected area classified by the International Union for the Conservation of Nature (IUCN) where the interaction of people and nature over time has produced an area of distinct character with significant ecological, biological, cultural and scenic value: and where safeguarding the integrity of this interaction is vital to protecting and sustaining the area and its associated nature conservation and other values.

Chalara fraxinea Ash dieback fungus now referred to as Hymenoscyphus fraxinea

Coastal Defence Policy To reduce the risk to people and the developed and natural environment from flooding and coastal erosion by encouraging the provision of technically, environmentally and economically sound and sustainable defence measures.

Common Agricultural Policy – the agricultural policy of the EU.

Community Infrastructure Levy A levy that local authorities can choose to charge on new developments in their area. The money can be used to support development by funding infrastructure that the council, local community and neighbourhoods want.

Community Led Plans A plan produced by the local community setting out their aspirations for the future of their town or village. A range of plans exist to deal with different aspects of community life.

Community Strategies A community strategy sets out a strategic vision for a particular area such as a District, Borough or County Council. The community strategy is a partnership document and guides the work and allocation of resources of any organisation working in that area. The strategy will promote a long-term vision for improving the economic, environmental and social wellbeing of an area

Conservation Area Designated for their special architectural and historic interest and identified to improve their management within the planning system.

Countryside and Rights of Way Act (2000) - the Act provides for public access on foot to certain types of land, amends the law relating to public rights of way, increases measures for the management and protection for Sites of Special Scientific Interest (SSSI) and strengthens wildlife enforcement legislation, and provides for better management of Areas of Outstanding Natural Beauty (AONB) including the preparation and review of management plans.

Cultural Heritage The evidence for how people used to live – both physical features such as archaeological sites and finds, buildings, fields and settlements, and intangibles such as folk traditions and work by creative people

Dark Night Skies Areas with little or no light pollution where you can see many stars on a clear night

Ecosystem Services The services provided by the natural environment that benefit people

Environmental Stewardship An agri-environment scheme that provides funding to farmers and other land managers to deliver effective environmental management on land

European Landscape Convention – the European Landscape Convention (ELC) is the first international convention to focus specifically on landscape. Created by the Council of Europe, the convention promotes landscape protection, management and planning, and European co-operation on landscape issues.

Farmland Birds 'Farmland birds' refers to all 19 farmland bird species used for the Defra Farmland Bird Index.

Fine Tree A fine or notable tree refers to a tree which is judged significant locally, this may be a tree with a Tree Preservation Order (TPO) or displaying the characteristics required for a TPO. It may be special in some other way, it could have cultural resonance, contribute to a fine view or be particularly large compared with the trees around it. Fine or notable trees are often but not always mature.

Geodiversity The variety of the rocks, minerals, fossils, soils and landscapes which gives us locally distinctive building materials, evidence of the Earth's story to investigate and many other resources

Green Infrastructure Green Infrastructure (GI) is a network of high quality green and blue spaces and other environmental features. It needs to be planned and delivered at all spatial scales from national to neighbourhood levels. The greatest benefits will be gained when it is designed and managed as a multifunctional resource capable of delivering a wide range of environmental and quality of life benefits (ecosystem services) for local communities.

Heritage at Risk Historic England register of important designated sites and buildings that are most at risk of being damaged or lost.

Heritage Crime Criminal damage to heritage, such as stealing lead from churches, unauthorised changes to listed buildings or digging for treasure on scheduled monuments.

Heritage Coast – stretches of undeveloped coast defined for their outstanding scenic value where resolution of conflicts is needed between recreation, conservation, access and agriculture.

Higher Level Stewardship Ten-year agreements aimed at delivering significant environmental benefits in priority areas

Hymenoscyphus fraxinea Ash Dieback fungus

Integrated Coastal Zone Management (ICZM) Coordination of the different policies and activities affecting the coastal zone, based on an ecosystems approach

Landscape – an area perceived by people whose character is the result of the action and interaction of natural and/or human factors.

Landscape capacity is the extent to which an area is able to accommodate change without significant effects on its character, or overall change of landscape character type.

Landscape Character Assessment Identifies the important assets and characteristics of the different landscape types and a framework for understanding the impacts of change upon this character

Landscape Character Type (LCT) – Distinct types of landscape which are generic in character in that they may occur in different parts of the country, but wherever they are they share broadly similar combinations of geology, topography, drainage patterns, vegetation and historical land use and settlement pattern.

Listed Buildings a building of notable architectural or historic interest listed by the Secretary of State for the Department for Culture, Media and Sport under the Planning Act 1990. These are in one of three categories and each marks and celebrates a building's special architectural and historic interest, and also brings it under additional considerations in the planning system

Local Enterprise Partnerships A partnership between local authorities and businesses set up to determine local economic investment priorities, in order to support and sustain economic growth and create jobs within their local area

Local Plan The plan for the future development of the local area, drawn up by the local planning authority in consultation with the community

Local Nature Partnership Established by the Natural Environment White Paper, Local Nature Partnerships (LNPs) are partnerships of a broad range of local organisations, businesses and people who aim to help bring about improvements in their local natural environment.

Marine Conservation Zone Protected areas being established to conserve nationally important marine wildlife, habitats, geology and geomorphology

Major Development What constitutes major development within an AONB will depend on its nature, scale and setting and whether it could have a significant adverse impact on the natural beauty of the designated area. This differs from the definition of major development as set out in the Town and Country Planning (Development Management Procedure) (England) Order 2015 and is particularly relevant for the consideration of proposals under national planning policy, as set out in the NPPF, where it is stated that permission for major development in AONBs should be refused other than in exceptional circumstances and where it can be demonstrated that the development is in the public interest.

Notable Tree. A fine or notable tree refers to a tree which is judged significant locally, this may be a tree with a Tree Preservation Order (TPO) or displaying the characteristics required for a TPO. It may be special in some other way, it could have cultural resonance, contribute to a fine view or be particularly large compared with the trees around it. Fine or notable trees are often but not always mature.

Neighbourhood Plan A plan that can set out where development will go and what development could look like in a particular area. The production of a Plan will be led by Parish or Town Councils but it needs the involvement of the local community and to be in conformity with the Local Plan

Open Access also known as access land. Part I of the Countryside and Rights of Way Act 2000 (CRoW) grants a general right of public access to 'access land' for the purposes of open-air recreation.

National Character Areas - National Character Areas (NCAs) divide England into 159 distinct natural areas. Each is defined by a unique combination of landscape, biodiversity, geo-diversity and cultural and economic activity. Their boundaries follow natural lines in the landscape rather than administrative boundaries, making them a good decision-making framework for the natural environment.

National Nature Reserve (NNR) – sites declared by Natural England as key places for wildlife and natural features in England. They were established to protect the most significant areas of habitat and of geological formations. NNRs are managed on behalf of the nation, many by Natural England themselves, but also by non-governmental organisations, including the members of The Wildlife Trusts partnership, the National Trust, and the Royal Society for the Protection of Birds.

Plantations on Ancient Woodland Sites Ancient Woodland that has been replanted with forestry plantations (often, but not always, conifers)

'Priority Species' in the context of this Plan refers to Biodiversity Action Plan (BAP) species and also species on the IUCN Red List

Public Rights of Way – public footpaths, bridleways and cycleways along which the public has the right to travel.

Publics – refers to a diversity of groups rather than suggesting a homogenous 'general public'.

Regionally Important Geological Site – locally important geological and geomorphological sites of value.

River Basin Management Plans The River Basin Management Plans describe the river basin district, and the pressures that the water environment faces. It shows what this means for the current state of the water environment in the river basin district, and what actions will be taken to address the pressures

Sandford Principle Where irreconcilable conflicts exist between conservation and public enjoyment, then conversation interest should take priority

Scarp (also escarpment) Steep slope in the Kent Downs the south facing Chalk scarp is a key character of the AONB landscape and an important target for designation

Seascape - in planning and land use terms this is the complex interrelationship between the landforms, coast and sea in a landscape setting.

Special Areas of Conservation (SAC) – areas of international nature conservation interest designated under the EU Habitats regulations which have been transferred to the UK legal framework following EU exit.

Sense of Place A characteristic or distinctiveness that places have that creates a feeling or perception by people. Can lead to human attachment and belonging

Shoreline Management Planning Large-scale assessment of the risks associated with coastal processes and helps reduce these risks to people and the developed, historic and natural environments. Coastal processes include tidal patterns, wave height, wave direction and the movement of beach and seabed materials

Sites of Special Scientific Interest – areas designated by Natural England as being of special interest and national importance by reason of their flora, fauna or geology.

Strategic Environmental Assessment – SEA is a process to ensure that significant environmental effects arising from policies, plans and programmes are identified, assessed and mitigated for.

Veteran Tree a veteran tree can be any age, but it is a tree which shows ancient tree characteristics

Water Framework Directive European Union legislation (2000/60/EC) – establishing a framework for European Community action in the field of water policy. This sets targets for member states to achieve good status of all water bodies

Our ref: 322844



Customer Services Hornbeam House Crewe Business Park Electra Way Crewe Cheshire CW1 6GJ

T 0300 060 3900

Kent Downs AONB Unit West Barn, Penstock Hall Farm Canterbury Road East Brabourne Ashford Kent TN25 2LL

Dear Nick Johannsen,

Consultation comments to Draft Kent Downs AONB Management Plan and supporting documents

Thank you for your consultation on the Draft Kent Downs AONB Management Plan and supporting documents, requiring Natural England's participation in the formal public consultation of the draft management plan and its supporting documents.

Natural England is a non-departmental public body established under the Natural Environment and Rural Communities Act 2006. Natural England's purpose, as outlined in the Act, is to ensure that the natural environment is conserved, enhanced and managed for the benefit of present and future generations, thereby contributing to sustainable development. The observations in this plan represent the formal views of Natural England in discharging its duties under S90.

Meeting the statutory requirements of Part IV CRoW Act 2000

Natural England considers that the plan meets the statutory requirement. That the constituent local authorities for the Kent Downs AONB and wider project area have, by acting jointly, produced a plan that formulates their policy for their AONB, and for the carrying out of their functions in relation to it.

Following the guidance for AONB Management Plans (CA23 and CA221)

In its current form, Natural England considers that the Plan has broadly followed the guidance contained in CA23 and CA221 and therefore represents a comprehensive strategy for the management of the AONB.

General comments

Natural England have previously sent comments in our letter dated 10th January 2020. It is extremely pleasing to see that these have clearly been carefully considered and that the majority have been accepted and incorporated.

In conclusion, Natural England recognises that the production of this final draft fully represents the success of the partnership and its work in the Kent Downs, and particularly the work of the staff unit. We congratulate and recognise the considerable work that has gone into this review.

We look forward to receiving copies of your published plan and to working with you and the AONB partnership during its implementation, review and monitoring stages.

Please do not hesitate to contact me if there are any points you wish to discuss further.

Yours sincerely

Amy Croombs Sustainable Development – Sussex and Kent

Page 2 of 2 243

Agenda Item 19

STRATEGIC PLANNING AND INFRASTRUCTURE COMMITTEE

13 April 2021

Local Plan Review Update

Final Decision-Maker	Strategic Planning and Infrastructure Committee
Lead Head of Service	<i>Philip Coyne (Interim Director of the Local Plan Review) and Rob Jarman (Head of Planning and Development)</i>
Lead Officer and Report Author	Mark Egerton (Strategic Planning Manager)
Classification	Public
Wards affected	All

Executive Summary

At the 10 March 2020 meeting of this committee, Members resolved that officers provide a short, written update at each meeting of this committee, concerning any slippage and/or progress on delivering the Local Plan Review on the timetable agreed. This report provides the requested update.

Purpose of Report

Noting

This report makes the following recommendations to this Committee:

1. That the report be noted

Timetable		
Meeting	Date	
Strategic Planning and Infrastructure Committee	13 April 2021	

Local Plan Review Update

1. INTRODUCTION AND BACKGROUND

- 1.1 At the 10th March 2020 meeting of the Strategic Planning and Infrastructure (SPI) Committee, Members resolved that officers should provide a short-written update at each meeting of the committee, concerning any slippage and/or progress on delivering the plan on the timescale agreed. This report provides the requested update.
- 1.2 As noted at the previous meeting of the Strategic Planning and Infrastructure Committee, approximately 3,200 responses were received to the Regulation 18b consultation and work is now being finalised in respect of the processing of these responses.
- 1.3 While the vast majority of representations were uploaded on the 3rd March, a small number of residual responses have since been uploaded as part of the finalisation of the processing. Accordingly, a note was placed on the Local Plan Review webpage that stated "Please note: there are still some outstanding processing and uploading to take place. These include uploading the remaining Local Plan Review and sustainability appraisal representations, as well as checking duplication and other anomalies. This will be completed as soon as possible."
- 1.4 At the 9th February 2021 meeting of this committee, Members also resolved to approve the framework for future duty to co-operate processes. This is now being implemented, as work with neighbouring authorities and other prescribed bodies continues.
- 1.5 Work on the Local Plan Review continues at pace and this includes work on supporting information and the wider evidence base, such as specialist studies and evidence papers.
- 1.6 The specialist studies include detailed transport and air quality modelling, as well as further work on the Leeds Langley Relief Road area of search involving Kent County Council.
- 1.7 Evidence updates are also taking place to the economic development needs study, strategic housing market assessment and strategic housing land availability assessment, for example.
- 1.8 The wider work includes analysis from the Regulation 18 Preferred Approaches consultation, which is to be reported as part of the evidence base and Regulation 19 proposals. New assessments are also being undertaken, including a heritage assessment and viability assessment.
- 1.9 Discussions have also been ongoing with site promoters, including the promoters of garden communities at Lidsing and Heathlands. The promoters are working up evidence to demonstrate that their schemes can address issues raised during the work around Regulation 18 preferred approaches and potentially be included in the Local Plan Review Regulation 19 document.

1.10 One of the subject matters for discussion with promoters has been land ownership. At this stage, officers are content that land ownership will not be a barrier to the Lidsing and Heathlands garden communities coming forward.

2. RISK

2.1 This report is presented for information only has no direct risk management implications. Risks associated with the LPR are dealt with through the usual operational framework and have been previously reported.

3. **REPORT APPENDICES**

• None